# ADJOURNED MEETING OF THE COUNTY BOARD OF COMMISSIONERS May 12, 2020 – BOARD AGENDA

### **Government Center Board Room**

The Governor of the State of Minnesota has issued Executive Order 20-01 Declaring a Peacetime Emergency and Coordinating Minnesota's Strategy to Protect Minnesotans from COVID-19. Based on these conditions, the Chair of the Aitkin County Board of Commissioners has determined that the requirements of Minnesota Statute 13D.021, Subd. (1) have been met and it is not practical or prudent for all members of the county board to meet in person. Therefore, on April 9th, 2020 the Aitkin County Board Chair signed a Determination related to COVID-19 part of which allows that the public, as well as some or all members of the County Board to join County board meetings remotely.

The public is invited to join the meeting remotely by phone call 1-408-418-9388, (access code):620 483 299; (meeting password): 7282

### 9:00 1) Bill Pratt, County Board Chair

- A) Call to Order
- B) Pledge of Allegiance
- C) Board of Commissioners Meeting Procedure
- D) Approval of Agenda
- E) Citizens' Public Comment Comments from visitors must be informational in nature and not exceed (5) minutes per person. The County Board generally will not engage in a discussion or debate in those five minutes but will take the information and find answers if that is appropriate. As part of the County Board protocol, it is unacceptable for any speaker to slander or engage in character assassination at a public Board meeting.

Anyone, whether attending in person or virtually, wishing to speak during the public comment period should notify the County Administrator's office at 218-927-7276 option 7 no later than 2:30 P.M. on the Monday before the meeting.

- Consent Agenda All items on the Consent Agenda are considered to be routine and have been made available to the County Board at least two days prior to the meeting; the items will be enacted by one motion. There will be no separate discussion of these items unless a Board member or citizen so requests, in which event the item will be removed from this Agenda and considered under separate motion.
  - A) Correspondence File April 28, 2020 to May 11, 2020
  - B) Approve April 28, 2020 County Board Minutes
  - C) Approve Electronic Funds Transfers
  - **D) Approve Commissioner Vouchers**
  - E) Approve Auditor's Vouchers Contegrity
  - F) Approve Manual Warrants/Voids/Corrections
  - G) Approve Manual Warrants/Voids/Corrections Payroll Flex
  - H) Approve Manual Warrants/Voids/Corrections Tax Refund
  - I) Approve Manual Warrants/Voids/Corrections Elan
  - J) Approve Manual/Warrants/Voids/Corrections Medical FSA
  - K) Adopt Resolution: Search & Rescue Donation City of Hill City
- 9:02 3) Rich Courtemanche Land Commissioner
  - A) Land Dept. Timber Extension Policies

9:12	4)	John Welle – County Engineer
		A) Equipment Purchase – Mechanic Service Vehicle
		B) Award Contract No. 20204
9:32	5)	Ross Wagner – Economic Development & Forest Industry Coordinator
	·	A) Engineering Services – Mille Lacs East ATV Trail
9:52	6)	Jessica Seibert – County Administrator
		A) Administrator Updates
		B) Approve Change Order
		C) 2021 Budget Discussion
		D) County Engineer Reappointment

- 10:22 7) Committee Updates
- 10:52 Adjourn

### 2B

### **AITKIN COUNTY BOARD**

**April 28, 2020** 

The Aitkin County Board of Commissioners met this 28th day of April, 2020 at 9:03 a.m. at the Aitkin County Government Center with the following members present: Commissioner J. Mark Wedel, Laurie Westerlund, Donald Niemi, County Administrator Jessica Seibert, and Administrative Assistant Angie Sahr. Attending via Webex: Board Chair William Pratt and Commissioner Anne Marcotte.

**CALL TO ORDER** 

Motion made by Commissioner Westerlund, seconded by Commissioner Niemi and carried, all members present voting yes to approve the April 28, 2020 agenda.

APPROVED AGENDA

**HEALTH &** 

SERVICES BOARD

HUMAN

## ĕ

## AITKIN COUNTY HEALTH & HUMAN SERVICES BOARD MEETING MINUTES April 28, 2020

#### Attendance

The Aitkin County Board of Commissioners met this 28th day of April, 2020, at 9:05 a.m. as the Aitkin County Health & Human Services Board, with the following members present: Commissioners J. Mark Wedel, Don Niemi, and Laurie Westerlund. Commissioners Bill Pratt and Anne Marcotte attended remotely via video and phone. Others present included: H&HS Director Cynthia Bennett, County Administrator Jessica Seibert, Assistant to the County Administrator Angie Sahr, H&HS Accounting Supervisor Carli Goble, Public Health Supervisor Erin Melz, who attended via video conference, and Jennifer Eisenbart, Aitkin Independent Age, who attended via phone.

### Agenda

Motion by Commissioner Marcotte, seconded by Commissioner Wedel and carried, all members present voting yes to approve the April 28, 2020 Health & Human Services Board agenda.

#### **Minutes**

Motion by Commissioner Marcotte, seconded by Commissioner Westerlund and carried, all members present voting yes to approve the March 24, 2020 Health and Human Services Board minutes.

#### Bills

Motion by Commissioner Wedel, seconded by Commissioner Niemi and carried, all members present voting yes to approve the bills.

Health & Human Services Director Report, Cynthia Bennett, ACH&HS Director

#### **Directors Update**

Cynthia began by stating the response within HHS to COVID-19 has been very intense.

She sited some things that have happened since the response began-

- There have been 50 waivers approved by DHS to adjust program regulations to better serve the consumers.

- There have been expansions to the use of telephones, telehealth, distance contacts to comply with social distancing and our communities have adapted well to church on the radio, not shaking hands, and following directional arrows in grocery stores.
- We have used out-of-the-box thinking to find adaptations to make things work.
- COVID-19 has still not reached its peak.
- We continue to make adjustments and adapt to be able to provide the services our community's needs.

The legislative docket, which is scheduled to conclude on May 18<sup>th</sup>, includes the continued request for counties to provide support in a variety of areas, such as –

- PPE for essential employees.
- Availability and support for telepresence and expanding on that.
- Homeless services.
- Flexible funds for covering response efforts.
- Mental health support.
- Emergency assistance for families.
- Parent support.
- Childcare assistance.
- Housing modifications
- Policy modifications to support the Federal Families First Prevention Act.
- SUDS reform.
- Looking at billing issues with DHS and how we are going to correct the errors that DHS made.

Commissioner Niemi inquired about the COVID-19 peak and the models being utilized for predictions.

Cynthia responded that both MDH and the Governor's models suggest a June or July peak to the disease.

Erin Melz added that the expansion of testing could change the projections.

Cynthia ended by applauding the HHS staff for going above and beyond to continue to provide services for our communities, the Departments within the county for their support and work during this event and lastly noted how amazing it is to see all of the support for each other within our communities.

COVID-19 Update, Erin Melz, Public Health Supervisor

Erin continued by first echoing her appreciation for all of the Aitkin County employees who have gone above and beyond for the county and their communities.

She went on by giving a brief situational update on COVID-19.

There are 3,816 positive cases of COVID-19 in the state and that she expects that number to rise due to the expanded testing.

There have been 286 deaths due to COVID-19, of which, most have been in long term care facilities.

### **AITKIN COUNTY BOARD**

9 Counties have yet to report their first case of COVID-19

She updated the Board that the DOC is now meeting only twice a week as opposed to meeting three times a week previously due to them having done a lot of preparations and gotten a lot of things in place the previous weeks.

She went on to state that they have begun the discussion and planning process in the event it is decided to reopen the county offices to the public.

The Commissioners added their thank you to all of the employees of the county for their response to COVID-19.

Commissioner Pratt asked Erin about how the determination is made where someone lives regarding someone who tests positive for COVID-19.

Erin responded that it is determined by the person's county of residence, not necessarily where the person was tested or where they were currently located, at the time the test was given.

Financial Reports, Carli Goble, H&HS Accounting Supervisor

Carli presented the board with her financial reports slideshow, of which a copy was provided to the Board members prior to today's meeting.

Commissioner Marcotte asked about the out-of-home placements costs and if we know why the drop in these costs has been dropping so significantly since 2010.

Cynthia said that she would follow up on this and get the information for the Board members sent out this week. Commissioner Marcotte asked if under the Adult Regional Treatment Center Costs showing the yearly totals, if the number of clients, total, that were paid for during the years could be added.

Carli responded that she would add that for next time.

Commissioner Pratt asked if Carli could give an example of what kind of flexibility programs are offering.

Carli gave an example that with the SHIP grant the monies can now pay for activities not previously allowed. Hannah Colby can make informational signs encouraging social distancing whereas previously that would not have been covered with those grant dollars.

#### Committee Reports

#### **Joint Powers Board Update**

Commissioner Westerlund reported that they had their Community Health Board meeting and talked primarily about COVID-19, spending, and that they were awarded \$144,626 from a grant.

### **H&HS Advisory Board**

Commissioner Wedel remarked that they did not meet but that they have been working on reviewing their by-laws to bring it up to date with the current make-up of the group.

### **AEOA Update**

Commissioner Westerlund stated AEOA met via video conference and inducted a new board member, had financial training, went over tax statements, and the new executive director talked about what they were doing during the COVID-19 outbreak.

#### **CARE Board**

Commissioner Westerlund stated the CARE Board met and had a short meeting. They talked about applying for some of the SBA protection grants and loans and had not heard anything back on them yet.

The meeting was adjourned at 9:45 a.m.

Next Meeting – May 26, 2020

\*\*\*\*\*\*\*\*\*\*\*\*\*\*\*

Break: 9:45 a.m. to 9:55 a.m.

Christine Pierce, Owner of Bann's Bar and Grille in McGregor voiced her concerns in regards to Commercial Properties Tax Payments during the COVID-19 pandemic.

Motion by Commissioner Marcotte, seconded by Commissioner Westerlund and carried, Commissioners Marcotte, Westerlund, Niemi voting yes and Commissioners Wedel and Pratt voting no to amend the Consent Agenda. Item 2L was removed and placed under 5C for more discussion.

Motion by Commissioner Wedel, seconded by Commissioner Westerlund and carried, all members present voting yes to approve the amended Consent Agenda as follows. A) Correspondence File April 15, 2020 to April 27, 2020; B) Approve April 14, 2020 Board Minutes; C) Approve Electronic Funds Transfers: \$692,277.83; D) Approve Auditor Vouchers – Diesel Tax: Road & Bridge \$374.49; E) Approve Auditor Vouchers – Sales Tax: General Fund: \$365.25, Road & Bridge: \$15.57, Long Lake Conservation Center: \$102.79, Parks: \$53.39 for a total of \$537.00; F) Approved Commissioner Vouchers: General Fund \$143,510.56, Road & Bridge \$24,601.72, Health & Human Services \$7,598.06, State \$5,990.00, Trust \$36,248.70, Forest Development \$5,646.45, Capital Project \$626.90, Long Lake Conservation Center \$4,267.77, Parks \$2,350.14 for a total of \$230,840.30; G) Approve Manual Warrants/Voids/Corrections – Elan: General Fund \$6,564.25, Road & Bridge \$35.98, Health & Human Services \$1,700.17, Forest Development \$9.95, Long Lake Conservation Center \$278.94 for a total of \$8589.29; H) Approve Risk Assessment and Internal Control Policies; I) Approve Township Approval of 3.2% License Application; J) Approve 3.2% Malt Liquor Licenses; K) Approve On Sale Combination Wine Strong Beer

**BREAK** 

CITIZEN'S PUBLIC COMMENT

CONSENT AGENDA

### **AITKIN COUNTY BOARD**

**April 28, 2020** 

License; M) Approve Timber Permits Extensions; N) Adopt Resolution: Search & Rescue Donation – City of Tamarack; O) Adopt Resolution: Search & Rescue Donation – Williams Township; P) Adopt Resolution: Search & Rescue Donation – Seavey Township.

Under the consent agenda, motion by Commissioner Wedel, seconded by Commissioner Westerlund and carried, all members present voted to approve – Risk Assessment and Internal Control Policies;

Risk Assessment and Internal Control Policies

Under the consent agenda, motion by Commissioner Wedel, seconded by Commissioner Westerlund and carried, all members present voted to approve – Township Approval of 3.2% License Application;

Township
Approval of 3.2%
License
Application

Under the consent agenda, motion by Commissioner Wedel, seconded by Commissioner Westerlund and carried, all members present voted to approve — 3.2% Malt Liquor Licenses;

3.2% Malt Liquor Licenses

Under the consent agenda, motion by Commissioner Wedel, seconded by Commissioner Westerlund and carried, all members present voted to approve – On Sale Combination Wine Strong Beer License;

On Sale Combination Wine Strong Beer License

Under the consent agenda, motion by Commissioner Wedel, seconded by Commissioner Westerlund and carried, all members present voted to approve – Timber Permits Extensions;

Timber Permits Extensions

Under the consent agenda, motion for a resolution by Commissioner Wedel, seconded by Commissioner Westerlund and carried, all members present voted yes to adopt resolution – Search & Rescue Donation – City of Tamarack;

Resolution #20200428-049 Search & Rescue Donation – City of Tamarack

**WHEREAS**, Aitkin County is generally authorized to accept donations of real and personal property with a 2/3 majority vote pursuant to Minnesota Statutes Section 465.03 for the benefit of its citizens.

**WHEREAS**, the following persons and entities have offered to contribute the cash amounts set forth below to the county:

City of Tamarack

\$100.00

WHEREAS, the terms or conditions of the donations, if any, are as follows:

City of Tamarack

Aitkin County Search & Rescue

**WHEREAS,** all such donations have been contributed to the county for the benefit of its citizens, as allowed by law.

**NOW THEREFORE BE IT RESOLVED,** the Aitkin County Board of Commissioners finds that it is appropriate to accept the donations offered.

### **AITKIN COUNTY BOARD**

**April 28, 2020** 

Under the consent agenda, motion for a resolution by Commissioner Wedel, seconded by Commissioner Westerlund and carried, all members present voted yes to adopt resolution – Search & Rescue Donation – Williams Township;

**WHEREAS**, Aitkin County is generally authorized to accept donations of real and personal property with a 2/3 majority vote pursuant to Minnesota Statutes Section 465.03 for the benefit of its citizens.

**WHEREAS**, the following persons and entities have offered to contribute the cash amounts set forth below to the county:

Williams Township

\$200.00

WHEREAS, the terms or conditions of the donations, if any, are as follows:

Williams Township

Aitkin County Search & Rescue

**WHEREAS,** all such donations have been contributed to the county for the benefit of its citizens, as allowed by law.

**NOW THEREFORE BE IT RESOLVED**, the Aitkin County Board of Commissioners finds that it is appropriate to accept the donations offered.

Under the consent agenda, motion for a resolution by Commissioner Wedel, seconded by Commissioner Westerlund and carried, all members present voted yes to adopt resolution – Search & Rescue Donation – Seavey Township;

**WHEREAS,** Aitkin County is generally authorized to accept donations of real and personal property with a 2/3 majority vote pursuant to Minnesota Statutes Section 465.03 for the benefit of its citizens.

**WHEREAS**, the following persons and entities have offered to contribute the cash amounts set forth below to the county:

Seavey Township

\$300.00

WHEREAS, the terms or conditions of the donations, if any, are as follows:

Seavey Township

Aitkin County Search & Rescue

**WHEREAS,** all such donations have been contributed to the county for the benefit of its citizens, as allowed by law.

**NOW THEREFORE BE IT RESOLVED,** the Aitkin County Board of Commissioners finds that it is appropriate to accept the donations offered.

Resolution #20200428-050 Search & Rescue Donation – Williams Township

Resolution #20200428-051 Search & Rescue Donation – Seavey Township At 10:00 a.m. Rich Courtemanche, Land Commissioner held a Public Hearing for Classification of Tax-Forfeited Land. No Public comment was given;

Public Hearing for Classification of Tax-Forfeited Land

Motion by Commissioner Marcotte, seconded by Commissioner Niemi and carried, all members voted to adopt resolution – Public Hearing for Land Classification;

Resolution #20200428-052 Public Hearing for Land Classification

WHEREAS, a public meeting was held on April 28, 2020 at 10:00 am at the regular county board meeting and that prior to meeting for the purpose of classifying or reclassifying tax-forfeited lands, the county board gave notice of its intent to meet for that purpose in postings, on the web site, and in the local newspaper, in addition to sending letters to any township, city, and school district in which the properties were located, and

**WHEREAS,** at the meeting, no objections were raised on any of the attached parcels.

THEREFORE, BE IT RESOLVED, that the Aitkin County tax forfeited parcels be classified as per below.

Rich Courtemanche, Land Commissioner discussed Tax Forfeited Land – Property Trade;

Mike Dangers, County Assessor reviewed the 2020 Assessment Summary with the Board;

Motion by Commissioner Westerlund, seconded by Commissioner Marcotte and carried, all members present voting yes to schedule a public hearing to grant and "Off Sale" Liquor License to Westerlund Inc., d/b/a Westerlund Cenex, on May 26, 2020 at 10:30 a.m. at the Aitkin County Government Center. Commissioner Laurie Westerlund abstained;

Motion by Commissioner Wedel, seconded by Commissioner Niemi and carried, all members voted to adopt resolution – Property Tax Penalty Abatement;

WHEREAS, Minnesota Governor Tim Walz has issued a series of Emergency Executive orders which include, among many others, a "Stay at Home" order which temporarily requires non-critical workers to stay safe at home, and several orders that require the temporary closure of certain non-critical businesses, all of which are aggressive, but necessary, community mitigation strategies to slow the transmission of COVID-19, reduce illness and deaths, and limit the economic impacts of the outbreak; and

**WHEREAS**, these necessary measures put in place to mitigate the COVID-19 health emergency have resulted in a significant loss of income to many individuals, businesses, and property owners in the County and across the state and nation; and,

**WHEREAS**, all levels of government are looking for ways to reduce the impact of the COVID-19 health emergency on the economy in general and on individuals, businesses,

Tax Forfeited Land – Property Trade

2020 Assessment Summary

Schedule Public Hearing - 2020 Off Sale Liquor License – Westerlund Cenex

Resolution #20200428-053 Property Tax Penalty Abatement

### **AITKIN COUNTY BOARD**

and property owners; and

**WHEREAS**, at the county government level, temporary abatement of the penalty for late property tax payments by extending the date when penalty begins to accrue to July 1, 2020 for the May 15<sup>th</sup> due date would be helpful to property owners. The first one-half of property taxes in Minnesota are due on May 15, 2020. Paying property taxes by this date may be difficult for many property owners that have been affected by COVID-19;

**WHEREAS**, not all individual and business property owners are experiencing financial hardship in the County due to COVID-19, and those who can, should pay their property taxes in a timely manner. Escrowed property, railroad and Utility taxpayers are exempt from this abatement; and

**WHEREAS**, pursuant to Minn. Stat. Section 279.01, Subd. 2 (a), the county board may, with the concurrence of the county treasurer, delegate to the county treasurer the power to abate the penalty provided for late payment of taxes in the current year if any county board so elects, the county treasurer may abate the penalty on finding that the imposition of the penalty would be "unjust and unreasonable".

**WHEREAS**, the County Board finds that the imposition of penalties for late payments of property taxes owed by property owners due by May 15, 2020 would be "unjust and unreasonable" due to the significant economic hardships experienced by these property owners during the COVID-19 public health emergency; and,

WHEREAS, The County Treasurer within Aitkin County has concurred with the proposal to temporarily abate the penalty for late property tax payments on all properties other than those mentioned as exempt within the County due to the public health emergency that would otherwise be owed by May 15, 2020, until July 1 2020. Property owners who are financially able to make their first half property tax payments by the May 15, 2020 deadline are strongly encouraged to do so to help insure the County and other local governments will have access to the financial resources they need to serve the public during this public health emergency.

### NOW, THEREFORE, BE IT RESOLVED,

- The County Board temporarily abates any penalties for late payments made for first half property tax payments due by May 15, 2020 but paid by June 30, 2020. The date that penalty will begin to accrue on first half property taxes is July 1, 2020, except for property owners with escrowed property, railroad and utility property.
- 2) The County Treasurer, pursuant to Minn. Stat. Section 279.01, Subd. 2 (a) shall abate until July 1, 2020, the penalties provided for late payment of taxes due May 15, 2020. Property owners will not be required to submit an application of any kind to the County in order to take advantage of this postponement of penalties. Property owners that have already made first half tax payments prior to the May 15, 2020 deadline will not qualify for a refund in order to allow the taxes owed to be paid later on.
- 3) Property taxes paid by escrow, taxed as railroad or utility are not included in this resolution.

### **AITKIN COUNTY BOARD**

April 28, 2020

Motion by Commissioner Marcotte, seconded by Commissioner Niemi and carried, all Fair Ground members voted to approve Fair Ground Building Repairs; **Building Repairs** Motion by Commissioner Westerlund, seconded by Commissioner Wedel and carried, all Equipment Purchase - Motor members voted to approve Equipment Purchase - Motor Grader; Grader John Welle, County Commissioner discussed the US Hwy 169 - CR 54 - CR 56 **US Hwy 169 - CR** Intersection. The board was in support with moving forward on this project; 54 - CR 56 Intersection Board Chair recognized Public Service Employees for Public Service Recognition Week **Public Service** May 3<sup>rd</sup> – May 9<sup>th</sup>; **Recognition Week** Jessica Seibert, County Administrator County Administrative Updates Administrator 1st Quarter 2020 Budget Review **Updates** • Curbside Service of Library Materials in Aitkin County Interim Policy: Motion by Commissioner Westerlund, seconded by Commissioner Marcotte and carried, all COVID-19 members voted to approve Interim Policy: COVID-19 Program for Employees; **Program for Employees Board Discussion** The Board discussed: Facilities Committee, Budget Committee, Toward Zero Deaths, Aquatic Invasive Species (AIS), Historical Society, Aitkin Airport Commission, East Central Regional Library Board, HRA, AMC, Mississippi Headwaters Board, Personnel Committee, Economic Development, Snake River Watershed; **ADJOURN** Motion by Commissioner Wedel seconded by Commissioner Westerlund and carried, all members voting yes to adjourn the meeting at 12:22 p.m. until Tuesday, May 12th, 2020 at the Aitkin County Government Center. William Pratt, Board Chair Jessica Seibert Aitkin County Board of Commissioners **County Administrator** 



## **Board of County Commissioners Agenda Request**



**Requested Meeting Date:** 5/12/2020

Title of Item: Electronic funds transfers

REGULAR AGENDA	Action Requested:	Direction Requested
CONSENT AGENDA	Approve/Deny Motion	Discussion Item
INFORMATION ONLY	Adopt Resolution (attach dr	aft) Hold Public Hearing* e copy of hearing notice that was published
Submitted by: Lori Grams		Department: County Treasurer
Presenter (Name and Title):	`	Estimated Time Needed:
Summary of Issue: Electronic funds transfers thru 05/04/2	020	
Liectionic lunus transfers thru 05/04/2	020	
	e	
Alternatives, Options, Effects or	Others/Comments:	
Decembered Asticular		
Recommended Action/Motion:		
β		9
Financial Impact: Is there a cost associated with this		□ No
What is the total cost, with tax and Is this budgeted? Yes	No Please Expl	ain:


### ELECTRONIC FUNDS TRANSFER Thru May 4, 2020 Board Meeting May 12, 2020

Date	Amount	Reason
4/20/20	\$2,700.00	Manual Abstract
4/22/20	\$1,354.16	Manual Abstract
4/24/20	\$564,882.08	Payroll Abstract
4/24/20	\$2,303.57	Auditor Warrants
4/28/20	\$3,075.25	<b>Commissioner Warrants</b>
4/29/20	\$622.27	Manual Abstract
5/1/20	\$95,747.66	<b>Commissioner Warrants</b>
5/1/20	\$2,176.50	Auditor Warrants

LAH1 4/28/20

11:52AM

### **Aitkin County**



Audit List for Board COMMISSIONER'S VOUCHERS ENTRIES

1

Page 1

Print List in Order By: 2

1 - Fund (Page Break by Fund)

Page Break By:

1 - Page Break by Fund 2 - Page Break by Dept

2 - Department (Totals by Dept) 3 - Vendor Number

4 - Vendor Name

Explode Dist. Formulas N

Paid on Behalf Of Name

N

Type of Audit List:

on Audit List?:

D - Detailed Audit List

S - Condensed Audit List

Save Report Options?: N

D

### **Aitkin County**

INTEGRATED FINANCIAL SYSTEMS

4/28/20 11:52AM 1 General Fund

LAH1

### Audit List for Board COMMISSIONER'S VOUCHERS ENTRIES

1	<u>No.</u> Dept	r <u>Name</u> <u>Account/Formula</u> Verizon Wireless	Rpt Accr	Amount	Warrant Description Service De		Invoice # Paid On Bhf #	Account/Formula Descripti On Behalf of Name	1099
		01- 001- 000- 0000- 6250 01- 001- 000- 0000- 6250 Verizon Wireless		31.61 35.01 66.62	Wedel Cell Phone Marcotte Monthly mifi	2 Transaction	286287802 786663881	Telephone Telephone	N N
1	DEPT 7	Fotal:		66.62	Commissioners		1 Vendors	2 Transactions	
12	DEPT 11634	Gammello & Pearson PLLC 01- 012- 000- 0000- 6232 01- 012- 000- 0000- 6232 01- 012- 000- 0000- 6232 01- 012- 000- 0000- 6232		690.00 128.80 165.00 255.00	Ourt Administration  O1- pr- 20- 214 fees  O1- pr- 20- 214 expense  O1- JV- 20- 182  O1- jv- 20- 181 fees		690 690 73080 73081	Attorney Services Attorney Services Attorney Services Attorney Services	Y N Y Y
	11634	01- 012- 000- 0000- 6232 Gammello & Pearson PLLC		36.80 1,275.60	01- jv- 20- 181 expense	5 Transaction	73081 ns	Attorney Services	N
	1976	Haberkorn Law Offices,Ltd 01- 012- 000- 0000- 6232 01- 012- 000- 0000- 6232 Haberkorn Law Offices,Ltd		1,995.00 1,042.50 3,037.50	February billing March billing	2 Transaction		Attorney Services Attorney Services	Y Y
12	DEPT 7	Fotal:		4,313.10	Court Administration		2 Vendors	7 Transactions	
40		Canon Financial Services, Inc 01- 040- 021- 0000- 6231 01- 040- 021- 0000- 6231 Canon Financial Services, Inc		20.36 86.28 106.64	Auditor  License Center fax 042  License Center Contract 0-	41 2 Transaction	21305065 21318443 as	Services, Labor, Contracts Services, Labor, Contracts	N N
		New Horizons Minnesota 01- 040- 000- 0000- 6208 New Horizons Minnesota		159.20 159.20	Microsoft teams training	1 Transaction	AUD052920 as	Training/Education	N
40	DEPT T	Cotal:		265.84	Auditor		2 Vendors	3 Transactions	
42	DEPT 9878	Hughes/Julie			Treasurer				

4/28/20 11:52AM L General Fund

### **Aitkin County**



### Audit List for Board COMMISSIONER'S VOUCHERS ENTRIES

Page	3
------	---

	<u>No.</u>	Name Account/Formula 01- 042- 000- 0000- 6405 Hughes/Julie	Rpt Accr	Amount 21.38 21.38	Warrant Description Service I 4 recycle & waste bins		Invoice # Paid On Bhf #	Account/Formula Descripti On Behalf of Name Office & Computer Supplies	1099 N
		US Bank 01- 042- 000- 0000- 6231 US Bank		117.53 117.53	Ricoh contract	1 Transaction	411247752 ns	Services, Labor, Contracts	N
42	DEPT 7	Γotal:		138.91	Treasurer		2 Vendors	2 Transactions	
43		Holiday Credit Office 01- 043- 000- 0000- 6511 Holiday Credit Office		359.81 359.81	Assessor March fuel	1 Transaction	1400000147443 ns	Gas And Oil	N
		The Office Shop Inc 01- 043- 000- 0000- 6405 01- 043- 000- 0000- 6405 The Office Shop Inc		8.48 12.05 20.53	Mechanical pencils Mechanical pencils	2 Transaction	1077842- 0 1077842- 1 ns	Office, Film & Computer Supplies Office, Film & Computer Supplies	N N
		Verizon Wireless 01- 043- 000- 0000- 6250 Verizon Wireless		35.01 35.01	Wireless	1 Transaction	680690882 ns	Telephone	N
43	DEPT 7	Cotal:		415.35	Assessor		3 Vendors	4 Transactions	
44		Canon Financial Services, Inc 01- 044- 000- 0000- 6231 Canon Financial Services, Inc		248.78 248.78	Central Services Copier contract 048	1 Transaction	21342259 ns	Services, Labor, Contracts	N
		Centurylink Communications 01- 044- 000- 0000- 6250 Centurylink Communications		0.29 0.29	Local phone	1 Transaction	320295974 ns	Telephone	N
		Independent School Dist 4- M 01- 044- 920- 0000- 6800 Independent School Dist 4- M		90.00 90.00	paper mask bags	1 Transaction	2019-15 ns	COVID Related Expenditures	N

4/28/20 11:52AM 1 General Fund

### **Aitkin County**



### Audit List for Board COMMISSIONER'S VOUCHERS ENTRIES

	<u>No.</u>	Name Rpt Account/Formula Accr Office Of MN. IT Services	Amount	Warrant Description Service D		Invoice # Paid On Bhf #	Account/Formula Descripti On Behalf of Name	<u>1099</u>
		01- 044- 000- 0000- 6231 Office Of MN. IT Services	1,300.00 1,300.00	March 2020	1 Transaction	DV20030396 ns	Services, Labor, Contracts	N
		Pemberton, Sorlie, Rufer & Kershner PLLI 01- 044- 920- 0000- 6800 Pemberton, Sorlie, Rufer & Kershner PLLI	122.00 122.00	Atty Services COVID rela	ted 1 Transaction	18	COVID Related Expenditures	Y
		Performance Office Papers 01- 044- 000- 0000- 6405 Performance Office Papers	1,100.00 1,100.00	40 cases copy paper	1 Transaction	408926- 00 ns	Office & Computer Supplies	N
		Quadient Finance USA, Inc 01- 044- 048- 0000- 6205 Quadient Finance USA, Inc	3,500.00 3,500.00	Postage	1 Transaction	79000440801866 as	Postage	N
44	DEPT Total:		6,361.07	Central Services		7 Vendors	7 Transactions	
45	DEPT 13934	The Tire Barn		Motor Pool				
		01- 045- 000- 0000- 6302	57.99	Vehicle #7 Oil Change 04/20/2020		52383	Car Maintenance	N
		01- 045- 000- 0000- 6302	55.89	Vehicle #21 Oil Change 04/20/2020		52385	Car Maintenance	N
		01- 045- 000- 0000- 6302	57.99	Vehicle #53 Oil Change 04/20/2020		52390	Car Maintenance	N
	13934	The Tire Barn	171.87		3 Transaction	ns		
45	DEPT T	otal:	171.87	Motor Pool		1 Vendors	3 Transactions	
53	DEPT 12048	McDowell Agency, Inc./The		Human Resources				
		01- 053- 000- 0000- 6234 McDowell Agency, Inc./The	60.00 60.00	Background screenings	1 Transaction	122405 as	Background Check Fees	N
		Pemberton, Sorlie, Rufer & Kershner PLLI 01- 053- 000- 0000- 6232	467.00	County law			Attorney Services	Y

4/28/20 11:52AM 1 General Fund

### **Aitkin County**



### Audit List for Board COMMISSIONER'S VOUCHERS ENTRIES

	<u>No.</u>	r <u>Name</u> <u>Rpt</u> <u>Account/Formula</u> <u>Accr</u> Pemberton, Sorlie, Rufer & Kershner PLLI	Amount 467.00	Warrant Description Service D		Invoice # Paid On Bhf #	Account/Formula Descripti On Behalf of Name	<u>1099</u>
53	DEPT '	Total:	527.00	Human Resources		2 Vendors	2 Transactions	
90	DEPT 783 <b>783</b>	Canon Financial Services, Inc 01- 090- 000- 0000- 6405 Canon Financial Services, Inc	326.99 326.99	Attorney Contract 050	1 Transaction	21342261 s	Office & Computer Supplies	N
		Centurylink Communications Inc 01- 090- 000- 0000- 6250 Centurylink Communications Inc	1.67 1.67	Local phone	1 Transaction	320295974 s	Telephone	N
		Sherburne County Sheriff's Office 01- 090- 000- 0000- 6234 Sherburne County Sheriff's Office	45.50 45.50	Subpoena 01- cr- 18- 207	1 Transaction	200562 s	Co Sheriff Services	N
		Shred- It 01- 090- 000- 0000- 6231 Shred- It	194.92 194.92	On site regular service	1 Transaction	9129496425 s	Services, Labor, Contracts	N
90	DEPT 7	Total:	569.08	Attorney		4 Vendors	4 Transactions	
110		DeFoe/Crystal 01- 110- 000- 0000- 6208 DeFoe/Crystal	30.00 30.00	Courthouse Maintenance Boiler's License renewal	1 Transaction	s	Training/Education	N
		Garrison Disposal Company, Inc 01-110-000-0000-6255 Garrison Disposal Company, Inc	797.16 797.16	Garbage service	1 Transaction	128675 s	Garbage	N
		Minnesota Energy Resources Corporation 01- 110- 000- 0000- 6254 01- 110- 000- 0000- 6254 01- 110- 000- 0000- 6254 Minnesota Energy Resources Corporation	1,572.94 273.11 110.53 1,956.58	Jail Jail STS	3 Transaction	505221458 505399584 506726121 s	Utilities & Heating Utilities & Heating Utilities & Heating	N N N

4/28/20 11:52AM 1 General Fund

### **Aitkin County**



### Audit List for Board COMMISSIONER'S VOUCHERS ENTRIES

	No. Account/Formula Accr	<u>Amount</u>	Warrant Description Service D	ates	Invoice # Paid On Bhf #	Account/Formula Descripti On Behalf of Name	
	01- 110- 000- 0000- 6255	30.10	Steri- Safe 05/01/2020	05/31/2020	4009290512	Garbage	6
	10698 Stericycle,Inc	30.10	03/01/2020	1 Transactions	3		
110	DEPT Total:	2,813.84	Courthouse Maintenance	e	4 Vendors	6 Transactions	
120	DEPT 10185 Centurylink Communications Inc		Service Officer				
	01- 120- 000- 0000- 6250 10185 Centurylink Communications Inc	24.82 24.82	Local phone	1 Transactions	320295974	Telephone	N
120	DEPT Total:	24.82	Service Officer		1 Vendors	1 Transactions	
122	DEPT		Planning & Zoning				
	783 Canon Financial Services, Inc 01- 122- 000- 0000- 6231	400.40	Contract 046		21242250	Comissos Labor Contrasto Brogram	n N
	783 Canon Financial Services, Inc	166.12 166.12	Contract 046	1 Transactions	21342258	Services, Labor, Contracts, Programs	III IN
	6097 Verizon Wireless						
	01- 122- 000- 0000- 6250 6097 Verizon Wireless	74.59 74.59	Cell phone	1 Transactions	380690138	Telephone	N
	Verilla Wileless	74.55		Tuilsactions			
122	DEPT Total:	240.71	Planning & Zoning		2 Vendors	2 Transactions	
123	DEPT 9151 River Valley Forensic Services PA		Coroner				
	01-123-000-0000-6231	500.00	ME 20- 0115		1060	Coroner Fees	6
	01- 123- 000- 0000- 6231	250.00	February contract service	s	1060	Coroner Fees	6
	01- 123- 000- 0000- 6231	500.00	ME 20- 0542		1092	Coroner Fees	6
	01- 123- 000- 0000- 6231	250.00	March contract services		1092	Coroner Fees	6
	9151 River Valley Forensic Services PA	1,500.00		4 Transactions			
123	DEPT Total:	1,500.00	Coroner		1 Vendors	4 Transactions	
200	DEPT 170 <b>Aitkin Motor Company</b>		Enforcement				
	01- 200- 000- 0000- 6302	60.86 Copyright 201	grill guard bolts #223 10- 2019 Integrated Fi		28156 ms	Car Maintenance	N

#### LAH1 4/28/20 11:52AM 1 General Fund

200

### **Aitkin County**



### Audit List for Board COMMISSIONER'S VOUCHERS ENTRIES

	No.	Name Account/Formula Aitkin Motor Company	Rpt Accr	Amount 60.86	Warrant Description Service Da	ates 1 Transaction	Invoice # Paid On Bhf #	Account/Formula Descripti On Behalf of Name	1099
		AT&T Mobility 01- 200- 000- 0000- 6250 AT&T Mobility		445.53 445.53	deputy cell phones	1 Transaction	287297906116 s	Telephone	N
		Centurylink Communications 01- 200- 000- 0000- 6250 Centurylink Communications		7.81 7.81	Local phone	1 Transaction	320295974 s	Telephone	N
		Galls LLC 01- 200- 000- 0000- 6410 Galls LLC		506.25 506.25	uniform shirts, pants #202	2 1 Transaction	015421979 s	Clothing Allowance	N
		RCB Collections Range Credit 01- 200- 000- 0000- 6231 RCB Collections Range Credit		15.13 15.13	employment background	check 1 Transaction	04- 16 s	Services & Labor (Incl Contracts)	N
		Revelin Vehicle Solutions, LL0 01- 200- 000- 0000- 6302 Revelin Vehicle Solutions, LL0		2,925.00 2,925.00	upfit #219 Explorer	1 Transaction	230 s	Car Maintenance	Y
		Sandberg/Kristi 01- 200- 000- 0000- 6150 Sandberg/Kristi		1,000.00 1,000.00	Health insurance	1 Transaction	s	Health Insurance- Employer	N
		The Tire Barn 01- 200- 000- 0000- 6302 01- 200- 000- 0000- 6302 01- 200- 000- 0000- 6302 01- 200- 000- 0000- 6302 The Tire Barn		58.05 44.05 25.00 172.35 299.45	oil change, rotate #212 oil change #204 tire repair #224 battery #221	4 Transactions	52172 52200 52309 52413	Car Maintenance Car Maintenance Car Maintenance Car Maintenance	N N N
		WEX BANK 01- 200- 000- 0000- 6511 WEX BANK		3,641.81 3,641.81	deputy gas	1 Transactions	64961828 s	Gas And Oil	N
)	DEPT T	otal:		8,901.84	Enforcement		9 Vendors	12 Transactions	

### **Aitkin County**

INTEGRATED FINANCIAL SYSTEMS

4/28/20 1° 1 General Fund

LAH1

11:52AM Audit List for Board COMMISSIONER'S VOUCHERS ENTRIES

202	<u>No.</u> DEPT 6049	r <u>Name</u> <u>Account/Formula</u> Farm Island Repair & Marine 01- 202- 000- 0000- 6610 Farm Island Repair & Marine	<u>Rpt</u> <u>Accr</u>	Amount 202.00 202.00	Warrant Description Service I Boat & Water  XXL Fishing Vests (4)		Invoice # Paid On Bhf #  69336	Account/Formula Descript On Behalf of Name  Equipment	1 <u>1099</u> N
202	DEPT 7	Γotal:		202.00	Boat & Water		1 Vendors	1 Transactions	
203		AT&T Mobility 01- 203- 000- 0000- 6250 AT&T Mobility		28.32 28.32	Snowmobile #208 cell phone	1 Transaction	287297906116 as	Telephone	N
		WEX BANK 01-203-000-0000-6511 WEX BANK		275.34 275.34	#208 gas	1 Transaction	64961828 as	Gas And Oil	N
203	DEPT 1	Fotal:		303.66	Snowmobile		2 Vendors	2 Transactions	
204		WEX BANK 01-204-000-0000-6511 WEX BANK		122.05 122.05	ATV #208 gas	1 Transaction	64961828 as	Gas And Oil	N
204	DEPT 7	Total:		122.05	ATV		1 Vendors	1 Transactions	
252		AT&T Mobility 01- 252- 000- 0000- 6250 AT&T Mobility		65.08 65.08	Corrections disp, xport cell phone	1 Transaction	287297906116 Is	Telephone	N
		Bureau of Crim. Apprehension 01-252-000-0000-6231 Bureau of Crim. Apprehension		390.00 390.00	CJDN Access Fee	1 Transaction	598471 s	Services & Labor (Incl Contracts)	N
		Canon Financial Services, Inc 01- 252- 000- 0000- 6231 Canon Financial Services, Inc		101.52 101.52	dispatch copier lease	1 Transaction	21305066 s	Services & Labor (Incl Contracts)	N

#### LAH1 4/28/20 11:52AM 1 General Fund

### **Aitkin County**



### Audit List for Board COMMISSIONER'S VOUCHERS ENTRIES

<u>No.</u>	Name Rpt Account/Formula Accr Centurylink Communications Inc	Amount	Warrant Description Service I		Invoice # Paid On Bhf #	Account/Formula Descripti On Behalf of Name	1099
	01- 252- 000- 0000- 6250 Centurylink Communications Inc	7.81 7.81	Local phone	1 Transaction	320295974 ns	Telephone	N
	Crawford Supply Company 01- 252- 252- 0000- 6405 Crawford Supply Company	205.20 205.20	shampoo, conditioner	1 Transaction	1278605 ns	Prisoner Welfare	N
	Dalco Enterprises, Inc. 01- 252- 000- 0000- 6405 01- 252- 000- 0000- 6422 Dalco Enterprises, Inc.	57.75 315.05 372.80	Large nitrile gloves can liners, roll towels	2 Transaction	3600894 3600944 as	Office & Computer Supplies Janitorial Supplies	N N
	Department of Transportation 01- 252- 000- 0000- 6231 Department of Transportation	8,160.48 8,160.48	2020 ARMER Mot/SUA A	gmt 1 Transaction	603532 ns	Services & Labor (Incl Contracts)	N
	Galls LLC 01- 252- 000- 0000- 6410 Galls LLC	177.95 177.95	uniform shirt Tierney	1 Transaction	015408111 ns	Clothing Allowance	N
	Keefe Supply Company 01- 252- 252- 0000- 6405 Keefe Supply Company	294.16 294.16	commissary supplies	1 Transaction	1278573 ns	Prisoner Welfare	N
	Minnesota Energy Resources Corporation 01- 252- 000- 0000- 6254 Minnesota Energy Resources Corporation	2,485.80 2,485.80	Courthouse	1 Transaction	506823754 as	Utilities & Heating	N
	Pan- O- Gold Baking Company 01- 252- 000- 0000- 6418 01- 252- 000- 0000- 6418 Pan- O- Gold Baking Company	44.77 37.66 82.43	groceries groceries	2 Transaction	10002420100009 10002420107003 as	Groceries Groceries	N N
	Reinhart Foodservice 01- 252- 000- 0000- 6418 01- 252- 000- 0000- 6418 01- 252- 000- 0000- 6418 01- 252- 000- 0000- 6418	15.30 28.21- 16.39- 200.33	tartar sauce return groceries return groceries milk		188367 190354 197984 199628	Groceries Groceries Groceries Groceries	Y Y Y Y

### LAH1 4/28/20 11:52AM

1 General Fund

**Aitkin County** 



### Audit List for Board COMMISSIONER'S VOUCHERS ENTRIES

	No.	r Name Account/Formula 01-252-000-0000-6418 01-252-000-0000-6418 01-252-000-0000-6418 01-252-000-0000-6418 Reinhart Foodservice	<u>Rpt</u> <u>Accr</u>	Amount 67.66 1,127.14 15.83 883.44 2,265.10	Warrant Description Service ham groceries chocolate milk groceries		Invoice # Paid On Bhf # 209400 209434 210417 214377	Account/Formula Descripti On Behalf of Name Groceries Groceries Groceries Groceries	1099 Y Y Y Y
		The Tire Barn 01- 252- 000- 0000- 6302 The Tire Barn		76.08 76.08	oil change, rotate xport	impal 1 Transaction	52374 ns	Car Maintenance	N
		WEX BANK 01- 252- 000- 0000- 6330 WEX BANK		198.69 198.69	transport gas	1 Transaction	64961828 ns	Prisoner Transportation & Travel	N
		Yde's Major Appliance 01- 252- 000- 0000- 6231 Yde's Major Appliance		159.00 159.00	clean out water valve	1 Transaction	161492 ns	Services & Labor (Incl Contracts)	N
252	DEPT T	Total:		15,042.10	Corrections		15 Vendors	24 Transactions	
257		Canon Financial Services, Inc 01-257-000-0000-6342 Canon Financial Services, Inc		140.67 140.67	Community Corrections Contract 036	s 1 Transaction	21342263 ns	Office Equipment Rental/Contracts	N
		Dakota County Financial Ser 01-257-255-0000-6204 Dakota County Financial Ser		562.00 562.00	IAP Secure Detention 03/09/2020	03/10/2020 1 Transaction	P0000279	Juvenile Detention	N
		Redwood Toxicology Labora 01- 257- 267- 0000- 6274 Redwood Toxicology Labora		31.13 31.13	Urinalysis testing	1 Transaction	2239920203 ns	Drug Testing Fee	6
257	DEPT 1	Total:		733.80	Community Correction	ıs	3 Vendors	3 Transactions	

### LAH1 4/28/20 11:52AM

1 General Fund

**Aitkin County** 



### Audit List for Board COMMISSIONER'S VOUCHERS ENTRIES

	No.	Account/Formula Accr 01- 280- 000- 0000- 6610 Acme Tools Duluth	Amount 1,958.00 1,958.00	Warrant Description Service Da 2 Honda Generators (Enb		Invoice # Paid On Bhf # 7483024	Account/Formula Descripti On Behalf of Name Equipment	1099 N
		Centurylink Communications Inc 01-280-000-0000-6250 Centurylink Communications Inc	1.36 1.36	Local phone	1 Transaction	320295974 as	Telephone	N
		Hometown Bldg Supply 01- 280- 201- 0000- 6610 01- 280- 201- 0000- 6610 Hometown Bldg Supply	124.84 21.50 146.34	wood for shelving tac trail wood for shelving tac trail		2004- 003764 2004- 003769	Enbridge Pipeline - Equipment Enbridge Pipeline - Equipment	N N
		Warner and Warner Inc 01- 280- 000- 0000- 6610 Warner and Warner Inc	1,900.00 1,900.00	sandbags 12 x 1,000	1 Transaction	87175- IN IS	Equipment	N
280	DEPT 7	'otal:	4,005.70	Emergency Management		4 Vendors	5 Transactions	
390	DEPT 14899	Tech Tronix Inc		Environmental Health (FBL	.)			
	14899	01- 390- 000- 0000- 6231 <b>Tech Tronix Inc</b>	200.00 200.00	Software	1 Transaction	128 is	Services, Labor, Contracts	N
390	DEPT T	otal:	200.00	Environmental Health (FB	L)	1 Vendors	1 Transactions	
391		Aitkin Motor Company 01- 391- 000- 0000- 6302 01- 391- 000- 0000- 6302 Aitkin Motor Company	45.76 45.76 91.52	Solid Waste Fuel saver pkg 16 Escape Fuel saver pkg 12 Escape	2 Transaction	27775 27786 s	Car Maintenance Car Maintenance	N N
		Garrison Disposal Company, Inc 01- 391- 060- 0000- 6360 01- 391- 060- 0000- 6360 Garrison Disposal Company, Inc	7,387.30 12,247.38 19,634.68	Monthly recycling contract Monthly recycling contract		s	Recycling Contract Recycling Contract	N N
		<b>Verizon Wireless</b> 01- 391- 000- 0000- 6250	42.53	Monthly cellular - Neff		286252299	Telephone	N

### Aitkin County 11:52AM Audit List for Roard COU

LAH1 4/28/20

1 General Fund

INTEGRATED FINANCIAL SYSTEMS

### Audit List for Board COMMISSIONER'S VOUCHERS ENTRIES

$D \Delta T \Delta$	٠,
rayr	_

	Vendor <u>Name</u> <u>No. Account/Formula</u> 6097 Verizon Wireless	Rpt Accr Amount 42.53	Warrant Description Service Dates 1 Trans	Invoice # Paid On Bhf # actions	Account/Formula Descripti 1099 On Behalf of Name
391	DEPT Total:	19,768.73	Solid Waste	3 Vendors	5 Transactions
601	DEPT 89471 <b>Aitkin Co 4- H Council</b> 01- 601- 551- 0000- 5840 <b>89471 Aitkin Co 4- H Council</b>	120.00 120.00	Extension  Plat book sales License center  1 Trans	12829 actions	4- H Plat Book Sales N
601	DEPT Total:	120.00	Extension	1 Vendors	1 Transactions
1	Fund Total:	66,808.09	General Fund		102 Transactions

4/28/20 11:52AM B Road & Bridge

### **Aitkin County**



### Audit List for Board COMMISSIONER'S VOUCHERS ENTRIES

301		r <u>Name</u> <u>Account/Formula</u>	<u>Rpt</u> <u>Accr</u>	Amount	Warrant Description Service D  R&B Administration		Invoice # Paid On Bhf #	Account/Formula Descripti On Behalf of Name	1099
		Canon Financial Services, Inc 03-301-000-0000-6300 Canon Financial Services, Inc		162.82 162,82	CONTRACT CHARGES	1 Transaction	21342255 ns	Service Contracts	N
		Shred Right 03-301-000-0000-6400 Shred Right		30.00 30.00	DOCUMENT DESTRUCTION	N 1 Transaction	526825 as	Supplies And Materials	N
		Welle/John Thomas 03- 301- 000- 0000- 6241 Welle/John Thomas		122.50 122.50	AELSLAGID CERTIFICATE	RENEWAL  1 Transaction	AELAEL00009754 as	Fees/Prof/Misc	N
301	DEPT T	rotal:		315.32	R&B Administration		3 Vendors	3 Transactions	
302		Forestry Suppliers Inc 03-302-000-0000-6449 Forestry Suppliers Inc		497.32 497.32	R&B Engineering/Constru SURVEY SUPPLIES	action  1 Transaction	680893- 00 as	Rd/Br Engr. Supplies	N
302	DEPT T	Cotal:		497.32	R&B Engineering/Const	ruction	1 Vendors	1 Transactions	
303		Antoine Electric 03-303-000-0000-6298 Antoine Electric		4,471.00 4,471.00	R&B Highway Maintenand MCGREGOR SHOP	ce 1 Transaction	20075	Shop Maintenance	N
		Best Oil Company 03- 303- 000- 0000- 6513 03- 303- 000- 0000- 6513 03- 303- 000- 0000- 6513 Best Oil Company		759.42 480.04 705.01 1,944.47	PALISADE DIESEL JACOBSON DIESEL SWATARA DIESEL	3 Transaction	18207 18207 18207	Motor Fuel & Lubricants Motor Fuel & Lubricants Motor Fuel & Lubricants	N N N
	13075	Blue Tarp Financial Inc. 03-303-000-0000-6298 Blue Tarp Financial Inc.		1,197.98 1,197.98	METAL BAND SAW	1 Transaction	44739762	Shop Maintenance	N
	8674	Boyer Trucks							

#### LAH1 4/28/20 11:52AM 3 Road & Bridge

**Aitkin County** 



### Audit List for Board COMMISSIONER'S VOUCHERS ENTRIES

	Name Account/Formula A 03- 303- 000- 0000- 6590	<u>Rpt</u> .ccr <u>Amount</u> 122.58	Warrant Description Service Description REPAIR PARTS	ates	Invoice # Paid On Bhf # 77330R	Account/Formula Descripti On Behalf of Name Repair & Maintenance Supplies	1099 N
8674	Boyer Trucks	122.58		1 Transaction	S		
	Centurylink 03- 303- 000- 0000- 6254 Centurylink	31.41 31.41	FAX: HWY OFFICE Apr/Ma	y 1 Transaction	313199328 s	Utilities	N
	Charter Communications 03- 303- 000- 0000- 6254 Charter Communications	140.25 140.25	PHONE:HWY OFFICE	1 Transaction	0- 022823041920 s	Utilities	N
14887 14887	Cintas Corporation 03- 303- 000- 0000- 6298 03- 303- 000- 0000- 6298 Cintas Corporation	17.72 17.72 35.44	SHOP LAUNDRY SHOP LAUNDRY	2 Transactions	4047814642 4048373699 s	Shop Maintenance Shop Maintenance	N N
	City Of Hill City 03- 303- 000- 0000- 6825 City Of Hill City	3,603.45 3,603.45	2020- 2021 MUNICIPAL M.	AINTENANC 1 Transactions	s	Maintenance Agreements	N
	City Of Tamarack 03-303-000-0000-6825 City Of Tamarack	3,230.68 3,230.68	2020/2021 MUNICIPAL M.	AINTENANC 1 Transactions	s	Maintenance Agreements	N
5 <b>893</b> 5 <b>893</b>	Consolidated Telecommunication 03- 303- 000- 0000- 6254 Consolidated Telecommunication	150.00	HIGH SPEED INTERNET	1 Transactions	20763358 s	Utilities	N
	Diamond Industrial Cleaning Equ 03- 303- 000- 0000- 6590 03- 303- 000- 0000- 6590 Diamond Industrial Cleaning Equ	130.00 204.82	REPAIR LABOR REPAIR PARTS	2 Transactions	19351 19351 s	Repair & Maintenance Supplies Repair & Maintenance Supplies	Y Y
	Dixon Mechanical Electric, LLP 03- 303- 000- 0000- 6590 Dixon Mechanical Electric, LLP	185.00 185.00	REPAIR PARTS	1 Transactions	3640 s	Repair & Maintenance Supplies	N
	<b>Dotzler Power Equipment</b> 03- 303- 000- 0000- 6298	40.00	OILER REPAIR		13522	Shop Maintenance	Y

### LAH1 4/28/20 11:52AM 3 Road & Bridge

### **Aitkin County**



### Audit List for Board COMMISSIONER'S VOUCHERS ENTRIES

<u>No.</u>	r Name Rpt Account/Formula Accr Dotzler Power Equipment	Amount 40.00	Warrant Description Service D		Account/Formula Descripti On Behalf of Name	1099
	Fleet Pride, Inc. 03- 303- 000- 0000- 6590 Fleet Pride, Inc.	533.57 533.57	REPAIR PARTS	49793637 1 Transactions	Repair & Maintenance Supplies	N
12101	rectifie, ne.	333.57		Transactions		
1818	Glen's Sign Dezine					
1010	03- 303- 000- 0000- 6516	224.00	E- 911 STREET SIGNING		Signs & Posts	Y
1818	Glen's Sign Dezine	224.00		1 Transactions		
11715	Granite Electronics					
11713	03- 303- 000- 0000- 6590	435.00	REPAIR LABOR	154004526-1	Repair & Maintenance Supplies	Y
	03-303-000-0000-6590	8.00	REPAIR PARTS	154004526-1	Repair & Maintenance Supplies	Y
11715	Granite Electronics	443.00		2 Transactions		
01107	Lake Country Power					
91167	03- 303- 000- 0000- 6254	183.32	MAR/APR JACOBSON	1400073000	Utilities	N
	03- 303- 000- 0000- 6254	96.87	MAR/APR SWATARA	140946401	Utilities	N
91187	Lake Country Power	280.19		2 Transactions	Othities	11
7899	Locators & Supplies, Inc					
7000	03- 303- 000- 0000- 6298	390.04	AITKIN SHOP SUPPLIES	0283644- IN	Shop Maintenance	N
7899	Locators & Supplies, Inc	390.04		1 Transactions		
8527	Midstates Equipment & Supply					
	03- 303- 000- 0000- 6590	373.34	REPAIR PARTS	220248	Repair & Maintenance Supplies	N
8527	Midstates Equipment & Supply	373.34		1 Transactions		
3160	Mille Lacs Energy Coop-Albert Lea					
0.00	03-303-000-0000-6254	715.98	POWER: PALISADE	18- 52- 026- 01	Utilities	N
	03-303-000-0000-6254	64.96	169 & CSAH 3	19- 23- 010- 01	Utilities	N
	03- 303- 000- 0000- 6254	158.84	POWER: MCGREGOR	29- 53- 003- 01	Utilities	N
	03- 303- 000- 0000- 6254	1,553.78	POWER: AITKIN	33- 52- 007- 02	Utilities	N
	03- 303- 000- 0000- 6254	58.12	169 & CSAH 28	39- 62- 022- 01	Utilities	N
	03-303-000-0000-6254	42.52	CSAH 12	40-06-000-01	Utilities	N
	03-303-000-0000-6254	63.74	47 & CSAH 2	54- 51- 104- 01	Utilities	N
3160	Mille Lacs Energy Coop-Albert Lea	2,657.94		7 Transactions		
01.70	MORTH CENTRAL INTERNATIONAL LLC					

4/28/20 11:52AM 3 Road & Bridge

### **Aitkin County**



### Audit List for Board COMMISSIONER'S VOUCHERS ENTRIES

No.	r Name Rpt Account/Formula Accr 03- 303- 000- 0000- 6590 03- 303- 000- 0000- 6590 03- 303- 000- 0000- 6590 NORTH CENTRAL INTERNATIONAL, LLC	Amount 110.28 317.89 1,391.31 1,819.48	Warrant Description Service Dates REPAIR PARTS REPAIR PARTS REPAIR PARTS 3 Transaction	Invoice # Paid On Bhf # 839223X1 839601 840282 ons	Account/Formula Descripti On Behalf of Name Repair & Maintenance Supplies Repair & Maintenance Supplies Repair & Maintenance Supplies	1099 N N N
10701	Northern Safety Technology Inc 03- 303- 000- 0000- 6590		DEDAIR DARTS	50103	Danais & Maintenana Cumplica	λī
10701	Northern Safety Technology Inc	185.60 185.60	REPAIR PARTS  1 Transaction	50192 ons	Repair & Maintenance Supplies	N
4070	Riley Auto Supply					
	03- 303- 000- 0000- 6590	108.98	REPAIR PARTS	6015138	Repair & Maintenance Supplies	N
	03- 303- 000- 0000- 6298	59.88	AITKIN SHOP SUPPLIES	6015459	Shop Maintenance	N
	03- 303- 000- 0000- 6590	361.95	REPAIR PARTS	615145	Repair & Maintenance Supplies	N
	03- 303- 000- 0000- 6590	369.96	REPAIR PARTS	615151	Repair & Maintenance Supplies	N
	03- 303- 000- 0000- 6590	156.83	REPAIR PARTS	615168	Repair & Maintenance Supplies	N
	03- 303- 000- 0000- 6590	12.98	REPAIR PARTS	615177	Repair & Maintenance Supplies	N
	03- 303- 000- 0000- 6590	11.99	REPAIR PARTS	615212	Repair & Maintenance Supplies	N
	03- 303- 000- 0000- 6590	46.18	REPAIR PARTS	615251	Repair & Maintenance Supplies	N
	03-303-000-0000-6590	297.99	REPAIR PARTS	615282	Repair & Maintenance Supplies	N
	03- 303- 000- 0000- 6298	42.29	AITKIN SHOP SUPPLIES	615384	Shop Maintenance	N
	03- 303- 000- 0000- 6590	130.00	REPAIR PARTS	615391	Repair & Maintenance Supplies	N
	03- 303- 000- 0000- 6298	17.96	AITKIN SHOP SUPPLIES	615437	Shop Maintenance	N
	03-303-000-0000-6590	324.16	REPAIR PARTS	615448	Repair & Maintenance Supplies	N
	03- 303- 000- 0000- 6590	232.79	REPAIR PARTS	615458	Repair & Maintenance Supplies	N
	03- 303- 000- 0000- 6590	34.68	REPAIR PARTS	615466	Repair & Maintenance Supplies	N
	03- 303- 000- 0000- 6590	29.97	REPAIR PARTS	615467	Repair & Maintenance Supplies	N
	03- 303- 000- 0000- 6590	10.07	REPAIR PARTS	615491	Repair & Maintenance Supplies	N
	03- 303- 000- 0000- 6590	17.36	REPAIR PARTS	615518	Repair & Maintenance Supplies	N
4070	Riley Auto Supply	2,266.02	18 Transactio	ons		
10257	Sadie Llama Designs					
	03- 303- 000- 0000- 6516	85.50	E- 911 SIGNING	87884.6198	Signs & Posts	Y
	03- 303- 000- 0000- 6516	69.72	SIGNS	87884.6198	Signs & Posts	Y
10257	Sadie Llama Designs	155.22	2 Transaction	ons		
90805	Temco					
	03- 303- 000- 0000- 6590	198.60	REPAIR PARTS	24828	Repair & Maintenance Supplies	Y
	03- 303- 000- 0000- 6590	37.03	REPAIR PARTS	24832	Repair & Maintenance Supplies	Y
	03- 303- 000- 0000- 6590	83.00	REPAIR PARTS	24837	Repair & Maintenance Supplies	Y

### LAH1 4/28/20 11:52AM 3 Road & Bridge

### **Aitkin County**



### Audit List for Board COMMISSIONER'S VOUCHERS ENTRIES

,	No.	r <u>Name</u> <u>Account/Formula</u> 03- 303- 000- 0000- 6590	Rpt Accr	<u>Amount</u> 700.00	Warrant Description Service D REPAIR LABOR		Invoice # Paid On Bhf # 24837	Account/Formula Descripti On Behalf of Name Repair & Maintenance Supplies	1099 Y
	90805	Temco		1,018.63		4 Transaction	ns .		
	8605	Wayne's Sanitation Llc							
	0005	03-303-000-0000-6254		52.51	GARBAGE: MCGRATH		303227	Utilities	N
	8605	Wayne's Sanitation Llc		52.51		1 Transaction			- 1
	5295	<b>Ziegler Inc</b> 03- 303- 000- 0000- 6590			DEDAID DADTO		PC100002044	Provide O Marian	
		03- 303- 000- 0000- 6590		1,178.60	REPAIR PARTS REPAIR LABOR		PC190093844 SW190028254	Repair & Maintenance Supplies	N
		03- 303- 000- 0000- 6590		913.00	REPAIR LABOR REPAIR PARTS		SW190028254 SW190028254	Repair & Maintenance Supplies Repair & Maintenance Supplies	Y Y
	5295	Ziegler Inc		682.22 2,773.82	REPAIR PARTS	3 Transaction		Repair & Maintenance Supplies	1
	5255	Ziegiei iiie		2,773.02		5 Hansaction	15		
303	DEPT 1	Total:		28,660.44	R&B Highway Maintenar	nce	27 Vendors	64 Transactions	
307	DEPT				R&B Capital Infrastructur	e			
	7652	Erickson Engineering Co.							
		03-307-000-0000-6260		3,180.00	PROFESSIONAL SERVICES		13557	Professional Services	Y
	7050	03- 307- 000- 0000- 6260		9,624.00	PROFESSIONAL SERVICES		13558	Professional Services	Y
	7652	Erickson Engineering Co.		12,804.00		2 Transaction	IS		
	10976	Larson/Leonard							
		03- 307- 000- 0000- 6362		11,270.00	DAMAGES			Right Of Way	N
	10976	Larson/Leonard		11,270.00		1 Transaction	ıs		
								33	
		MENNE/FRANCIS M & DIANI	E S						
		03- 307- 000- 0000- 6362		2,000.00	DAMAGES		PARCEL 23	Right Of Way	N
	15163	MENNE/FRANCIS M & DIANI	£ S	2,000.00		1 Transaction	S		
	8716	SEH							
		03- 307- 000- 0000- 6260		1,800.00	BRIDGE MAT INSPECTION	ī	378598	Professional Services	Y
		03- 307- 000- 0000- 6260		600.00	BRIDGE MAT INSPECTION	,	383890	Professional Services	Y
	8716	SEH		2,400.00		2 Transaction	s		
307	DEPT T	otal:		28,474.00	R&B Capital Infrastructur	re	4 Vendors	6 Transactions	
308	DEPT 8771	Cummins Npower			R&B Equipment & Facilitie	es			

### LAH1 4/28/20

4/28/20 11:52AM 3 Road & Bridge Aitkin County



### Audit List for Board COMMISSIONER'S VOUCHERS ENTRIES

	Vendor Name No. Account/Formula 03- 308- 000- 0000- 6600 8771 Cummins Npower	9,0	nount 675.10 675.10	Warrant Description Service Dates ENGINE  1 Transaction	Invoice # Paid On Bhf # E6-16122	Account/Formula Descripti 1099 On Behalf of Name Capital Outlay-Facilities N
308	DEPT Total:	9,6	675.10	R&B Equipment & Facilities	1 Vendors	1 Transactions
3	Fund Total:	67,6	622.18	Road & Bridge		75 Transactions

#### LAH1 4/28/20 11:52AM 5 Health & Human Services

**Aitkin County** 



### Audit List for Board COMMISSIONER'S VOUCHERS ENTRIES

		r <u>Name</u> <u>Account/Formula</u>	<u>Rpt</u> <u>Accr Amo</u>	unt	Warrant Description Service I		Invoice # Paid On Bhf #	Account/Formula Descripti 1 On Behalf of Name	1099
257	DEPT 8239	<b>Ameripride Linen &amp; Apparel Se</b> 05- 257- 000- 0000- 6422		7.60	Community Corrections Cleaning Supplies		220666700	Janitorial Services/Supplies	N
	8239	Ameripride Linen & Apparel Se	ervices	7.60	03/24/2020	1 Transaction	ns		
	88628	<b>Dalco Enterprises, Inc.</b> 05- 257- 000- 0000- 6422	,	5.20	Broom for walk behind s	sweeper	3590364	Janitorial Services/Supplies	N
	88628	Dalco Enterprises, Inc.		5.20	03/31/2020	1 Transaction	as		
257	DEPT 7	Total:	1;	2.80	Community Corrections	5	2 Vendors	2 Transactions	
400	DEPT	Aibir Courte DAC			Public Health Departmen	nt			
	85003	Aitkin County DAC 05- 400- 440- 0410- 6231		1.83	Cleaning 03/12/2020			Services/Labor/Contracts	N
		05- 400- 440- 0410- 6231	(	6.90	Papershred	03/09/2020		Services/Labor/Contracts	N
	85003	Aitkin County DAC	8	8.73		2 Transaction	as		
	8239	<b>Ameripride Linen &amp; Apparel Se</b> 05- 400- 440- 0410- 6422		9.66	Cleaning Supplies 03/24/2020		220666700	Janitorial Services/Supplies	N
	8239	Ameripride Linen & Apparel Se	ervices	9.66		1 Transaction	ns .		
		Canon Financial Services, Inc 05- 400- 440- 0410- 6301	44	4.29	Mailroom Contract Charge 04/01/2020	ge - 04/ 04/30/2020	21342257	Equipment Lease/Space Rental	N
		05- 400- 440- 0410- 6301	265	5.77	PH Contract Charge- Apr 04/01/2020	· '20 04/30/2020	21342260	Equipment Lease/Space Rental	N
		05- 400- 440- 0410- 6301	27	7.13	OSS Contract Charge - 0		22342256	Equipment Lease/Space Rental	N
	783	Canon Financial Services, Inc	337	7.19		3 Transaction	.s		
		Centurylink Communications In 05- 400- 440- 0410- 6250 Centurylink Communications In	3	3.13 3.13	Local phone	1 Transaction	320295974 s	Telephone	N

#### LAH1 4/28/20

28/20 11:52AM Health & Human Services **Aitkin County** 



### Audit List for Board COMMISSIONER'S VOUCHERS ENTRIES

Page 20

No.	or Name Rp  Account/Formula Accr  Dalco Enterprises, Inc.	t <u>Amount</u>	Warrant Description Service		Invoice # Paid On Bhf #	Account/Formula Descripti On Behalf of Name	<u>1099</u>
00020	05-400-440-0410-6422	6.60	Broom for walk behind 03/31/2020	sweeper	3590364	Janitorial Services/Supplies	N
88628	Dalco Enterprises, Inc.	6.60	03/31/2020	1 Transaction	ıs		
13904	Hill City Assembly of God Church 05- 400- 410- 0413- 6301	45.00	Wic Rent Jan- Mar '20 01/01/2020	03/31/2020		Wic Space Rentals	1
13904	Hill City Assembly of God Church	45.00		1 Transaction	ıs		
10698	<b>Stericy cle,Inc</b> 05- 400- 440- 0410- 6231	19.27	Steri- Safe 05/01/2020	05/31/2020	4009290512	Services/Labor/Contracts	6
10698	Stericycle,Inc	19.27		1 Transactions			
400 DEPT	Total:	429.58	Public Health Departm	ent	7 Vendors	10 Transactions	
<b>420</b> DEPT 85003	Aitkin County DAC		Income Maintenance				
00000	05- 420- 600- 4800- 6231	3.80	Cleaning 03/12/2020			Services/Labor/Contracts	N
	05- 420- 600- 4800- 6231	14.23	Papershred 03/02/2020	03/09/2020		Services/Labor/Contracts	N
85003	Aitkin County DAC	18.03	03/02/2020	2 Transaction	ıs		
8239	Ameripride Linen & Apparel Services 05-420-600-4800-6422	20.03	Cleaning Supplies 03/24/2020		220666700	Janitorial Services/Supplies	N
8239	Ameripride Linen & Apparel Services	20.03		1 Transaction	as .		
783	<b>Canon Financial Services, Inc</b> 05- 420- 600- 4800- 6301	91.34	Mailroom Contract Char	rge - 04/ 04/30/2020	21342257	Equipment Lease/Space Rental	N
	05- 420- 600- 4800- 6301	55.97	OSS Contract Charge - 0		22342256	Equipment Lease/Space Rental	N
783	Canon Financial Services, Inc	147.31	3 .7 3 .7 2323	2 Transaction	S		
10185	Centurylink Communications Inc 05- 420- 600- 4800- 6250	6.45 Convright 201	Local phone 0- 2019 Integrated F	inancial Syste	320295974	Telephone	N

Copyright 2010- 2019 Integrated Financial Systems

#### LAH1 4/28/20 11:52AM 5 Health & Human Services

### **Aitkin County**



### Audit List for Board COMMISSIONER'S VOUCHERS ENTRIES

	<u>No.</u>	Name Account/Formula A Centurylink Communications Inc	Rpt         Amount           c         6.45			Invoice # Paid On Bhf #	Account/Formula Descripti On Behalf of Name	<u>1099</u>
		Dalco Enterprises, Inc. 05- 420- 600- 4800- 6422 Dalco Enterprises, Inc.	13.70	03/31/2020		3590364	Janitorial Services/Supplies	N
	00020	Date Emerprises, Inc.	13.70		1 Transactions			
	11051	<b>Department of Human Services</b> 05- 420- 640- 4800- 6231	418.99	CS Monthly Fed Offset 03/01/2020	Fee 03/31/2020	A300C010201	Services/Labor/Contracts	N
	11051	Department of Human Services	418.99		1 Transaction	ıs		
		Stericycle,Inc 05- 420- 600- 4800- 6231	39.73	05/01/2020	05/31/2020	4009290512	Services/Labor/Contracts	6
	10698 Stericycle,Inc		39.73		1 Transactions			
420	DEPT T	otal:	664.24	Income Maintenance		7 Vendors	9 Transactions	
	DEPT 85003	Aitkin County DAC		Social Services				
		05- 430- 700- 4800- 6231	5.87	Cleaning 03/12/2020			Services/Labor/Contracts	N
		05- 430- 700- 4800- 6231	22.00		03/09/2020		Services/Labor/Contracts	N
	85003	Aitkin County DAC	27.87		2 Transaction	ns		
	8239	<b>Ameripride Linen &amp; Apparel Serv</b> 05- 430- 700- 4800- 6422	vices 31.77	Cleaning Supplies 03/24/2020		220666700	Janitorial Services/Supplies	N
	8239	Ameripride Linen & Apparel Serv	vices 31.77		1 Transaction	ıs		
		<b>Canon Financial Services, Inc</b> 05- 430- 700- 4800- 6301	141.16	Mailroom Contract Cha 04/01/2020	urge - 04/ 04/30/2020	21342257	Equipment Lease/Space Rental	N
		05- 430- 700- 4800- 6301	86.50	OSS Contract Charge -	03/20	22342256	Equipment Lease/Space Rental	N
	783	Canon Financial Services, Inc	227.66	04/01/2020	04/30/2020 2 Transaction	ns		2

4/28/20 11:52AM 5 Health & Human Services

### **Aitkin County**



### Audit List for Board COMMISSIONER'S VOUCHERS ENTRIES

		Name	<u>Rpt</u>	<b>A-</b>	Warrant Descripti		Invoice #	Account/Formula Descripti	1099
		Account/Formula	<u>Accr</u>	Amount	Service	e Dates	Paid On Bhf #	On Behalf of Name	
	10185	Centurylink Communicat	ions Inc						
		05- 430- 700- 4800- 6250		9.98	Local phone		320295974	Telephone	N
	10185 Centurylink Communications Inc		9.98	1 Transactions					
	88628	Dalco Enterprises, Inc.							
		05- 430- 700- 4800- 6422		21.73	Broom for walk behine	d sweeper	3590364	Janitorial Services/Supplies	N
				21.75	03/31/2020			J	
	88628	Dalco Enterprises, Inc.		21.73	1 Transactions		ns		
	10657	Quadient Finance USA, In	c						
	1	05- 430- 000- 0000- 1205		2,000.00	Postage		79000110005968	Postage Account	N
					04/07/2020				
	10657	Quadient Finance USA, In	c	2,000.00		1 Transaction	ns		
		Stericycle,Inc							
	1	05- 430- 700- 4800- 6231		61.40	Steri- Safe		4009290512	Services/Labor/Contracts	6
	10000	Candanala In a		24.42	05/01/2020	05/31/2020			
	10698	Stericycle,Inc		61.40		1 Transaction	ns		
430	DEPT T	otal		0.000.44	Social Services		7 Vendors	9 Transactions	
430	DEFI	ota.		2,380.41	Social Services		/ vendors	9 Transactions	
-	D 4 77 .	1-			YY 1-1 0 YY 0			99 m	
5	Fund To	राबा:		3,487.03	Health & Human Serv	ices		30 Transactions	

#### LAH1 4/28/20 10 Trust

11:52AM

### **Aitkin County**



### Audit List for Board COMMISSIONER'S VOUCHERS ENTRIES

		r <u>Name</u> Account/Formula	Rpt Accr Amour	Warrant Descript	tion te Dates	Invoice # Paid On Bhf #	Account/Formula Descript On Behalf of Name	<u>1099</u>	
900	DEPT			Timber Permit Bonds					
	1211	Croatt Enterprises Inc							
		10- 900- 000- 0000- 2300	2,076.0	O Bond refund		13994	Timber Permit Bonds	N	
	1211	Croatt Enterprises Inc	2,076.0	0	1 Transactio	ons			
	10764	D:1 /r_1							
	10764	Pisarek/John 10- 900- 000- 0000- 2300	1 405 5	o Bond Refund		13752	Timber Permit Bonds	N	
		10- 900- 000- 0000- 2300	1,495.5			14073	Timber Permit Bonds	N	
	10764	Pisarek/John	455.0 1.850.5	•	2 Transactio		Timber Termit bonds	14	
	10704	I Iourck, Joini	Pisarek/John 1,950.50		Z Transactions				
	9286	Stangler Logging							
		10- 900- 000- 0000- 2300	663.0	o Bond refund		14017	Timber Permit Bonds	N	
	9286	Stangler Logging	663.0	0	1 Transactio	ons			
	11574	Timber Transport- Curt Raveil	Ш						
		10-900-000-0000-2300	4,039.4			14136	Timber Permit Bonds	N	
	11574	Timber Transport- Curt Raveil	1 4,039.4	6	1 Transactio	ons			
	DEDT T	Cotol:	0.700.0	a Timbar Darwit Dand	_	4 37	F. Tananations		
900	DEPT T	otai.	8,728.9	6 Timber Permit Bond	S	4 Vendors	5 Transactions		
900	DEPT	Oldi.	8,728.9		s	4 vendors	5 Transactions		
	DEPT	Aitkin Motor Company	8,728.9	Forfeited Tax Sales	s	4 vendors	5 Transactions		
	DEPT		8,728.9 47.7	Forfeited Tax Sales	s	27724	Repair & Maintenance Supplies	N	
	DEPT	Aitkin Motor Company		Forfeited Tax Sales  4 Oil change 046	s		Repair & Maintenance Supplies Repair & Maintenance Supplies	N N	
	DEPT	<b>Aitkin Motor Company</b> 10- 923- 000- 0000- 6590	47.7	Forfeited Tax Sales  Oil change 046 Oil change 315 Oil change, windshiel	d, 395	27724	Repair & Maintenance Supplies Repair & Maintenance Supplies Repair & Maintenance Supplies		
	DEPT 170	Aitkin Motor Company 10- 923- 000- 0000- 6590 10- 923- 000- 0000- 6590 10- 923- 000- 0000- 6590 10- 923- 000- 0000- 6590	47.7 49.7	Forfeited Tax Sales  Oil change 046 Oil change 315 Oil change, windshiel	d, 395	27724 27985	Repair & Maintenance Supplies Repair & Maintenance Supplies	N	
	DEPT 170	Aitkin Motor Company 10- 923- 000- 0000- 6590 10- 923- 000- 0000- 6590 10- 923- 000- 0000- 6590	47.7 49.7 1,518.9	Forfeited Tax Sales  Oil change 046 Oil change 315 Oil change, windshiel Oil change, windshiel	d, 395	27724 27985 27997 27998	Repair & Maintenance Supplies Repair & Maintenance Supplies Repair & Maintenance Supplies	N N	
	DEPT 170	Aitkin Motor Company 10- 923- 000- 0000- 6590 10- 923- 000- 0000- 6590 10- 923- 000- 0000- 6590 10- 923- 000- 0000- 6590 Aitkin Motor Company	47.7 49.7 1,518.9 547.7	Forfeited Tax Sales  Oil change 046 Oil change 315 Oil change, windshiel Oil change, windshiel	d, 395 d	27724 27985 27997 27998	Repair & Maintenance Supplies Repair & Maintenance Supplies Repair & Maintenance Supplies	N N	
	DEPT 170	Aitkin Motor Company 10- 923- 000- 0000- 6590 10- 923- 000- 0000- 6590 10- 923- 000- 0000- 6590 10- 923- 000- 0000- 6590 Aitkin Motor Company  Canon Financial Services, Inc	47.7 49.7 1,518.9 547.7 2,164.1	Forfeited Tax Sales  Oil change 046 Oil change 315 Oil change, windshiel Oil change, windshiel	d, 395 d	27724 27985 27997 27998 ons	Repair & Maintenance Supplies Repair & Maintenance Supplies Repair & Maintenance Supplies Repair & Maintenance Supplies	N N N	
	DEPT 170  170  783	Aitkin Motor Company 10- 923- 000- 0000- 6590 10- 923- 000- 0000- 6590 10- 923- 000- 0000- 6590 10- 923- 000- 0000- 6590 Aitkin Motor Company  Canon Financial Services, Inc 10- 923- 000- 0000- 6231	47.7 49.7 1,518.9 547.7 2,164.1	Forfeited Tax Sales  Oil change 046 Oil change 315 Oil change, windshiel Oil change, windshiel  Contract 051	.d, 395 d 4 Transactio	27724 27985 27997 27998 ons 21342262	Repair & Maintenance Supplies Repair & Maintenance Supplies Repair & Maintenance Supplies	N N	
	DEPT 170  170  783	Aitkin Motor Company 10- 923- 000- 0000- 6590 10- 923- 000- 0000- 6590 10- 923- 000- 0000- 6590 10- 923- 000- 0000- 6590 Aitkin Motor Company  Canon Financial Services, Inc	47.7 49.7 1,518.9 547.7 2,164.1	Forfeited Tax Sales  Oil change 046 Oil change 315 Oil change, windshiel Oil change, windshiel  Contract 051	d, 395 d	27724 27985 27997 27998 ons 21342262	Repair & Maintenance Supplies Repair & Maintenance Supplies Repair & Maintenance Supplies Repair & Maintenance Supplies	N N N	
	DEPT 170  170  783  783	Aitkin Motor Company 10- 923- 000- 0000- 6590 10- 923- 000- 0000- 6590 10- 923- 000- 0000- 6590 10- 923- 000- 0000- 6590 Aitkin Motor Company  Canon Financial Services, Inc 10- 923- 000- 0000- 6231	47.7 49.7 1,518.9 547.7 2,164.1	Forfeited Tax Sales  Oil change 046 Oil change 315 Oil change, windshiel Oil change, windshiel  Contract 051	.d, 395 d 4 Transactio	27724 27985 27997 27998 ons 21342262	Repair & Maintenance Supplies Repair & Maintenance Supplies Repair & Maintenance Supplies Repair & Maintenance Supplies	N N N	
	DEPT 170  170  783  783	Aitkin Motor Company 10- 923- 000- 0000- 6590 10- 923- 000- 0000- 6590 10- 923- 000- 0000- 6590 10- 923- 000- 0000- 6590 Aitkin Motor Company  Canon Financial Services, Inc 10- 923- 000- 0000- 6231 Canon Financial Services, Inc	47.7 49.7 1,518.9 547.7 2,164.1	Forfeited Tax Sales  Oil change 046 Oil change 315 Oil change, windshiel Oil change, windshiel  Contract 051	.d, 395 d 4 Transactio	27724 27985 27997 27998 ons 21342262	Repair & Maintenance Supplies Repair & Maintenance Supplies Repair & Maintenance Supplies Repair & Maintenance Supplies	N N N	
	DEPT 170  170  783  783  3100	Aitkin Motor Company 10- 923- 000- 0000- 6590 10- 923- 000- 0000- 6590 10- 923- 000- 0000- 6590 10- 923- 000- 0000- 6590 Aitkin Motor Company  Canon Financial Services, Inc 10- 923- 000- 0000- 6231 Canon Financial Services, Inc McGregor Oil	47.7 49.7 1,518.9 547.7 2,164.1 158.2 158.2	Forfeited Tax Sales  Oil change 046 Oil change 315 Oil change, windshiel Oil change, windshiel  Contract 051  March gas	.d, 395 d 4 Transactio	27724 27985 27997 27998 ons 21342262 ons	Repair & Maintenance Supplies Repair & Maintenance Supplies Repair & Maintenance Supplies Repair & Maintenance Supplies Services, Labor, Contracts	N N N	
	DEPT 170  170  783  783  3100  3100	Aitkin Motor Company 10- 923- 000- 0000- 6590 10- 923- 000- 0000- 6590 10- 923- 000- 0000- 6590 10- 923- 000- 0000- 6590 Aitkin Motor Company  Canon Financial Services, Inc 10- 923- 000- 0000- 6231 Canon Financial Services, Inc McGregor Oil 10- 923- 000- 0000- 6511 McGregor Oil	47.7 49.7 1,518.9 547.7 2,164.1 158.2 158.2	Forfeited Tax Sales  Oil change 046 Oil change 315 Oil change, windshiel Oil change, windshiel  Contract 051  March gas	d, 395 d 4 Transactio 1 Transactio	27724 27985 27997 27998 ons 21342262 ons	Repair & Maintenance Supplies Repair & Maintenance Supplies Repair & Maintenance Supplies Repair & Maintenance Supplies Services, Labor, Contracts	N N N	
	DEPT 170  170  783  783  3100  3100	Aitkin Motor Company 10- 923- 000- 0000- 6590 10- 923- 000- 0000- 6590 10- 923- 000- 0000- 6590 10- 923- 000- 0000- 6590 Aitkin Motor Company  Canon Financial Services, Inc 10- 923- 000- 0000- 6231 Canon Financial Services, Inc McGregor Oil 10- 923- 000- 0000- 6511	47.7 49.7 1,518.9 547.7 2,164.1 158.2 158.2	Forfeited Tax Sales  Oil change 046 Oil change 315 Oil change, windshiel Oil change, windshiel  Contract 051  March gas	d, 395 d 4 Transactio 1 Transactio	27724 27985 27997 27998 ons 21342262 ons	Repair & Maintenance Supplies Repair & Maintenance Supplies Repair & Maintenance Supplies Repair & Maintenance Supplies Services, Labor, Contracts	N N N	

LAH1 4/28/20 10 Trust

11:52AM

# **Aitkin County**

INTEGRATED FINANCIAL SYSTEMS

#### Audit List for Board COMMISSIONER'S VOUCHERS ENTRIES

	Vendor <u>Name</u> <u>Rpt</u> <u>No. Account/Formula Accr</u>	Amount	Warrant Description Service D		Account/Formula Descripti 1099 On Behalf of Name
	3160 Mille Lacs Energy Coop- Albert Lea	49.84		1 Transactions	
	10764 <b>Pisarek/John</b> 10- 923- 000- 0000- 6820 10764 <b>Pisarek/John</b>	134.52 134.52	Overappraised refund	13752 1 Transactions	Refunds & Reimbursements N
923	DEPT Total:	2,534.38	Forfeited Tax Sales	5 Vendors	8 Transactions
926	DEPT 5173 <b>Thomson Reuters- West Publishing</b> 10- 926- 000- 0000- 6408	1.388.44	Law Library Information charges	842071969	Law Books N
	5173 Thomson Reuters- West Publishing	1,388.44	mormation charges	1 Transactions	24.7.2004.0
926	DEPT Total:	1,388.44	Law Library	1 Vendors	1 Transactions
10	Fund Total:	12,651.78	Trust		14 Transactions

#### LAH1

4/28/20 11:52AM 11 Forest Development

# **Aitkin County**



#### Audit List for Board COMMISSIONER'S VOUCHERS ENTRIES

	Vendor <u>Name</u> <u>No.</u> <u>Account/Formula</u>	Rpt Accr Amount	Warrant Description Service Dates	Invoice # Paid On Bhf #	Account/Formula Descripti On Behalf of Name	1099
925	DEPT  86467 Auto Value Aitkin  11-925-000-0000-6590  86467 Auto Value Aitkin	426.40 426.40	Resource Management  Grader work  1 Transact	40156838 ions	Repair & Maintenance Supplies	N
	10982 Prt Usa Inc 11- 925- 000- 0000- 6273 10982 Prt Usa Inc	6,087.50 6,087.50	Sowing trees  1 Transact	ON- 003602	Timber Improvement	N
925	DEPT Total:	6,513.90	Resource Management	2 Vendors	2 Transactions	
925 939	DEPT Total:  DEPT 6097	6,513.90 26.02 26.02	Resource Management  County Surveyor  Cell phone  1 Transacti	580683827	2 Transactions Telephone	N
	DEPT 6097 <b>Verizon Wireless</b> 11- 939- 000- 0000- 6250	26.02	County Surveyor  Cell phone	580683827		N

#### LAH1

4/28/20 11 14 Capital Project

11:52AM

# **Aitkin County**



#### Audit List for Board COMMISSIONER'S VOUCHERS ENTRIES

<b>Page</b>	26

	Vendor <u>Name</u> <u>No.</u> <u>Account/Formula</u>	Rpt Accr	Amount	Warrant Description Service Dates	Invoice # Paid On Bhf #	Account/Formula Descrip On Behalf of Name	oti 1099
949	DEPT			Courthouse Addition			
	8175 Centurylink						
	14- 949- 000- 0000- 6231		37.04	Construction trailer	313645966	Services, Labor, Contracts	N
	8175 Centurylink		37.04	1 Tran	sactions		
949	DEPT Total:		37.04	Courthouse Addition	1 Vendors	1 Transactions	
14	Fund Total:		37.04	Capital Project		1 Transactions	

# **Aitkin County**

INTEGRATED FINANCIAL SYSTEMS

4/28/20 11:52AM 19 Long Lake Conservation Co

LAH1

### Audit List for Board COMMISSIONER'S VOUCHERS ENTRIES

Page 27

521 DEPT 85003	r Name Rpt Account/Formula Accr  Aitkin County DAC		Amount	Warrant Description Service D  LLCC Administration		Invoice # Paid On Bhf #	Account/Formula Descript On Behalf of Name	i <u>1099</u>	
		19- 521- 000- 0000- 6231 Aitkin County DAC		207.00 207.00	Cleaning	1 Transaction	3/4 & 3/13 as	Services, Labor, Contracts	N
	11419	Beaudry Propane							
		19- 521- 000- 0000- 6254		197.58	Dining hall		1575900	Utilities	N
		19-521-000-0000-6254		371.93	Instructors residence		1578022	Utilities	N
	11410	19- 521- 000- 0000- 6254		282.25	Directors residence	0.00	1583368	Utilities	N
	11419	Beaudry Propane		851.76		3 Transaction	IS		
	3160	Mille Lacs Energy Coop- All	hert Lea						
	0100	19- 521- 000- 0000- 6254	Jere Dea	26.51	Directors residence		27- 13- 004- 01	Utilities	N
		19- 521- 000- 0000- 6254		848.61	Energy Center		27- 13- 005- 02	Utilities	N
		19- 521- 000- 0000- 6254		546.41	Dining hall		27- 13- 006- 01	Utilities	N
		19- 521- 000- 0000- 6254		539.47	North Star Lodge		27-13-007-03	Utilities	N
		19- 521- 000- 0000- 6254		46.52	Parking Lot		27-13-008-01	Utilities	N
		19- 521- 000- 0000- 6254		96.98	Staff Residence		27- 13- 009- 01	Utilities	N
	3160	Mille Lacs Energy Coop- All	pert Lea	2,104.50		6 Transaction	ıs		
		0. D. ID.							
	5952	St. Paul Pioneer Press		20.00	C		220400504	District D I-10 Adv December	3.7
	5052	19- 521- 000- 0000- 6230 St. Paul Pioneer Press		70.00	Summer camp ad	4 T	320409594	Printing, Publ & Adv Promotion	N
	3932	St. Paul Ploneer Press		70.00		1 Transaction	is		
	86235	The Office Shop Inc							
		19- 521- 000- 0000- 6405		9.90	Office supplies		309481-0	Office & Computer Supplies	N
	86235	The Office Shop Inc		9.90		1 Transaction	S		
521	DEPT T	otal:		3,243.16	LLCC Administration		5 Vendors	12 Transactions	
522	DEPT				LLCC Education				
999	9999000	Upward Facing Dawn LLC							
		19- 522- 000- 0000- 6820		500.00	Refund for retreat deposi-	t	1005	Refunds & Reimbursements	N
999	9999000	Upward Facing Dawn LLC		500.00		1 Transaction	S		
522	DEPT T	'otal:		500.00	LLCC Education		1 Vendors	1 Transactions	
				555.55					
523	DEPT				LLCC Food				

#### LAH1

4/28/20 11:52AM 19 Long Lake Conservation Co **Aitkin County** 



#### Audit List for Board COMMISSIONER'S VOUCHERS ENTRIES

	Vendor <u>Name</u> <u>No.</u> <u>Account/Formula</u> 5662 <u>McGregor Dairy,Inc</u>	Rpt Accr	Amount	Warrant Description Service Dates	Invoice # Paid On Bhf #	Account/Formula Descripti On Behalf of Name	<u>1099</u>
	19- 523- 000- 0000- 6418  5662 McGregor Dairy,Inc		209.09 209.09	Groceries  1 Transact	32642 ions	Groceries- Students	N
523	DEPT Total:		209.09	LLCC Food	1 Vendors	1 Transactions	
524	DEPT 4010 Rasley Oil Company			LLCC Maintenance			
	19- 524- 000- 0000- 6511 4010 Rasley Oil Company		49.53 49.53	fuel 1 Transact	LONGLAKES	Gas And Oil	N
524	DEPT Total:		49.53	LLCC Maintenance	1 Vendors	1 Transactions	
19	Fund Total:		4,001.78	Long Lake Conservation Center		15 Transactions	

#### LAH1 4/28/20 21 Parks

11:52AM

# **Aitkin County**



#### Audit List for Board COMMISSIONER'S VOUCHERS ENTRIES

		Name Account/Formula	<u>Rpt</u> <u>Accr</u>	Amount	Warrant Description Service D		Invoice # Paid On Bhf #	Account/Formula Descripti On Behalf of Name	<u>1099</u>
520	DEPT				Parks				
	188	Aitkin Sno- Drifters Snowmob 21- 520- 000- 0000- 6802	oile		GIA 3rd benchmark			Trail Grants- State	N
		Aitkin Sno- Drifters Snowmok	nile	8,176.82 8,176.82	GIA 3rd benchmark	1 Transaction	18	Tran Grants- State	IN
	100			3,170.02					
		Dependable Demolition							
		21- 520- 000- 0000- 6802		500.00	Beaver dam removal		289	Trail Grants- State	Y
	14455	Dependable Demolition		500.00		1 Transaction	1S		
	2060	Haypoint Jackpine Savages							
		21- 520- 000- 0000- 6802		13,650.19	GIA 3rd benchmark			Trail Grants- State	N
	2060	Haypoint Jackpine Savages		13,650.19		1 Transaction	as		
	3176	Mille Lacs Trails, Inc.							
		21- 520- 000- 0000- 6802		12,165.51	GIA 3rd Benchmark			Trail Grants- State	N
	3176	Mille Lacs Trails, Inc.		12,165.51		1 Transaction	ıs		
		Tamarack Sno-Flyers 21-520-000-0000-6802		47.000.77	GIA 3rd Benchmark			Trail Grants- State	N
		Tamarack Sno- Flyers		17,206.77 17,206.77	GIA STU BEIIGIIIIAIK	1 Transaction	ıs	ITan Grants-State	IN
		,		.,,		, IIIIII			
520	DEPT T	otal:		51,699.29	Parks		5 Vendors	5 Transactions	
21	Fund T	otal:		51,699.29	Parks			5 Transactions	
	Final To	otal:		212,847.11	158 Vendors	1	245 Transactions		

11:52AM

# **Aitkin County**



### Audit List for Board COMMISSIONER'S VOUCHERS ENTRIES

Recap by Fund	<u>Fund</u>	AMOUNT	<u>Name</u>		
	1	66,808.09	General Fund		
	3	67,622.18	Road & Bridge		
	5	3,487.03	Health & Human Serv	vices	
	10	12,651.78	Trust		
	11	6,539.92	Forest Development		
	14	37.04	Capital Project		
	19	4,001.78	Long Lake Conservat	ion Center	
	21	51,699.29	Parks		
	All Funds	212,847.11	Total	Approved by,	
					3 0000 00000 0000 0000 0000 0000 0000
					ing ananggata anangganggang angganggang angganggang anggangg

LAH1 5/6/20

9:28AM

# **Aitkin County**

INTEGRATED FINANCIAL SYSTEMS

Audit List for Board AUDITOR'S VOUCHERS ENTRIES

Page 1

Print List in Order By: 2

1 - Fund (Page Break by Fund) 2 - Department (Totals by Dept) Page Break By:

1 - Page Break by Fund

Contegrity

2 - Page Break by Dept

3 - Vendor Number

4 - Vendor Name

Explode Dist. Formulas N

Paid on Behalf Of Name

on Audit List?:

N

Type of Audit List:

D - Detailed Audit List

S - Condensed Audit List

Save Report Options?: N

D

# LAH1 5/6/20 9:28AM

14 Capital Project

**Aitkin County** 



### Audit List for Board AUDITOR'S VOUCHERS ENTRIES

949		r <u>Name</u> <u>Account/Formula</u>	Rpt Accr	Amount	Warrant Description Service I		Invoice # Paid On Bhf #	Account/Formula Descri On Behalf of Name	pti 1099
343		Arrowhead Consulting & Test	ing Ing		Courthouse Addition				
	11099	14- 949- 000- 0000- 6231	mg, inc.	0.707.50	Govt Center		6244	Complete Labor Contracts	N
	11900	Arrowhead Consulting & Test	ing Inc	6,787.50	Govi Center	4 T		Services, Labor, Contracts	N
	11099	Arrowneau Consulting & Test	ing, inc.	6,787.50		1 Transaction	18		
	12725	Beartooth True Value							
	13/23	14- 949- 000- 0000- 6231		54.00	Govt Center		B111425	Complete Labor Contracts	N.T
		14- 949- 000- 0000- 6231		51.98	Govt Center Govt Center		B111425 B111427	Services, Labor, Contracts	N
		14- 949- 000- 0000- 6231		23.99	Govt Center Govt Center			Services, Labor, Contracts	N
	12725	Beartooth True Value		24.99-	Govi Center	0 T	B111445	Services, Labor, Contracts	N
	13/23	beartoom True value		50.98		3 Transaction	1S		
	135/15	Contegrity Group, Inc.							
	19949	14- 949- 000- 0000- 6231		6 770 44	Govt Center		2020063	Services, Labor, Contracts	N
		14- 949- 000- 0000- 6231		6,729.44	Govt Center  Govt Center		2020064	Services, Labor, Contracts	N N
	13545	Contegrity Group, Inc.		17,941.11 24,670.55	GOVE CERTEL	2 Transaction		Services, Labor, Contracts	IN
	13343	contegrity Group, inc.		24,670.55		2 ITalisaction	15		
	10855	Culligan							
	20000	14- 949- 000- 0000- 6231		10.50	Trailer		10046092-5	Services, Labor, Contracts	N
		14- 949- 000- 0000- 6231		10.50	Break Room		10046118-8	Services, Labor, Contracts	N
	10855	Culligan		21.00	Bicuk Room	2 Transaction		Services, Labor, Contracts	14
	10000	Cimigui		21.00		2 1141134001011	1.5		
	9969	Fransen Decorating							
		14- 949- 000- 0000- 6231		29,162.91	Govt Center		Application #6	Services, Labor, Contracts	N
		Fransen Decorating		29,162.91		1 Transaction		berviets, Eustry Contracts	11
		b							
	1754	Garrison Disposal Company, In	nc						
		14- 949- 000- 0000- 6231		3,054.00	Govt Center		128609	Services, Labor, Contracts	N
	1754	Garrison Disposal Company, In	nc	3,054.00		1 Transaction	ıs		
	15071	Heater Rental Services, LLC							
		14- 949- 000- 0000- 6231		2,835.00	Govt Center		16370B	Services, Labor, Contracts	1
	15071	Heater Rental Services, LLC		2,835.00		1 Transaction	s		
	0040								
		Holden Electric Co							
		14- 949- 000- 0000- 6231		570.00	Govt Center		Application#23	Services, Labor, Contracts	N
	9216	Holden Electric Co		570.00		1 Transaction	S		
	15004	LVC (Low Voltage Contractors)	ı						
		14- 949- 000- 0000- 6231	1	440.00	Govt Center		32552	Samigae Labor Contracts	ЪT
		14 343 000-0000-0231		440.00	GOVE CEITEI		32332	Services, Labor, Contracts	N
			-	1 1 . 001	0.00107 170				

#### LAH1 5/6/20

14 Capital Project

9:28AM

**Aitkin County** 



#### Audit List for Board AUDITOR'S VOUCHERS ENTRIES

V		<u>Name</u>	<u>Rpt</u>		Warrant Description		Invoice #	Account/Formula Descrip	ti 1099
		Account/Formula	Accr	Amount	Service D		Paid On Bhf #	On Behalf of Name	
:	15004	LVC (Low Voltage Contractor	rs)	440.00		1 Transaction	S		
	14926	Masters Plumbing Heating &	Cooling LLC						
		14- 949- 000- 0000- 6231		27,473.54	Govt Center		Application#24	Services, Labor, Contracts	Y
1	14926	Masters Plumbing Heating &	Cooling LLC	27,473.54		1 Transaction	s		
	3950	Public Utilities							
		14-949-000-0000-6231		278.86	Construction Trailer		0200000513003	Services, Labor, Contracts	N
	3950	Public Utilities		278.86		1 Transaction	s		
-	15167	Tom Kraemer, INC.							
		14- 949- 000- 0000- 6231		90.00	Govt Center		956283	Services, Labor, Contracts	N
]	15167	Tom Kraemer, INC.		90.00		1 Transaction	s		
]	15292	Twin City Acoustics Inc.							
		14- 949- 000- 0000- 6231		5,129.32	Govt Center		Application #7	Services, Labor, Contracts	N
]	15292	Twin City Acoustics Inc.		5,129.32		1 Transaction	S		
	8302	Twin Ports Testing Inc							
		14- 949- 000- 0000- 6231		2,915.75	Govt Center		80863	Services, Labor, Contracts	N
	8302	Twin Ports Testing Inc		2,915.75		1 Transaction	S		
949	DEPT T	otal:		103,479.41	Courthouse Addition		14 Vendors	18 Transactions	
14	Fund To	otal:		103,479.41	Capital Project			18 Transactions	
1	Final Total:			103,479.41	14 Vendors	1	8 Transactions		

#### LAH1 5/6/20

9:28AM

# **Aitkin County**



#### Audit List for Board AUDITOR'S VOUCHERS ENTRIES

Recap by Fund	<b>Fund</b>	<b>AMOUNT</b>	<u>Name</u>		
	14	103,479.41	Capital Project		
	All Funds	103,479.41	Total	Approved by,	EXPERIENCE ENGRES ESCENT REPRESENTANTE E
					establis electric Principles describe Principle Principles Principles describe de
					ENTERIOR AND

KMR1 4/23/20

11:45AM

### **Aitkin County**



Audit List for Board MANUAL WARRANTS/VOIDS/CORRECTIO

Page 1

Print List in Order By: 1

1 - Fund (Page Break by Fund)2 - Department (Totals by Dept)3 - Vendor Number

4 - Vendor Name

Explode Dist. Formulas Y

Paid on Behalf Of Name

Type of Audit List:

on Audit List?: N

D - Detailed Audit List

S - Condensed Audit List

Save Report Options?: N

D

4/23/20 11:45AM 1 General Fund **Aitkin County** 

INTEGRATED FINANCIAL SYSTEMS

Audit List for Board MANUAL WARRANTS/VOIDS/CORRECTIO

	Vendor	Name	<u>Rpt</u>		Warrant Description	Ī	Invoice #		count/Formula Descripti	1099
	<u>No.</u>	Account/Formula	<u>Accr</u>	Amount	Service	<u>e Dates</u>	<u>Paid O</u>	n Bhf #	On Behalf of Name	
	780	Bremer Bank								
8		01- 040- 000- 0000- 5081		0.06	Mtg Reg- March			Mo	rtgage Registry- 3%	N
		07 040 000 0000 5050			03/01/2020	03/31/2020		20/	Chata Dard Torr	M
9		01- 042- 000- 0000- 5079		0.06	Deed Tax- March	02/21/2020		3%	State Deed Tax	N
	780	Bremer Bank		0.12	03/01/2020	03/31/2020 2 Transactions				
	700	DICHICI DUIK		0.12		Z Transactions				
	8410	Bremer Bank								
1		01- 044- 904- 0000- 6360		162.30	Dep Care FSA		39379597	Flex	x Plan Withdrawals	N
_		01 044 004 0000 0000			03/30/2020		20270507	rl	Dian Maladananala	N
2		01- 044- 904- 0000- 6360		835.01	Medical Care FSA		39379597	Fie	x Plan Withdrawals	N
3		01-044-904-0000-6360		1,603.18	03/30/2020 Medical Care FSA 2019		39379597	Flex	x Plan Withdrawals	N
		01 011 001 0000 0000		1,000.10	01/01/2019	12/31/2019	0001001			
<sup>=</sup> 10		01- 044- 904- 0000- 6360		1,063.27	Medical Care FSA		39388519	Flex	x Plan Withdrawals	N
					04/06/2020					
11		01- 044- 904- 0000- 6360		46.04	Dep Care FSA		39395577	Flex	x Plan Withdrawals	N
		01 044 004 0000 0000			04/13/2020		20205577	F1	Dian Mith drawning	N
12		01- 044- 904- 0000- 6360		53.70	Medical Care FSA 04/13/2020		39395577	Flex	x Plan Withdrawals	N
	8410	Bremer Bank		3,763.50	04/13/2020	6 Transactions				
	0110	The second second		5,700.00		- 1100000000000000000000000000000000000				
1 Fu	ınd Total:			3,763.62	General	Fund		2 Vendors	8 Transactions	

4/23/20 11:45AM 5 Health & Human Services

# **Aitkin County**



#### Audit List for Board MANUAL WARRANTS/VOIDS/CORRECTIO

Vendor <u>Name</u> <u>No.</u> <u>Account/Formula</u>	<u>Rpt</u> <u>Accr</u>	Amount	Warrant Description Service Dates	<u>Invoice # Account/Formula Descripti</u> 1099 Paid On Bhf # On Behalf of Name
90465 Bremer Bank, N.A. 13 05- 400- 400- 0402- 6231		190.35	2020 Estimated Qtrly MNCare Ta	Services/Labor/Contracts N
90465 Bremer Bank, N.A.		190.35	04/01/2020 06/30/2020 1 Transactions	
5 Fund Total:		190.35	Health & Human Service	s 1 Vendors 1 Transactions

KMR1 4/23/20 9 State

11:45AM

# **Aitkin County**



### Audit List for Board MANUAL WARRANTS/VOIDS/CORRECTIO

Vendor <u>Name</u> <u>No.</u> <u>Account/Formula</u>	<u>Rpt</u> <u>Accr</u>	Amount	Warrant Description Service Dates	Invoice # Ac Paid On Bhf #	count/Formula Descripti 1099 On Behalf of Name
780 Bremer Bank			D. J.E. Ward	Chris	tels Chara Of Dood Tay (070/) N
7 09- 000- 000- 0000- 2025		18,369.46	Deed Tax- March		te's Share Of Deed Tax (97%) N
6 09- 000- 000- 0000- 2026		25,608.16	03/01/2020 03/31/20 Mtg Reg- March	Stat	te Share Of Mortgage Registry (9 N
780 Bremer Bank		43,977.62	03/01/2020 03/31/20 2 Transact	-	
9 Fund Total:		43,977.62	State	1 Vendors	2 Transactions

4/23/20 11:45AM 19 Long Lake Conservation Co

# **Aitkin County**



#### Audit List for Board MANUAL WARRANTS/VOIDS/CORRECTIO

	ndor <u>Name</u> No. <u>Account/Formula</u>	<u>Rpt</u> <u>Accr</u>	Amount	Warrant Description Service		<u>Noice #</u> Acc Paid On Bhf #	ount/Formula Descripti On Behalf of Name	1099
8	410 Bremer Bank							
4	19- 522- 000- 0000- 6217		49.05	Merchant/Bambora Service	e Charg	Cred	it Card Fees	N
				03/01/2020	03/31/2020			
5	19- 522- 000- 0000- 6217		41.45	Merchant/Bambora Accou	nt Fees	Cred	it Card Fees	N
				03/01/2020	03/31/2020			
84	410 Bremer Bank		90.50		2 Transactions			
19 Fund	Total:		90.50	Long Lake	Conservation Cer	nter 1 Vendors	2 Transactions	
F	inal Total:		48,022.09	5 Vendors	13 Tra	nsactions		

#### KMR1 4/23/20

11:45AM

# **Aitkin County**



#### Audit List for Board MANUAL WARRANTS/VOIDS/CORRECTIO

Recap by Fund	<u>Fund</u>	<b>AMOUNT</b>	<u>Name</u>			
	1	3,763.62	General Fund			
	5	190.35	Health & Huma	n Services		
	9	43,977.62	State			
	19	90.50	Long Lake Conservation Center			
	All Funds	48,022.09	Total	Approved by,	- REELD EXPERISE EXPENDENCE EXPENSE EXPENSES	
					*************************************	
					THE PART OF THE PA	

KMR1 4/23/20

11:54AM

## **Aitkin County**



Audit List for Board MANUAL WARRANTS/VOIDS/CORRECTIO

Page 1

Print List in Order By: 1

1 - Fund (Page Break by Fund)

2 - Department (Totals by Dept)

3 - Vendor Number

4 - Vendor Name

Explode Dist. Formulas Y

Paid on Behalf Of Name

on Audit List?:

N D

Type of Audit List:

D - Detailed Audit List

S - Condensed Audit List

Save Report Options?: N

4/23/20 11:54AM 1 General Fund **Aitkin County** 

INTEGRATED FINANCIAL SYSTEMS

#### Audit List for Board MANUAL WARRANTS/VOIDS/CORRECTIO

Vendor <u>Name</u> <u>No.</u> <u>Accou</u>	<u>e</u> int/Formula	Rpt Accr	<u>Amount</u>	Warrant Description Service Dates	<u>Invoice #</u> <u>Paid (</u>		Formula Descripti Sehalf of Name	1099
8410 Breme	er Bank							
3 01-044	- 904- 0000- 6231		767.75	Participant Fees- April	15459095	Flex Services	s, Labor, Etc	N
1 01-044	- 904- 0000- 6360		360.84	Dep Care FSA Claims 2020	39402882	Flex Plan Wi	thdrawals	N
2 01-044	- 904- 0000- 6360		225.57	Med FSA Claims 2020	39402882	Flex Plan Wi	thdrawals	N
8410 Breme	er Bank		1,354.16	3 Transaction	ons			
1 Fund Total:			1,354.16	General Fund		1 Vendors	3 Transactions	
Final Total:			1,354.16	1 Vendors	3 Transactions			

#### KMR1 4/23/20

11:54AM

# **Aitkin County**

INTEGRATED FINANCIAL SYSTEMS

### Audit List for Board MANUAL WARRANTS/VOIDS/CORRECTIO

Recap by Fund	<u>Fund</u>	<b>AMOUNT</b>	<u>Name</u>		
	1	1,354.16	General Fund		
	All Funds	1,354.16	Total	Approved by,	

KMR1 4/23/20

11:54AM

### **Aitkin County**



Audit List for Board MANUAL WARRANTS/VOIDS/CORRECTIO Tax Refund

Page 1

Print List in Order By: 1

1 - Fund (Page Break by Fund)

2 - Department (Totals by Dept)

3 - Vendor Number

4 - Vendor Name

Explode Dist. Formulas Y

Paid on Behalf Of Name

on Audit List?: N

Type of Audit List:

D - Detailed Audit List

S - Condensed Audit List

Save Report Options?: N

D

KMR1 4/23/20 12 Agency

11:54AM

# **Aitkin County**



Audit List for Board MANUAL WARRANTS/VOIDS/CORRECTIO

	Vendor <u>Name</u> <u>No.</u> <u>Account/Formula</u>	<u>Rpt</u> <u>Accr</u>	Amount	Warrant Description Service Dates	Invoice # Acc Paid On Bhf #	count/Formula Descripti On Behalf of Name	<u>1099</u>
1	8410 Bremer Bank 12-000-000-0000-2280 8410 Bremer Bank		2,700.00 2,700.00	Refund to Winters/Official Pay 1 Transaction	-	oaid Property Taxes	N
12 F	und Total:		2,700.00	Agency	1 Vendors	1 Transactions	
	Final Total:		2,700.00	1 Vendors 1	Transactions		

#### KMR1 4/23/20

11:54AM

# **Aitkin County**

INTEGRATED FINANCIAL SYSTEMS

#### Audit List for Board MANUAL WARRANTS/VOIDS/CORRECTIO

Recap by Fund	<u>Fund</u>	<b>AMOUNT</b>	<u>Name</u>		
	12	2,700.00	Agency		
	All Funds	2,700.00	Total	Approved by,	3 15 25 15 15 15 15 15 15 15 15 15 15 15 15 15

KMR1 4/23/20 3:27PM

# Aitkin County



Audit List for Board MANUAL WARRANTS/VOIDS/CORRECTIO

Page 1

Print List in Order By: 1

1 - Fund (Page Break by Fund)2 - Department (Totals by Dept)3 - Vendor Number

4 - Vendor Name

Explode Dist. Formulas Y

Paid on Behalf Of Name on Audit List?:

N

D

Type of Audit List:

D - Detailed Audit List

S - Condensed Audit List

Save Report Options?: N

#### KMR1 4/23/20 3:27PM 1 General Fund

# **Aitkin County**



### Audit List for Board MANUAL WARRANTS/VOIDS/CORRECTIO

	Vendor <u>Name</u> <u>No. Account/Formula</u>	<u>Rpt</u> <u>Accr</u> Amour	Warrant Description t Service Dates	Invoice # Paid On Bh	Account/Formula Descripti f # On Behalf of Name	<u>1099</u>
	W	ricer rimour	<u>Scrvice Dates</u>	raid Oil Bil	1# On Bellan of Name	
39	5462 Bremer Bank (Elan ACH) 01-040-000-0000-6405	F1 0	O LIDMI to LICE Cumfogo Compostor			
5 5	01-040-000-0000-6403	51.9			Office & Computer Supplies	N
3	01-044-320-0000-0800	660.4			COVID Related Expenditures	N
46	01- 049- 000- 0000- 6402	226.5	03/20/2020			
40	01-053-000-0000-6405	226.5 39.9	± ' '		Computer Supplies & Software	N
26	01-100-196-0000-6625	103.0			Office & Computer Supplies	N
31	01-200-000-0000-6410	37.4	-		Office & Other Equipment- Recorder	
34	01-200-000-0000-6410	57.4 55.6			Clothing Allowance	N
51	01-252-000-0000-6590	156.9			Clothing Allowance	N
54	01- 252- 252- 0000- 6405	39.9	-		Repair & Maintenance Supplies	N
56	01-252-252-0000-6405	154.8			Prisoner Welfare	N
57	01-252-252-0000-6405	89.9			Prisoner Welfare	N
55	01- 253- 000- 0000- 6405	39.9	_		Prisoner Welfare	N
38	01-280-201-0000-6610	379.2	1 1			N
27	01- 053- 000- 0000- 6231	225.0	<del>-</del>	120776	Enbridge Pipeline - Equipment Services, Labor, Contracts	N
_,	01 000 000 0000 0201	223.0	04/01/2020 05/01/2020		Services, Labor, Contracts	N
35	01-044-920-0000-6800	833.3		2010366	COVID Related Expenditures	N
36	01- 044- 920- 0000- 6800	833.3	5	2010367	COVID Related Expenditures	N
37	01-044-920-0000-6800	833.3	3	2010368	COVID Related Expenditures	N
48	01-110-000-0000-6422	15.5	9	31514	Janitorial Supplies	N
52	01- 252- 000- 0000- 6405	15.5		31514	Office & Computer Supplies	N
30	01-049-000-0000-6402	34.1	O .	9572228	Computer Supplies & Software	N
41	01- 044- 920- 0000- 6800	18.9		Land	COVID Related Expenditures	N
42	01- 044- 920- 0000- 6800	21.1		Land	COVID Related Expenditures	N
43	01- 044- 920- 0000- 6800	11.9		Land	COVID Related Expenditures	N
44	01-044-920-0000-6800	44.9	* *	Land	COVID Related Expenditures	N
45	01- 044- 920- 0000- 6800	9.9	11 0 0 0	Land	COVID Related Expenditures	N
53	01- 044- 920- 0000- 6800	170.3		Maintenance	COVID Related Expenditures	N
33	01-044-920-0000-6800	600.0		Sheriff	COVID Related Expenditures	N
28	01- 053- 000- 0000- 6298	50.0		Target	Employee Recognition	N
24	01-044-920-0000-6800	667.2	1 ,	Treasurer	COVID Related Expenditures	N
25	01- 044- 920- 0000- 6800	85.8	·	Treasurer	COVID Related Expenditures	N
	5462 Bremer Bank (Elan ACH)	6,128.8	-			.,
1 Fur	nd Total:	6,128.8	General Fund	1 Ven	dors 30 Transactions	

4/23/20

2 Reserves Fund

3:27PM

# **Aitkin County**

INTEGRATED FINANCIAL SYSTEMS

Audit List for Board MANUAL WARRANTS/VOIDS/CORRECTIO

Vendor <u>Name</u> <u>No.</u> <u>Account/Formula</u>	<u>Rpt</u> <u>Accr</u>	<u>Amount</u>	Warrant Description Service Dates	Invoice # Paid On Bl		ormula Descripti 1099 half of Name
5462 Bremer Bank (Elan ACH) 02- 049- 251- 0000- 6208 5462 Bremer Bank (Elan ACH)		3,160.00 3,160.00	Stormwind LLC- Access Trng 1 Transaction	29266 as	Staff Training	Reserve Expense - IT N
2 Fund Total:		3,160.00	Reserves Fund	1 Ve	ndors	1 Transactions

# **Aitkin County**



KMR1 4/23/20 3:2 3 Road & Bridge

3:27PM

### Audit List for Board MANUAL WARRANTS/VOIDS/CORRECTIO

Vendor <u>Name</u> <u>No.</u> <u>Account/Formula</u>	<u>Rpt</u> <u>Accr</u>	Amount	Warrant Description Service Dates	Invoice # Ac Paid On Bhf #	count/Formula Descript On Behalf of Name	i <u>1099</u>
5462 Bremer Bank (Elan ACH) 29 03-301-000-0000-6400 5462 Bremer Bank (Elan ACH)		180.00 180.00	DOCUSIGN - Business Pro 1 Transaction		pplies And Materials	N
3 Fund Total:		180.00	Road & Bridge	1 Vendors	s 1 Transactions	

#### KMR1 4/23/20 3:27PM 5 Health & Human Services

# **Aitkin County**



#### Audit List for Board MANUAL WARRANTS/VOIDS/CORRECTIO

	Vendor <u>Name</u> <u>No. Account/Formula</u>	Rpt Accr Amount	Warrant Description Service Dates	<u>Invoice # Account/Formula Descripti</u> 1099 Paid On Bhf # On Behalf of Name
4.4	5462 Bremer Bank (Elan ACH) 05- 400- 000- 0000- 6801	404.00		
17	05-400-000-0000-6801	161.22	Covid- 19 Laminate film (LPHG) 03/27/2020	Disaster Services - Expenditure N
13	05-400-000-0000-6801	19.59	Covid- 19 Disp Face Masks (LPHG	Disaster Services - Expenditure N
			04/01/2020	District Services Experience 11
16	05-400-000-0000-6801	261.84	Covid- 19 Cloth Face masks (LPH	Disaster Services - Expenditure N
			04/06/2020	
19	05- 400- 000- 0000- 6801	47.04	Covid- 19 Tracphone	Disaster Services - Expenditure N
	05 400 400 0400 6400		04/08/2020	
3	05- 400- 400- 0402- 6430	88.35	DP&C Thermometer Covers	DP & C - Medical Supplies N
9	05- 400- 440- 0410- 6205	13.23	03/20/2020 Return shipping - headset (AB)	Postage N
J	05 100 110 0110 0205	13.23	03/30/2020	rostage
8	05-400-440-0410-6402	27.62	Logitech M510 Wireless Mouse (	Computer/Technology Supplies N
			03/25/2020	completely residences, supplies
10	05-400-440-0410-6450	350.88-	Plantronics Heaset (AB) return	Small Equipment: Telephones,Chair N
			04/05/2020	
20	05- 400- 440- 0410- 6450	95.11	Cell Phone Cases	Small Equipment: Telephones,Chair N
	05 400 450 0451 0001		04/08/2020	
22	05- 400- 450- 0451- 6231	3.99	Ship- HC Website	Services/Labor/Contracts N
21	05- 400- 450- 0451- 6406	10.00	04/06/2020 Ship HC Covid Bindage	Did December Delevel Co. 19
21	03-400-430-0431-0400	16.03	Ship- HC Covid Binders	PH Program Related Supplies N
20	05- 420- 600- 4800- 6450	196.18	03/30/2020 Cell Phone Cases	Small Equipment: Telephones,Chair N
20	05 120 000 1000 0150	130.16	04/08/2020	Sman Equipment. Telephones, Chair N
14	05-420-640-4800-6450	249.95	Plantronics Headset (KP) Covid	Small Equipment: Telephones,Chair N
			04/01/2020	
17	05- 420- 640- 4800- 6450	248.24	Plantronics Headset (JH)	Small Equipment: Telephones,Chair N
			04/06/2020	
18	05- 420- 640- 4800- 6450	56.11	Plantronics Switch Adap (JH)	Small Equipment: Telephones,Chair N
	0 400 500 4000 0000		04/06/2020	
1	05- 430- 700- 4800- 6208	29.00	Drug Training (BB)	Staff Development/Training N
2	05- 430- 700- 4800- 6208	20.00	03/30/2020	0.000
2	03-430-700-4800-0208	29.00	Drug Training (LC)	Staff Development/Training N
15	05- 430- 700- 4800- 6450	249.95	03/30/2020 Plantronics Headset (SN)	Small Equipment: Telephones,Chair N
. •	11 11 11 11 11 11 11 11 11 11 11 11 11	240.00	04/01/2020	oman Equipment. Telephones, Chall
20	05- 430- 700- 4800- 6450	303.18	Cell Phone Cases	Small Equipment: Telephones, Chair N
			04/08/2020	-1

4/23/20 3:27PM 5 Health & Human Services

# **Aitkin County**



#### Audit List for Board MANUAL WARRANTS/VOIDS/CORRECTIO

N
N
N
N
N
N
N
N
N
N
N
N
N

4/23/20 3:27PM 19 Long Lake Conservation Co

# **Aitkin County**



### Audit List for Board MANUAL WARRANTS/VOIDS/CORRECTIO

Vendor <u>Name</u> <u>No. Account/Formula</u>	Rpt <u>Accr</u>	Amount	Warrant Description Service Dates	<u>Invoice #</u> <u>Paid Or</u>		unt/Formula Descripti On Behalf of Name	<u>1099</u>
5462 Bremer Bank (Elan ACH) 19-521-000-0000-6230 5462 Bremer Bank (Elan ACH)		29.99 29.99	Adobe Cloud Subscription 1 Transactio	1171651216 ns	Printin	g, Publ & Adv Promotion	N
19 Fund Total:		29.99	Long Lake Conservation	on Center 1	. Vendors	1 Transactions	

KMR1 4/23/20 21 Parks

3:27PM

# **Aitkin County**

INTEGRATED FINANCIAL SYSTEMS

### Audit List for Board MANUAL WARRANTS/VOIDS/CORRECTIO

Vendor <u>Name</u> <u>No.</u> <u>Account/Formula</u>	<u>Rpt</u> <u>Accr Amount</u>	Warrant Description Service Da		count/Formula Descripti 1099 On Behalf of Name
5462 Bremer Bank (Elan ACH 21- 520- 000- 0000- 6620 5462 Bremer Bank (Elan ACH	213.73	Cabela's - Yutrax ATV Ramps	s Auto Transactions	o, Trailers, Snowmobiles N
21 Fund Total:	213.73	Parks	1 Vendors	1 Transactions
Final Total:	11,875.11	6 Vendors	65 Transactions	

#### KMR1 4/23/20

3:27PM

# **Aitkin County**



### Audit List for Board MANUAL WARRANTS/VOIDS/CORRECTIO

Recap by Fund	<b>Fund</b>	<u>AMOUNT</u>	<u>Name</u>		
	1	6,128.89	General Fund		
	2	3,160.00	<b>Reserves Fund</b>		
	3	180.00	Road & Bridge		
	5	2,162.50	Health & Human Se	ervices	
	19	29.99	Long Lake Conserv	ation Center	
	21	213.73	Parks		
	All Funds	11,875.11	Total	Approved by,	

KMR1 4/29/20 11:47AM

## **Aitkin County**



Audit List for Board MANUAL WARRANTS/VOIDS/CORRECTIO

Medical FSA

Page 1

Print List in Order By: 1

1 - Fund (Page Break by Fund)

2 - Department (Totals by Dept) 3 - Vendor Number

4 - Vendor Name

Explode Dist. Formulas Y

Paid on Behalf Of Name

on Audit List?: N

Type of Audit List: D D - Detailed Audit List

S - Condensed Audit List

Save Report Options?: N

4/29/20 11:47AM 1 General Fund **Aitkin County** 

INTEGRATED FINANCIAL SYSTEMS

Audit List for Board MANUAL WARRANTS/VOIDS/CORRECTIO

	Vendor <u>Name</u> <u>No.</u> <u>Account/Formula</u>	<u>Rpt</u> <u>Accr</u>	<u>Amount</u>	Warrant Description Service Dates	Invoice # Paid O		Formula Descripti ehalf of Name	<u>1099</u>
1	8410 Bremer Bank 01- 044- 904- 0000- 6360 8410 Bremer Bank		622.27 622.27	Med FSA Claims- 2020 1 Transact	39409859 ions	Flex Plan Wit	hdrawals	N
1 Fw	nd Total:		622.27	General Fund		l Vendors	1 Transactions	
	Final Total:		622.27	1 Vendors	1 Transactions			

#### KMR1 4/29/20

11:47AM

# **Aitkin County**



#### Audit List for Board MANUAL WARRANTS/VOIDS/CORRECTIO

Recap by Fund	<u>Fund</u>	<u>AMOUNT</u>	<u>Name</u>		
	1	622.27	General Fund		
	All Funds	622.27	Total	Approved by,	
					. The form following expensive experiences and $\boldsymbol{x}$



# **Board of County Commissioners Agenda Request**



**Requested Meeting Date:** 05/12/2020

Title of Item: Aitkin County Search & Rescue Donation

REGULAR AGENDA	Action Requested:		Direction Requested
CONSENT AGENDA	Approve/Deny Motion		Discussion Item
INFORMATION ONLY	Adopt Resolution (attach dr	aft) e copy of he	Hold Public Hearing* earing notice that was published
Submitted by: Sheriff Dan Guida		<b>Depart</b> m Sheriff's O	
Presenter (Name and Title): Sheriff Dan Guida			Estimated Time Needed:
Summary of Issue:			
The City of Hill City has made a donati	on of \$500 to the all volunteer Aitkin 0	County Sea	rch & Rescue Group.
Alternatives, Options, Effects on	Others/Comments:		
Recommended Action/Motion: Recommend accepting the donation and	d adopting the resolution.		
Financial Impact: Is there a cost associated with this What is the total cost, with tax and Is this budgeted?  Yes	•		No

### CERTIFIED COPY OF RESOLUTION OF COUNTY BOARD OF AITKIN COUNTY, MINNESOTA

ADOPTED May 12, 2020

By Commissioner: xxxx

20200512-xxx

#### Search & Rescue Donation - City of Hill City

**WHEREAS,** Aitkin County is generally authorized to accept donations of real and personal property with a 2/3 majority vote pursuant to Minnesota Statutes Section 465.03 for the benefit of its citizens.

**WHEREAS,** the following persons and entities have offered to contribute the cash amounts set forth below to the county:

City of Hill City

\$500.00

WHEREAS, the terms or conditions of the donations, if any, are as follows:

City of Hill City

Aitkin County Search & Rescue

WHEREAS, all such donations have been contributed to the county for the benefit of its citizens, as allowed by law.

**NOW THEREFORE BE IT RESOLVED,** the Aitkin County Board of Commissioners finds that it is appropriate to accept the donations offered.

Commissioner xxxx moved for adoption of the resolution and it was declared adopted upon the following vote

FIVE MEMBERS PRESENT

All Members Voting

## STATE OF MINNESOTA) COUNTY OF AITKIN)

I, Jessica Seibert, County Administrator, Aitkin County, Minnesota do hereby certify that I have compared the foregoing with the original resolution filed in the Administration Office of Aitkin County in Aitkin, Minnesota as stated in the minutes of the proceedings of said Board on the 12th day of May, 2020 and that the same is a true and correct copy of the whole thereof.

Witness my hand and seal this 12th day of May, 2020

Jessica Seibert County Administrator



## Board of County Commissioners Agenda Request



Requested Meeting Date: May 12, 2020

Title of Item: Land Dept. Timber Extension Policies

REGULAR AGENDA	Action Requested:	Direction Requested
CONSENT AGENDA	Approve/Deny Motion	Discussion Item
INFORMATION ONLY	Adopt Resolution (attach dr	aft) Hold Public Hearing* e copy of hearing notice that was published
Submitted by: Rich Courtemanche		Department: Land
Presenter (Name and Title): Rich Courtemanche - Land Commission	ner	Estimated Time Needed: 10 min
Summary of Issue: Aitkin County Land Dept. requests to cl	hange its timber sale policies:	•
1) Removing the penalty fee for applyir monies down, and 2) Granting limited authority to the Land conditions.		charging the sale holder to put additional er sale extensions for adverse weather
(see attached)		
_		
Alternatives, Options, Effects on	Others/Comments:	
Recommended Action/Motion: Recommend a motion to change the La	nd Department's timber sale extensio	n policies
Financial Impact: Is there a cost associated with this What is the total cost, with tax and is Is this budgeted?  Yes	•	No ain:

Aitkin County Land Department (ACLD) auctions timber and grants loggers three full winters to harvest the trees. For ecological reasons, frozen ground provides optimal conditions for loggers to harvest timber and prevent rutting and soil compaction. Within the last ten years, there have been several warm winters that have prevented loggers from harvesting and they have had to request timber extensions. In addition, tight markets and declining prices are making it difficult for local loggers to make a living. ACLD would like to change its policies regarding first extensions on timber permits.

#### Currently:

One-year extension <u>penalty fee</u>: \$20.00 or 10% of uncut balance, as determined from the County Land Office sale record, whichever is greater.

#### Proposed:

One-year extension: \$20.00 or 10% of uncut balance to be applied to the timber sale balance, as determined from the County Land Office sale record, whichever is greater.

This change would remove the penalty fee and not financially penalize the logger. The result would be that the Forfeited Tax Sale (FTS) Trust would receive 10% in the current year and ACLD would extend the permit but the logger would not receive a permanent penalty beyond ACLD holding their funds for an additional year.

#### The County Board grants authority:

The Land Commissioner, with sufficient evidence as determined by the Land Department, may grant second extensions to timber permits if adverse weather conditions have prevented harvest. As a condition, the timber sale and the performance bond are paid in full; no penalty fee. The Land Commissioner may grant up to an additional two years to cut the sale.



## Board of County Commissioners Agenda Request



**Requested Meeting Date:** 5-12-20

Title of Item: Equipment Purchase - Mechanic Service Vehicle								
✓ REGULAR AGENDA	Action Requested:		Direction Requested					
CONSENT AGENDA	Approve/Deny Motion		Discussion Item					
INFORMATION ONLY  Adopt Resolution (attach draft)  *provide copy of hearing notice that was								
Submitted by: John Welle		<b>Departm</b> Highway De						
Presenter (Name and Title): John Welle, Aitkin County Engineer			Estimated Time Needed: 10 minutes					
Summary of Issue: Unit 465, which is a mechanic's service with a replacement cost of \$58,000. Quality Truck Chassis: 1) Ford F550 - Aitkin Motor Company, (2) International CV515 - North Central Issue Service Body with Hoist and Air Company, (3) Knapheide 6132DLR-30J service both Equipment, Moorhead, MN - \$45,966 (2) Eagle Pro 2244 service body, Tiger 3 Equipment, Richmond, MN - \$52,835 (2) The total purchase price of the Ford F5 (2) Liftmoor crane and Vanair compressor (2)	uotes for a replacement vehicle were Aitkin, MN - \$48,965 International, St. Cloud, MN - \$54,650 essor: dy, Liftmoor 3612x9-15 crane, Vanair 3 3216E crane, Vanair Pro 35 compress 5 50 from Aitkin Motor Company and pr from Berts Truck Equipment is \$94,93	obtained as  Pro 35 com  sor - Renega  urchase of k 31. With es	s follows:  Apressor - Berts Truck  Ade Truck  Chapheide service body with timated auction value of Unit					
465 at \$25,000, total purchase cost after the budgeted amount is due to the additional costs than the gasoline engine. This incombined \$11,040 below the budgeted	er sale of Unit #465 is estimated at \$6 tional cost of the diesel engine, which creased cost is offset by other capital	9,931. The will last lon	increased \$11,931 cost over ger and have lower operation					
Alternatives, Options, Effects on	Others/Comments:							
Recommended Action/Motion: Recommend authorization by motion to:1)purchase Ford F550 chassis from Aitkin Motor Company, Aitkin, MN for \$48,965, 2)purchase installed service body with hoist and air compressor from Berts Truck Equipment, Moorhead, MN for \$45,966, 3)authorization to sell Unit #465 through an online auction.								
Financial Impact: Is there a cost associated with this with the total cost, with tax and solvent is the total cost, with tax and solvent is this budgeted?  Statistical Impact: What is the total cost, with tax and solvent is the total cost, with tax and solvent is the total cost, with tax and solvent is the total cost.	shipping? \$ 94,931 plus applicable No Please Expl		lo					



## Board of County Commissioners Agenda Request



Requested Meeting Date: 5-12-20

Title of Ite	em: Award Contract No. 20204		
✓ REGULAR AGENDA	Action Requested:	Direction Requeste	∋d
CONSENT AGENDA	Approve/Deny Motion	Discussion Item	
INFORMATION ONLY	Adopt Resolution (attach dr. *provide	aft) Hold Public Hearing copy of hearing notice that was p	
Submitted by: John Welle		<b>Department:</b> Highway Department	
Presenter (Name and Title): John Welle, Aitkin County Engineer		Estimated Time N 10 minutes	eeded:
Summary of Issue: Bids were opened on Monday, May 4, of 3.2 miles of CSAH 3 from TH 65 to 3.4 As shown on the attached abstract of I Brainerd, LLC, Brainerd, MN submittin estimated at \$3,627,383.20, the low bi	3.2 miles west.  Dids, four bids were received, with Anc g the low bid in the amount of \$3,608,	erson Brothers Construction Com 544.44. With the cost of this contr	pany of
Alternatives, Options, Effects or	Others/Comments:		
Recommended Action/Motion: Recommend award of project to Anders	son Brothers Construction Company o	f Brainerd, LLC by attached resolเ	ution.
Financial Impact: Is there a cost associated with this What is the total cost, with tax and Is this budgeted?  Yes			

#### **Aitkin County Contract Bid Abstract**

Project Name: CSAH 3 Widening and Bituminous Pavement

Project No.: SAP 001-603-018

Bid Opening: Contract No.: 5/4/2020 at 2:00 PM

20204

ne No.				Engineers Estimate		Anderson Brothers Construction Company of Brainerd LLC - Brainerd, MN		Gladen Construction - Laporte, MN		KGM - Angora, MN		J.R. Ferche, Inc - Rice, MN	
	ltem	Units	Quantity	Unit Price	Total Price	Unit Price	Total Price	Unit Price	Total Price	Unit Price	Total Price	Unit Price	Total Price
1	2021.501 MOBILIZATION	LS	1	\$110,000.00	\$110,000.00	\$80,000,00	\$80,000.00	\$55,000.00	\$55,000.00	\$184,000.00	£404 000 00	A 45 000 00	
2	2051.501 MAINT & RESTORATION OF HAUL ROADS	LS	1	\$1,000.00	\$1,000.00		\$1.00		OF THE STATE OF TH		\$184,000.00 \$1,400.00		\$145,000.0
3	2102.503 PAVEMENT MARKING REMOVAL	LF	1925	\$1.00			\$1,925.00		4.000.00				\$15,000.0
4	2104.502 SALVAGE SIGN	EACH	103	\$30.00			\$4,532.00		\$4,635.00				\$4,235.0
5	2104.503 SAWING BIT PAVEMENT (FULL DEPTH)	LF	183	\$3.00		-	\$640.50		\$915.00		\$4,326.00		
. 6	2104.503 REMOVE PIPE CULVERTS	LF	1564	\$12.00			\$17,204.00	-	\$42,228.00			\$5.00	
7	2104.503 REMOVE CURB & GUTTER	LF	16	\$15.00	The state of the s		\$176.00		\$160.00	\$4.50	\$15,640.00	\$10.00	
8	2104.503 REMOVE GUARDRAIL-PLATE BEAM	L F	588	\$4.00			\$2,763.60		\$2,646.00		\$72.00 \$2,616.60		
9	2104.504 REMOVE BITUMINOUS PAVEMENT	S Y	2111	\$3.50			\$10,555.00		\$7,388.50		\$7,810.70	\$7.00	
		LS	1	\$5,000.00	\$5,000.00		\$8,300.00		\$2,500.00		\$4,300.00	\$4.00	
11	2105.504 GEOTEXTILE FABRIC TYPE 5	SY	18173	\$2.00	\$36,346.00	\$1.90	\$34,528.70	The second second	\$44,523.85		\$4,300.00	\$20,000.00	
12	2105.507 COMMON EXCAVATION (P)	CY	91338	\$6.25	The second second second second		\$529,760.40		\$602,830.80	\$6.05		\$2.65	
13	2105.507 MUCK EXCAVATION (LV)	CY.	1021	\$12.00			\$7,351.20	\$12.00	\$12,252.00		\$552,594.90	\$6.10	
14	2105.507 GRANULAR BORROW MOD 7% (EV)	CY	30742	\$11.00		\$9.15	\$281,289.30	\$11.90	\$365,829.80	\$15.35	\$15,621.30	\$10.00	\$10,210.0
15	2105.507 SELECT GRANULAR BORROW (LV)	CY	944	\$18.00	\$16,992.00	\$22.00	\$20,768.00	\$18.00	\$16,992.00	Twin the Personal Print	\$471,889.70	\$16.85	
16	2105.603 OBLITERATE OLD ROADWAY	LF	2510	\$5.00	\$12,550.00	\$22.00	\$55,220.00	\$7.50	\$18,825.00	\$21.00	\$19,824.00	\$24.00	-
17	2118.507 AGGREGATE SURFACING (LV), CLASS 5	CY	1298	\$25.00	\$32,450.00	\$25.50	\$33,099.00	\$21.00	\$27,258.00	-	\$5,898.50	\$29.00	30.0000.0000.000
		CY	1655	\$28.00	\$46,340.00	\$52.00	\$86,060.00	\$30.00	\$49,650.00		\$41,795.60	\$23.00	\$29,854.0
	1010A10000 0110A1 10470000000000000000000000000000000000	TON	2474	\$17.00	\$42,058.00	\$21.00	\$51,954.00	\$15.00	\$37,110.00	\$31.60	\$52,298.00	\$33.00	\$54,615.0
20	2211.507 AGGREGATE BASE (CV) CLASS 5	CY	25466	\$23,50		\$27.25	\$693,948.50	\$21.00	\$534,786.00	\$17.00	\$42,058.00	\$16.00	\$39,584.0
21	2215.504 FULL DEPTH RECLAMATION	5 Y	52130	\$1.30		\$0.65	\$33,884.50	\$3.78		\$18.15	\$462,207.90	\$22.00	\$560,252.0
	POTATION AND SERVICE AND SERVI	SY	46305	\$1.50	\$69,457.50	\$1.00	\$46,305.00	\$1.00	\$197,051.40		\$115,728.60	\$3.92	\$204,349.6
	the second secon	S Y	170	\$180.00	\$30,600.00	\$105.00	\$17,850.00	\$1.00	\$46,305.00	\$1.05	\$48,620.25	\$1.15	
24	The state of the s	GAL	3057	\$2.00	\$6,114.00	\$2.25	\$6,878.25	\$2.10	\$17,000.00	\$131.00	\$22,270.00	\$125.00	\$21,250.0
		TON	15641	\$55.00	\$860,255.00	\$53.35	\$834,447.35	\$55.00	\$6,419.70	\$2.45	\$7,489.65	\$2.30	\$7,031.1
		CY	179	\$45.00	\$8,055.00	\$61.00	\$10,919.00	-	\$860,255.00	\$52.00	\$813,332.00	\$61.50	\$961,921.5
		EACH	34	\$175.00	\$5,950.00	\$185.00		\$55.00	\$9,845.00	\$45.00	\$8,055.00	\$55.00	\$9,845.0
		EACH	1	\$750.00	\$750.00	\$825.00	\$6,290.00 \$825.00	\$157.00 \$682.00	\$5,338.00 \$682.00	\$240.00 \$865.00	\$8,160.00	\$200.00 \$1,100.00	\$6,800.0 \$1,100.0

	Project: SAP 001-603-018 - Widening and Bituminous Pavement . .25 Mi W of CR 62 to TH 65			Engineers Esti	mate	Anderson Bro Construction Brainerd LLC		Gladen Consi Laporte, MN		KGM - Angora, MN		J.R. Ferche, Inc - Rice, MN	
ine No.	Item		Quantity		Total Price	AND DESCRIPTION OF THE PERSON NAMED IN COLUMN	Total Price	Unit Price	Total Price	Unit Price	Total Price	Unit Price	Total Price
29	2501.502 24" RC PIPE APRON	EACH	5	\$900.00	\$4,500.00	\$995.00	\$4,975.00	\$832.00	\$4,160.00	\$970.00	\$4,850.00	\$1,350.00	\$6,750.0
30	2501.502 30" RC PIPE APRON	EACH	4	\$1,400.00	\$5,600.00	\$1,325.00	\$5,300.00	\$1,055.00	\$4,220.00	\$1,260.00	\$5,040.00	\$1,500.00	\$6,000.0
31	2501.502 22" SPAN RC PIPE-ARCH APRON	EACH	3	\$950.00	\$2,850.00	\$995.00	\$2,985.00	\$761.00	\$2,283.00	\$905.00	\$2,715.00	\$1,200.00	\$3,600.0
32	2501.502 28" SPAN RC PIPE-ARCH APRON	EACH	4	\$1,050.00	\$4,200.00	\$1,100.00	\$4,400.00	\$895.00	\$3,580.00	\$985.00	\$3,940.00	\$1,400.00	
33	2501.502 18" GS SAFETY APRON	EACH	34	\$350.00	\$11,900.00	\$205.00	\$6,970.00	\$333.60	\$11,342.40	\$255.00	\$8,670.00		
34	2501.502 30" GS SAFETY APRON	EACH	4	\$750.00	\$3,000.00	\$1,080.00	\$4,320.00	\$1,678.00	\$6,712.00	\$865.00	\$3,460.00	\$925.00	The state of the s
35		Ú.F	798	\$32.00	\$25,536.00	\$27.50	\$21,945.00	\$57.50	\$45,885.00		\$31,920.00		
36	2501.503 18" CS PIPE CULVERT	LF	800	\$40.00	\$32,000.00	\$33.00	\$26,400.00	\$61.50	\$49,200.00	\$44.00	-		
37	2501.503 30" CS PIPE CULVERT	ĹF.	124	\$65.00	\$8,060.00	\$61.00	\$7,564.00	\$73.16	\$9,071.84	The second second	\$8,184,00		
38	2501.503 28" SPAN RC PIPE-ARCH CULV CL IIA	L F	124	\$180.00	\$22,320.00	\$195.00	\$24,180.00	\$146.00	\$18,104.00	\$145.00			
39	2501.503 24" RC PIPE CULVERT DES 3006	LF	144	\$100.00	\$14,400.00	\$115.00	\$16,560.00	\$97.50	\$14,040.00	\$91.00	\$13,104.00		
40	2501.503 30" RC PIPE CULVERT DES 3006	LF	72	\$120.00	\$8,640.00	\$175.00	\$12,600.00	\$123.00	\$8,856.00	\$118.00	\$8,496.00		
41	2501.503 30" RC PIPE CULVERT DES 3006 CL III	LF	112	\$130.00	\$14,560.00	\$195.00	\$21,840.00	\$123.00	\$13,776.00		\$13,216.00	The second second second	The second second
42	2502.502 4" PRECAST CONCRETE HEADWALL	EACH	10	\$150.00	\$1,500.00	\$275.00	\$2,750.00	\$262.00	\$2,620.00		\$3,400.00		
43	2502.503 4" PERF PE PIPE DRAIN	LF	5505	\$10.00	\$55,050.00	\$12.15	\$66,885.75				\$41,012.25		
44	2503.503 22" SPAN RC PIPE-ARCH SEWER CL IIA	LF	142	\$110.00	\$15,620.00	\$125.00		\$125.00	\$17,750.00	\$115.00	\$16,330.00		
45	2503.503 18" RC PIPE SEWER DES 3006	LF	801	\$75.00	\$60,075.00	\$72.00	\$57,672.00	\$56.70		\$67.00	\$53,667.00		
46	2503.503 24" RC PIPE SEWER DES 3006	LF	510	\$100.00	\$51,000.00	\$94.00	\$47,940.00	\$68.60	\$34,986.00				
47	2506.502 CONST DRAINAGE STRUCTURE DES 48-4020	EACH	7	\$2,500.00	\$17,500.00	\$2,450.00		\$3,037.00	\$21,259.00	\$2,725.00	\$19,075.00		
48	2506.602 ADJUST FRAME & RING CASTING	EACH	2	\$400.00	\$800.00	\$1,100.00	\$2,200.00	\$425.00	\$850.00	\$250.00	\$500.00		
49	2511.507 RANDOM RIPRAP CLASS III	CY	123	\$80.00	\$9,840.00	\$85.00	\$10,455.00	\$105.00	\$12,915.00	\$64.00	\$7,872.00		
50	2531.503 CONCRETE CURB & GUTTER DESIGN 5524	LF	4937	\$25.00	\$123,425.00	\$23.00		\$22.00	\$108,614.00	\$30.00	\$148,110.00		V
51	2540.602 MAIL BOX SUPPORT	EACH	27	\$130.00	\$3,510.00	\$115.00	\$3,105.00	\$150.00	\$4,050.00	\$170.00	\$4,590.00		
52	2545.501 LIGHTING SYSTEM	کا	1	\$5,000.00	\$5,000.00	\$9,000.00	\$9,000.00	\$17,500.00	\$17,500.00	\$10,000.00	\$10,000.00		\$19,000.0
53	2554.502 END TREATMENT-TANGENT TERMINAL	EACH	4	\$2,500.00	\$10,000.00		\$14,600.00	\$3,500.00	\$14,000.00	\$3,465.00	\$13,860.00		
54	2554.503 TRAFFIC BARRIER DESIGN SPECIAL	LF	100	\$100.00	\$10,000.00	\$94.00	\$9,400.00	\$85.00	\$8,500.00	\$89.00	\$8,900.00	-	
55	2554.503 TRAFFIC BARRIER DESIGN B8338	LF	350	\$30.00	\$10,500.00	\$25.50	\$8,925.00	\$25.00	\$8,750.00	\$24.00	\$8,400.00		
56	2563.601 TRAFFIC CONTROL	LS	1	\$15,000.00	\$15,000.00	\$12,500.00	\$12,500.00		\$12,000.00	\$9,450.00	\$9,450.00		The second second
57	2564.518 SIGN PANELS TYPE C	SF	464	\$42.00	\$19,488.00	\$61.00	\$28,304.00	\$60.00	\$27,840.00	\$57.75	\$26,796.00		
		EACH	22	\$110.00	\$2,420.00	\$225.00	\$4,950.00	\$210.00	\$4,620.00		\$4,620.00		
59	2573.502 STORM DRAIN INLET PROTECTION	EACH	9	\$180.00	\$1,620.00	\$110.00	\$990.00	\$160.00	\$1,440.00	\$180.00	\$1,620.00		
60	2573.503 SILT FENCE, TYPE HI	LF	10910	\$3.00	\$32,730.00	\$2.20		\$2.10	\$22,911.00	\$3.05	\$33,275.50		
		LB	12355	\$0.80	\$9,884.00	\$0.75		\$0.75	\$9,266,25	\$1.05	\$12,972.75		7-07-010
		SY	5829	\$2.00	\$11,658.00	\$1.65		\$1.60	\$9,326.40	\$2.00	\$12,972.75		The state of the s
		ACRE	35.3	\$300.00	\$10,590.00	\$330.00	\$11,649.00	\$300.00	\$10,590.00	\$200.00	\$7,060.00		
	ACCUPATION OF THE PROPERTY OF	ACRE	35.3	\$120.00	\$4,236.00	\$165.00	\$5,824.50	\$150.00	\$5,295.00	\$41.00	\$1,447.30		

	Project: SAP 001-603-018 - Widening and Bituminous Pavement - .25 Mi W of CR 62 to TH 65			Engineers Estir		Anderson Br Construction Brainerd LLC	Company of	Gladen Cons Laporte, MN		KGM - Angora,	MN	J.R. Ferche, Inc	c - Rice, MN
Line No.		Units	Quantity	Unit Price	Total Price	Unit Price	Total Price	Unit Price	Total Price	Unit Price	Total Price	Unit Price	Total Price
		LB	2083	\$4.25	\$8,852.75	\$4.25	\$8,852.75						
		TON	71	\$190.00	\$13,490.00	\$275.00						-	The second second
67	2575.523 RAPID STABILIZATION METHOD 3	MGAL	88.5	\$425.00	\$37,612.50	\$330.00							
68	2580.503 INTERIM PAVEMENT MARKING	L F	45346	\$0.20	\$9,069.20	\$0.19							
	2582.503 4" SOLID LINE MULTI COMP	ÚF -	53091	\$0.25	\$13,272,75								
70	2582.503 4" BROKEN LINE MULTI COMP	LF	1390	\$0.25	\$347.50							The state of the s	
	Totals for Project SAP 001-603-018	_			\$3,627,383.20		\$3,608,544.44		\$3,704,847.97		42 202 224 00		
	% of Estimate for Project SAP 001-603-018				40/02//303/20		-0.52%	-	2.14%		\$3,707,724.92 2.21%		\$4,126,484.20
	Totals for Contract 20204												
					\$3,627,383.20		\$3,608,544.44		\$3,704,847.97		\$3,707,724.92		\$4,126,484.2
	% of Estimate for Contract 20204						-0.52%	1	2.14%		2.21%		13.769

I hereby certify that this is appeared reproduction of bids received.

Certified By:

\_\_ License No. <u>2434</u>0

#### CERTIFIED COPY OF RESOLUTION OF COUNTY BOARD OF AITKIN COUNTY, MINNESOTA

ADOPTED May 12, 2020

By Commissioner: xxxx

20200512-xxx

#### **Award Contract No. 20204**

WHEREAS, Contract No. 20204 is for construction of S.A.P 001-603-018, and

WHEREAS, sealed bids were opened for this project at 2:00 p.m. on Monday, May 4, 2020 with a total of four bids received, and

WHEREAS, Anderson Brothers Construction Company of Brainerd LLC, Brainerd, MN was the lowest responsible bidder in the amount of \$3,608,544.44.

**THEREFORE, BE IT RESOLVED**, that Anderson Brothers Construction Company of Brainerd LLC is awarded Contract No. 20204.

**BE IT FURTHER RESOLVED**, that the chairperson of the Aitkin County Board and the Aitkin County Administrator are hereby authorized and directed to enter into a contract on behalf of Aitkin County with said low bidder upon presentation of proper contract documents.

Commissioner xxxx moved for adoption of the resolution and it was declared adopted upon the following vote

FIVE MEMBERS PRESENT

All Members Voting

STATE OF MINNESOTA) COUNTY OF AITKIN)

I, Jessica Seibert, County Administrator, Aitkin County, Minnesota do hereby certify that I have compared the foregoing with the original resolution filed in the Administration Office of Aitkin County in Aitkin, Minnesota as stated in the minutes of the proceedings of said Board on the 12th day of May, 2020 and that the same is a true and correct copy of the whole thereof.

Witness my hand and seal this 12th day of May, 2020

Jessica Seibert County Administrator



# **Board of County Commissioners Agenda Request**



Requested Meeting Date: May 12, 2020

Title of Item: Engineering Services – Mille Lacs East ATV Trail									
✓ REGULAR AGENDA	Action Requested:	Direction Requested							
CONSENT AGENDA	✓ Approve/Deny Motion	Discussion Item							
INFORMATION ONLY	Adopt Resolution (attach draft) Hold Public Hearin *provide copy of hearing notice that was p								
Submitted by: Ross Wagner		Department: Economic Development & Forest Ind							
Presenter (Name and Title): Ross Wagner, Economic Development	& Forest Industry Coordinator	Estimated Time Needed: 20 Minutes							
Summary of Issue:  Aitkin County has advertised for Engineering services for the Mille Lacs East ATV Trail project. Services are for the project scoping, project design, project bidding and project construction. Eight requests for proposals were sent out and 4 were received. Proposals were received from; Benchmark Engineering, Mountain Iron, MN, SEH, Inc, St. Cloud, MN, Widseth, Baxter, MN and WSB, St. Cloud, MN. An engineer selection committee made up of Commissioners Bill Pratt, Laurie Westerlund along with Jessica Seibert, Rich Courtemanche, Chris Johnson and myself have reviewed them.  Ultimately, the committee narrowed the choices to Benchmark Engineering and Widseth and after a WebEx interview of the two firms, have made the recommendation to retain Widseth for the Mille Lacs East ATV Trail project. The choice was not a easy one to make, all firms demonstrated experience with ATV Trails, wetland mitigation, archeological findings and similar issues we are sure to encounter. Attached are the proposals received and an analysis of the top three firms proposals.  Also attached is the estimated project costs from Widseth. The range of estimates is given for "General Conditions". Due to the many unknowns, such as finding a suitable route from Malmo to Glen and Wealthwood. The first step in the process needs to be for scoping. This step will identify route and route alternatives and will shed light on if extra services are needed. Such as bridge design, easement or right-of-way purchase, or, down the road, a complete new alignment needed based on findings from environmental or other findings. We will be receiving a contract for Scoping services from Widseth.									
Alternatives, Options, Effects or Local match, State of MN paperwork is		1.							
Recommended Action/Motion: Hire Widseth for Engineering services, Mille Lacs East ATV Trail, enter into a contract for project scoping.									
Financial Impact: Is there a cost associated with this What is the total cost, with tax and Is this budgeted?  Yes	•	No							

## **Benchmark Engineering**

#### **Prior Experience with ATV Trails;**

Voyageur Country ATV, 2019, 2020. Northern Traxx 2011, 2016. Voyaguer Country ATV Master Plan.

#### **Experience with Environmental, Arch;**

Yes

#### Scope of work with timelines;

Engineering Design, right of way acquisition, environmental review, spring summer 2020. Trail alignment, permitting, right of way finalized & ready for construction 2021.

#### Est Cost Breakdown by scope;

Initial site visits and project scope meetings (6 meetings assumed) \$ 6,000.00 Field surveying (10 field days assumed) \$ 14,500.00 Environmental permitting \$ 10,000.00 Engineering design \$ 35,000.00 Project management (10 pay requests assumed) \$ 8,000.00 Construction observation (6 site visits assumed) \$ 6,000.00 Construction staking (10 field days assumed) \$ 14,500.00 Total Estimated Cost \$ 94,000.00

#### References;

9 Cities, Northern Traxx ATV Club, 2 ISD's, IRRRB, 5 mining Companies.

#### Qualifications of Staff;

Yes

#### References;

Benchmark Engineering, Chris Ismil, IRRRB and Larry Folstad, Northern TRAXX ATV Club.

#### My questions;

 What projects or events have you worked with Benchmark Engineering on and were any of them Trail and or ATV Trail related.

My experience with Benchmark has been with sewer, water and other municipal projects and an Economic Development project.

 What were your general impressions of Benchmark, i.e., were they prompt, on budget, collaborative and professional, or not?

They are the most honest and professional firm I have worked with in my years with the agency. They truly work for the client. They were very positive to work with, I liked the size of the firm and how cooperative they were.

 Do feel that they were helpful in moving the project ahead with a good understanding of your project goals and expectations, how so?

Yes, they have always been forward thinking and looking ahead on the projects I worked with them.

Would you recommend Benchmark for the Mille Lacs East ATV Connector Trail?

I would recommend them for the ATV Trail based on my experience with other projects, however, I have not worked with them on any trail projects. Only in their role as City Engineers and other municipal projects.

Any additional comments or observations?
 Just the above remarks.

 What projects or events have you worked with Benchmark Engineering on and were any of them Trail and or ATV Trail related.

I have worked with Benchmark on 3 different trail projects, 2 ATV – Hibbing Chisholm extension, Chisholm ATV Trail and the Mesabi Bike Trail. As a Director of Public Works, I have worked with Benchmark on other projects as well. I feel that Benchmark has sort of made ATV Trails and other trails as their niche. Another project was regional planning for the ATV trails in the larger area looking for future connections and trails. They were very timely and are hands down the best trail engineering firm I am aware of.

• What were your general impressions of Benchmark, i.e., were they prompt, on budget, collaborative and professional, or not?

They are very professional, topnotch in my book. We have used then on a project to clean up another firms mess. On items such as change orders or contract extensions, they are always very professional and keep us up to date and informed. I like the size of the firm and that they are very responsive.

• Do feel that they were helpful in moving the project ahead with a good understanding of your project goals and expectations, how so?

Yes, they are very hands on and spent many hours in the woods and were very observant. They were more like a partner with us and just did many of the little things to help us along.

Would you recommend Benchmark for the Mille Lacs East ATV Connector Trail?

Yes, absolutely, as a Public Works Director, I have worked with many engineering firms over the years and still do on wastewater treatment and similar projects that Benchmark doesn't specialize in. I will use Benchmark on any project I can. They are a small firm with good expertise and have a personal hometown attitude that you feel like you are dealing with a local firm and not a corporation.

Any additional comments or observations?

I have worked with Benchmark on different projects for over 10 years, many of the same people and I have always received consistently good service at a fair price.

### SEH, Inc

#### **Prior Experience with ATV Trails;**

Voyaguer Country ATV Trail Bridge Design. Taconite ATV Trail Wetland Delineation & Route Planning.

#### **Experience with Environmental, Arch;**

Yes

#### Scope of work with timelines;

Step 1, Establish Preliminary Trail Alignment. Step 2, Environmental Documents and Right of Way. Step 3, Final Design & Aquatic Resource Permitting. Step 4, Bidding Documents and Bids. Step 5, Construction Oversight. SHE provided great detail of process and deliverable for each step. No timelines.

#### Est Cost Breakdown by scope;

Establish a Preliminary Alignment (\$36,800)
Environmental documents and right of way (ROW) needed (\$45,000 - \$75,000)
Complete the design and permitting (\$50,000 - \$80,000).
Bidding Documents (\$15,000 - \$25,000)
Construction Oversight (TBD)
Total estimated cost of this Scope of Work is \$145,800 - \$216,800

#### References:

Conrad Kragness, ACHD, Nick Wognum, Trail Prospectors Alliance, Ron Potter ATVAM.

#### Qualifications of Staff;

Yes

#### References;

SEH Inc. Nick Wognum, Trail Prospectors Alliance and Conrad Kragness, Aitkin County Highway Dept.

 What projects or events have you worked with SEH, Inc. on and were any of them Trail and or ATV Trail related.

Through the Prospector Alliance I have worked with SEH for our \$3.4 million construction project which is broken down into six phases. I have also worked with SEH on the state Taconite Trail through a joint powers agreement with the Town of Morse where I am the clerk. This is a \$1.1 million project where SEH provided all of the environmental review including permitting.

• What were your general impressions of SEH, Inc., i.e., were they prompt, on budget, collaborative and professional, or not?

I have found SEH to be a very professional company throughout. From our direct Point of Contact to office staff, engineers and wetlands experts we couldn't have asked for a better firm to work with on our projects. Our only mistake was not hiring them to do our initial wetland permitting that dragged on for over three years by a different company. We ended up hiring SEH to assist that company with completing the work.

• Do feel that they were helpful in moving the project ahead with a good understanding of your project goals and expectations, how so?

We have had constant communication with SEH on our overall project including future phases where the company has assisted us in identifying future connections and the best way to not only complete them but also how to fund them. They have expertise in working with funding agencies that has opened doors for us to find construction dollars along the way.

Would you recommend SEH, Inc. for the Mille Lacs East ATV Connector Trail?

I would highly recommend SEH, Inc. for the Mille Lacs East ATV Connector Trail. SEH has also been working with an ATV trail system north of us through the Voyageur ATV Club.

Any additional comments or observations?

With any professional service, much of the impression a firm makes is through the people who represent the company to the customers. Our experience is SEH has qualified, professional people who work for them. They are available to help make a project go and find ways to do so. That's as much as we could ask for.

The main person I've worked with from SEH, Inc., is Joel Asp and I've been very happy with the service provided.

- What projects or events have you worked with SEH, Inc. on and were any of them Trail and or ATV Trail related.
  - a) I have had SEH, Inc. conduct two Wetland Delineations for me. In 2013 on CSAH No. 3 between Palisade & TH No. 65 in Shamrock Township and in 2019 on CSAH No. 27 between TH No. 27 in Beaver Township and Lawler.
  - b) SEH, Inc. is currently in the process of conducting Asbestos and Regulated Materials Surveys for me on six bridges that will be replaced throughout Aitkin County. The results will be used in MPCA Demolition Notifications.
  - c) The CSAH No. 3 project has an ATV trail that was and will be included in the projects (SAP 001-603-017 & SAP 001-603-018). However, the SEH work only included wetland delineation on the above reference linear projects.
- What were your general impressions of SEH, Inc., i.e., were they prompt, on budget, collaborative and professional, or not?
  - d) My general impression of SEH, Inc. is as a well respected full service engineering/consulting firm.
  - e) All of my interaction with SEH staff was handled professionally, any questions I had were answered in a timely manner and reports were delivered on time and within budget.
  - f) After report delivery any errors or inconsistence found during my review were corrected at no additional charge.
- Do feel that they were helpful in moving the project ahead with a good understanding of your project goals and expectations, how so?
  - g) Regarding the Wetland Delineations, on both projects, SEH met with personnel from Aitkin County (Becky Sovde) and the Corps of Engineers to concur with their wetland findings. Any discrepancies were corrected before the report was delivered.

- h) The Wetland Replacement Reports were valuable supporting documentation in gaining Wetland Permit approvals by the Corp of Engineers and wetland replacement authorizations by BWSR.
- Would you recommend SEH, Inc. for the Mille Lacs East ATV Connector Trail?
  - i) Based on my experience with SEH, Inc., I would give them a favorable recommendation.
- Any additional comments or observations?
  - j) I have used other engineering/consulting firms to conduct Wetland Delineations and I will only use SEH to conduct future Wetland Delineations for me.

### Widseth, (formerly Widseth Smith Nolting)

#### Prior Experience with ATV Trails;

**Emily to Blind Lake ATV Connector Trail** 

#### **Experience with Environmental, Arch;**

Yes

#### Scope of work with timelines;

Kickoff Meeting, April 2020; On-site review w/ Co April - May 2020; Preliminary layout April - June 2020; Wetland Deliniation, Arch/Hist, April - July 2020; EAW April - July 2020; DNR/DOT permits April - Sept 2020; Public Input Mtgs June and August 2020; Project Design July - September 202; Porject Bidding October 2020; Construction TBD.

#### Est Cost Breakdown by scope;

Survey and GIS Services Estimated \$25,000 to \$30,000 Environmental Services Estimated \$30,000 to \$35,000 Civil Services Estimated \$25,000 to \$28,000 Total estimate; \$80,000 - \$93,000

#### References:

Tom Strack, Crow Wing Co., Perry May, Over the Hills ATV Club, Meredith Warmuth, Cuyuna Lake Mountain Bike Club, 5 County/Municipal Engineer/Public Works including John Welle.

#### Qualifications of Staff;

Yes

#### References;

<u>Widseth Smith Nolting (WSN)</u> Perry May, Over the Hills ATV Club and John Welle, Aitkin County Highway Department.

What projects or events have you worked with WSN. on and were any of them Trail and or ATV Trail related.

The Emily Blind Lake ATV Trail required a SWPPP (Storm Water Protection Plan Permit) for the construction of the ATV trail. Crow Wing County advised me to use WSN to fill out the needed documents to apply for the permit. We (myself and Tom Strack from CWC) held an initial meeting on the project scope at WSN, and CWC shared GIS files of the trail alignment. After the meeting the next step was for WSN to provide a proposal for the application Proposal consisted of labor hours, schedule of completion, and final application documents. After acceptance of the proposal, my club issued them a purchase order for the work.

What were your general impressions of WSN, i.e., were they prompt, on budget, collaborative and professional, or not?

Very professional and collaborative. The proposal numbers were a little late (2 weeks) beyond request date. WSN just hired a new Civil Engineer and assigned him to the trail project. The new Engineer asked many good questions, but did not have first-hand experience constructing a recreational trail through the woods and across wetlands. Tom and I spent a good amount of the first meeting describing Grant-In-Aid minimum requirement details, and also details such as a puncheon boardwalk to cross a wetland.

- Do feel that they were helpful in moving the project ahead with a good understanding of your project goals and expectations, how so? Yes, the new Engineer was familiar with the SWPPP application process. What he lacked in trail construction understanding, he knew what was needed for the permitting process. The final SWPPP documents were over and above what both Tom and I felt was needed. We underestimated this process by 1/2 of the final costs. I cannot complain about the final documents and permits, but felt if WSN knew a little more about recreational trails, we may not have had to do so much due diligence on the paperwork for application -or maybe I should have known more about the work needed for the SWPPP process
- Would you recommend WSN for the Mille Lacs East ATV Connector Trail?

Yes. - I have no complaints about the interaction with WSN or the level of professionalism they put into the task. I was a little bit taken back on the cost of a SWPPP permit and documents needed. I think WSN is a fine Engineering firm, but feel their cost will be on the premium side of other proposals. The final SWPPP documents were 2-weeks late also. It did not deter our overall project schedule. Final documents were all electronically shared.

Any additional comments or observations?

WSN is currently working on a design /feasibility for a bridge over Sand Creek in the Mississippi Northwoods ATV Trail area for a possible new multi-use trail in Crow Wing County. The County is leading that effort, using ATV dedicated account funds. Ryan Simonson is leading that effort. The WSN accounting department was willing to work with us to invoice for work completed, so that this could be submitted within the Grant period. One of the questions you may want to ask WSN is their knowledge of State of MN Grant-In-Aid ATV Trail design and if they have ever attended a OHV Trails workshop. This area was weak when I met with them.

What projects or events have you worked with WSN. on and were any of them Trail and or ATV Trail related.

• We've worked with WSN on many projects over the years. We typically have them do all of our hydraulic analysis for culvert sizing, they design about half of our bridge structures, they've done a few preliminary topographic surveys for our road reconstruction projects, performed wetland delineations on numerous projects, and designed municipal streets projects in Aitkin and Palisade. We utilized their architectural staff for one of our shop buildings and they are currently working on our office renovation/expansion project. They were also involved with the bridge substructure design for the paved bike trail over the Ripple River on the south end of Aitkin behind the motel.

What were your general impressions of WSN, i.e., were they prompt, on budget, collaborative and professional, or not?

They are better than most consultants when it comes to schedules and budgets and are very
collaborative and professional to work with. They are one of my favorite consultants to work
with, if not the favorite, as they, unlike many consultants are down-to-earth, good to work with,
and not nearly as driven by corporate profit as many of the larger consulting firms.

Do feel that they were helpful in moving the project ahead with a good understanding of your project goals and expectations, how so?

 On all of the projects we have worked with them on, which numbers probably over twenty or even thirty, they've always been helpful in moving the project forward with a clear understanding of the project and the related goals, budget, etc.

Would you recommend WSN for the Mille Lacs East ATV Connector Trail?

• I would highly recommend WSN, now just Widseth, for this project. They are a unique combination of a consulting firm that is large enough to have all the necessary services under their own roof, yet small enough to provide that local friendly service that isn't driven by a larger corporate structure.



CIVIL AND ENVIRONMENTAL ENGINEERING • PLANNING MINING • LAND SURVEYING • LAND DATA BASE MAPPING

8878 Main Street • P.O. Box 261 Mt. Iron, MN 55768-0261 tel: 218-735-8914 • fax: 218-735-8923 email: info@bm-eng.com

March 3, 2020

Aitkin County Government Center ATTN: Ross Wagner 307 2<sup>nd</sup> Street NW #316 Aitkin, MN 56431

Re: RFP for Professional Engineering Services for the Mille Lacs East ATV Trail Extension Project

Dear Mr. Wagner;

Benchmark Engineering, Inc. is pleased to provide a professional services proposal to Aitkin County for the Mille Lacs East ATV Trail Extension Project. Benchmark has worked on several ATV projects and has completed environmental permitting, engineering design, surveying, and project management. With our team's technical and professional experience in surveying, design, and project management, we feel that we are especially qualified for this project.

We understand that Aitkin County has received \$1.5 million in bonding to connect to the Northwoods ATV Trail System. We understand that the project will include scoping, design, bidding, and construction observation services and will also likely require environmental permitting and right-of-way permissions. Engineering and environmental fees may vary depending on the project. Benchmark Engineering would be happy to assist in any or all of the above tasks for Aitkin County to complete this project.

Due to property ownership and environmental considerations, project timelines may vary significantly. Benchmark Engineering would plan to meet with the county and stakeholders as soon as possible to discuss possible issues and project scope priorities. We would anticipate engineering design, right-of-way acquisition, and environmental review to begin spring and summer of 2020. Based on previous project experience, we anticipate the trail alignment, permitting, and right-of-way to be finalized and ready for construction by summer of 2021.

After an initial meeting, Benchmark Engineering would request to visit the trails with a county representative or stakeholder in order to become familiar with the project. After that, we would begin environmental and right-of-way work. We would assume to visit the site a few more times throughout the project as well as attending a couple of public meetings. Benchmark Engineering would also provide construction observation and staking services as needed during construction.

Attached, please find our statement of qualifications, including project experience and hourly rates. If any additional information is needed, please contact Jeremy Schwarze or me.

Thank you for your consideration, and please do not hesitate to contact our office with any questions.

Sincerely,

Benchmark Engineering, Inc.

Alan J. Johnson, P.E.

President



» Providing Engineering & Surveying Services since 1993 «

Alan Johnson, President

8878 Main Street • P.O. Box 261 • Mountain Iron, MN 55768 (218) 735-8914 • Fax (218) 735-8923 www.bm-eng.com





Statement of Qualifications

## **Table of Contents**

- Company Introduction
- Recreational Project Experience
- Professional Staff
- Hourly Rate Sheet
- Professional References



**Statement of Qualifications** 

## **Company Introduction**

**Benchmark Engineering, Inc.** is an independent, locally owned engineering firm located in Mountain Iron, Minnesota, established in 1993.

Benchmark Engineering and its parent firms have over 40 years of experience, offering professional services to its clients throughout Northern Minnesota. These services include Civil and Environmental Engineering, Land Surveying, Subdivision and Land Planning, Mining, and Land Database Design and Development. Our goal is to meet our client's needs through resourceful and practical solutions, supported by a continued commitment to service.

Our Mountain Iron, Minnesota office provides a professional, knowledgeable staff of 15 full time team members for all aspects of your project - from design to project closeout.

#### **Civil Engineering and Environmental Services**

Benchmark Engineering, Inc. provides Professional Civil Engineering services and environmental permitting assistance to public and private clients. Our broad scope of services include:

- Preliminary and Final Design
- Project Memoranda
- Project Planning
- Construction and Project Management
- · Attendance at Public Meetings
- Recreational Facilities
- MPCA Stormwater Permitting
- Wetland Permitting Assistance



Statement of Qualifications

## **Company Introduction**

#### **Land Surveying Services**

Benchmark Engineering, Inc. offers a variety of land surveying services to public and private landowners, municipalities and mining companies. Our field survey personnel utilize the latest Trimble GPS and Robotic Total Station equipment to gather the necessary field information in the most efficient and cost-effective manner. Benchmark's technicians use the latest computer-aided drafting and design (CAD) systems and ArcGIS Database Information Management software for all phases of our civil engineering and land surveying work. These systems interface with our electronic data collection system to create a completely integrated design for planning and construction. Benchmark Engineering's land surveying services include:

- Construction Staking
- Boundary & Topographic Surveys
- Platting & Subdivision Planning
- Land Database Information Systems
- Remonumentation of Townships

- Property Surveying
- Property Descriptions and Easements
- ALTA Surveys
- GPS Surveys
- Large Tract/Section Breakdown



Statement of Qualifications

## **Company Introduction**

#### **Project Team Approach**

In some cases our clients may request services, such as electrical engineering, architecture, or mechanical engineering, that are not a specialty of our firm. In these cases we work with the client to determine the best fit and team with the appropriate firm. Over the years, we have successfully teamed with a variety of firms when these services have been required.

#### **Funding**

Benchmark Engineering, Inc. is able to assist our clients in acquiring funds from numerous sources. These funding sources include: Iron Range Resources, USDA-Rural Development, Dept. of Commerce, Dept. of Employment and Economic Development (DEED), Army Corps of Engineers Section 569 and St. Louis County Community Development Block Grant (CDBG) funding. We have also secured Petrofund reimbursement and Clean Water and Drinking Water Revolving Fund loans through the Minnesota Public Facilities Authority.



Statement of Qualifications

## **Recreational Projects**

**Benchmark Engineering, Inc.** has provided engineering and land surveying services to several cities and recreational organizations for the design and construction of motorized and non-motorized trails. Organizations include the Northern Traxx ATV Club, Trail Hawks Snowmobile Club, Voyageur Country ATV, and the St. Louis and Lake Counties Regional Railroad Authority (Mesabi Trail).

#### **Mesabi Trail Projects**



Mesabi Trail Bridge over Wynne Lake

- Embarrass to Wahlsten Road 8 miles (2020 construction)
- Eagles Nest Town Hall to Camp Lake Road 3 miles (completed 2017)
- Giants Ridge to Highway 135 5 miles, including a bridge over Wynne Lake (completed 2012)
- Over the years, Benchmark has been involved with over 44 miles of the Mesabi Trail

#### **ATV Trail Projects**

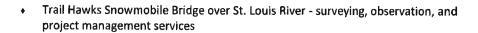


ATV Trail Bridge over the Vermilion River

- Voyageur Country ATV Vermillion Falls Picnic Area to Crane Lake Resort Community 5.5 miles (2020 construction)
- Voyageur Country ATV Forest Rd 601 to Kabustasa Rd 4.5 miles, including a bridge over the Vermillion River (completed 2019)
- Northern Traxx ATV Highway 5 Bar & Grill to Shannon Lake Road 5 miles (completed 2016)
- Northern Traxx ATV Chisholm to Highway 5 Bar & Grill 10 miles (completed 2011)

#### Other Projects

- Voyageur Country ATV Master Plan Development (formatted for Greater Minnesota Re gional Parks and Trails Commission)
- Mountain Iron Multi-Use Trail from Downtown to South Grove 1 mile



- Ironworld Discovery Center Trail Paving Project
- Mesabi Station Trailhead Facility Site Design



Snowmobile Bridge over the St. Louis River



**Professional Staff** 



# Alan Johnson, P.E. President, Professional Engineer

**Education** 

Bachelor of Science Civil Engineering Minnesota State University, 2005 Alan Johnson began working in the fields of surveying, construction staking and engineering in 2003. Alan joined Benchmark Engineering, Inc. in 2007 and purchased in December 2017 to become Owner/President. Alan is the City Engineer for local municipalities, and is responsible for preparing plans and specifications, project management tasks, and completing cost estimates and feasibility studies. Alan also has worked as an on-site Project Representative for a wide variety of municipal projects and private development projects.

#### Licenses / Certificates

Professional Engineer Minnesota Reg. No. 48185

MNDOT Design of Construction SWPPP

Bituminous Street 1 & 2

MSHA

eRailSafe

### Project Experience

**CSAH / MSAH Projects:** 

♦ Itasca County

CASH - 16 & 82, Keewatin 2015

Plans and Specifications:

Keewatin, MN

Aurora, MN
 2019 Watermain Imrovements

Eveleth, MN 700 Block Jackson St. Sanitary Sewer Improvements

2016 Street Improvements
Douglas Court Improvements

Building Demolitions
Problast Site Expansion

◆ Mountain Iron, MN South Grove Tennis Court Reconstruction

Mt. Iron Drive Reconstruct

Woodland Estate's Street Improvements

Nichols Pond Decommissioning

Virginia, MN Parkview School addition

Natural Harvest Site Expansion Washke Site Improvements

**Project Management:** 

Eveleth, MN
 700 Block Jackson St. Sanitary Sewer Improvement

2016 Street Improvements

♦ Mountain Iron, MN Downtown Storm Sewer

Wastewater Treatment Plant Aeration Improvements

Mt. Iron Drive Improvements 2019 Sanitary Sewer Improvements

♦ Keewatin, MN Problast Expansion

#### Storm Water/Detention Ponds:

Buhl, MN 2014 Ziegler Site Drainage Ponds

Aurora & Orr, MN
 Mt. Iron, MN
 2013 & 2014 Assisted Living Facility Ponds
 2013 Rock Ridge Regional Detention Pond

Woodland Estate's Development



**Professional Staff** 



# Jeremy Schwarze, P.E. Project Engineer

Jeremy has worked in the fields of both civil and mining engineering, surveying, and construction management since 2011. He joined Benchmark in 2015 and currently works on design, permitting, and project management tasks. He serves local municipalities as City Engineer and assists clients with a wide variety of site development and recreational projects.

#### **Education**

Bachelor of Science Civil Engineering University of Minnesota Duluth, 2012

#### Licenses / Certificates

Professional Engineer Minnesota Reg. No. 55498

> MnDOT Design of Construction SWPPP

> > eRailSafe

### **Project Experience**

#### **Recreational Design Projects:**

- ♦ 2019 (in progress) Voyageur Country ATV Vermilion Falls Rd to Crane Lake Trail Improvements
- ♦ 2019 Mesabi Trail Embarrass to Wahlsten Road Segment
- ♦ 2019 Voyageur Country ATV Forest Rd 601 to Kabustasa Rd Trail Improvements
- 2018 Voyageur Country ATV Environmental Permitting and Master Plan Development
- ♦ 2016 Mesabi Trail Eagles Nest Town Hall to Camp Lake Road Segment (State Aid)
- ♦ 2016 Mountain Iron Downtown to South Grove Bike Trail
- ♦ 2016 Northern Traxx ATV Connors Rd to Shannon Lake Rd Trail Improvements (Chisholm)

#### **Municipal Projects:**

- ♦ 2019 Eveleth Water Tower Improvements
- ♦ 2019 Eveleth Jackson Street 300 Block Improvements
- ♦ 2018 Eveleth Alley Improvements
- ♦ 2018 Downtown Mountain Iron Sanitary Sewer CIP Improvements

#### Site Design and Development:

- ♦ 2018 Iron Range Tykes Learning Center Site Development (Mt. Iron)
- ♦ 2018 Eveleth-Virginia Airport Infrastructure and Site Development
- ♦ 2017 Mountain Iron New High School Site Development & Storm Water Pond Design
- ♦ 2017 Short Stop Gas Station Site Development & Storm Water Pond Design (Buhl)
- 2016 Rock Ridge Retail Center Site Development (Mtn. Iron)



**Professional Staff** 

# Anthony Palcich, P.L.S. Land Surveyor



Tony joined Benchmark Engineering in January 2019 with 12 years of land surveying experience. He is experienced in a variety of survey projects, including boundary, topographic, Remonumentation; and construction. He is responsible for survey project management on a daily basis.

#### **Education**

Bachelor of Science Land Surveying St Cloud State University, 2010

Associate of Arts, Civil Engineering Technology Lake Superior College, 2008

#### **Licenses / Certificates**

Professional Land Surveyor Minnesota Reg. No. 53737

eRailSafe

MSHA


MSPS member

## **Project Experience**

- NRCS Conservation easement for Mears Tract in Section 14-163-46 Kittson County, Minnesota. This project consisted of record research section corner recovery, placement of property monuments, drafting of Certificate of Survey and Location of Government Corner Certificates.
- NRCS Conservation easement for Storm Tract in Section 35-160-45, Kittson County, Minnesota. This project consisted of record research section corner recovery, placement of property monuments, drafting of Certificate of Survey and location of Government Corner Certificates.
- ◆ Township Remonumentation, Polk County, MN, 2010-2018
  - Remonument all township corners, including corner searches record research and Corner Certificates.
- ♦ Township Corner Remonumentation, Polk County, MN, 2012
  - Remonument corners every 3 miles, including corner searched and record research, and Corner Certificates
- Highway Remonumentation, Lake of the Woods County, MN, 2018
  - Remonument corners on selected county roads, including corner searches, record research, and Corner Certificates
- Highway Remonumentation, Polk County, MN, 2010-2018
  - Remonument corners on select county roads
- Highway Remonumentation, Pennington County, MN, 2015
   -Remonument corners on select county roads
- ♦ US Forest Service, 2019
  - Retracement and Remonumentation of 13 sections
- ♦ Teck America, St. Louis County, 2019
  - Retracement and remonumentation of 5 sections
- Corner certificates, property descriptions and easements, Construction Staking



**Professional Staff** 



#### **Education**

Associate of Arts -Civil Engineering Rochester Community College, 1976

AutoCAD Course Hibbing Community College, 1990

#### Licenses / Certificates

Licensed Land Surveyor Minnesota Reg. No. 19792

#### **Affiliations**

Minnesota Society of Professional Surveyors

Arrowhead Chapter of Land Surveyors

National Institute for Civil Engineering Technology

# Rodney Flannigan, P.L.S. Professional Land Surveyor

Rodney Flannigan has been working in the areas of engineering and land surveying since 1976. In June 1993, Rodney purchased all records and equipment from John Baker Engineering to become president and owner of Benchmark Engineering, Inc. In 2017, he sold Benchmark Engineering to Alan Johnson and continues to assist the company.

Rodney is responsible for land surveying projects. Rodney provides cost estimates, land surveying quotes, designs and develops Land Information Systems and all tasks associated with the land surveys.

### **Project Experience**

#### **Land Surveying:**

- Corner Certificates, Property Descriptions and Easements
- Property, Boundary and Topography Surveys, and Subdivision Platting
- Construction Staking
- Common Interest Communities, Condominium & Subdivision Planning
- GPS Surveying, Government Corner Remonumentation
- Land Data Base Information Systems
- Forest Service Project 2018 -19
   Retracement and Remonumentation of 13 sections
- Saint Louis County Remonumentation Project

#### **Engineering:**

- Site Designs for Commercial Development Sites
- Municipal Turn back Projects in Hibbing, Virginia and Chisholm, MN
- Design and Staking for:

Keewatin Main Street
Babbitt Business District
Marble Business District
Mountain Iron Park Ridge Development
Mountain Iron Energy Park Development
Mountain Iron Laurentian Energy Park
Mesabi Nugget Facility and Mining Development



**Professional Staff** 



# Jeremy Aho Civil Designer/Technician

Jeremy is a Senior Civil Designer and has been with Benchmark Engineering since 1995. Jeremy is responsible for engineering designs, processing field crew data, survey management and providing technical assistance to office staff. He has completed advanced computer hardware and software training and is responsible for maintaining the CAD standards within Benchmark Engineering. Jeremy is well-versed in Autocad, Civil3D, and ArcGIS programs.

#### **Education**

Associate of Applied Science Computer Aided Drafting & Design Hibbing Community College 1995

#### Licenses / Certificates

Autodesk Civil 3D Fundamentals

FAA Licensed Drone Pilot

eRailSafe

### **Project Experience**

#### **Mining Projects:**

Mesabi Nugget Railroad and Access Road Designs
 Northshore Mining Pellet Pile Volumes
 United Taconite Yard inventory volumes
 Essar Steel Mine Access Road Design & Tailings Pipeline Design

#### **Roadway Design Projects:**

♦ Minnesota Power Access Roadway to Taconite Ridge
 ♦ USS-Minntac Access Road & County Road 102 Realignment (State Aid)

#### **State Aid & County Projects:**

Virginia, MN

2nd Avenue/9th Street Turnback
9th Avenue West
Chisholm, MN
Main Street Turnback
Eveleth, MN
Lincoln, Monroe, Douglas Streets

#### **Residential Developments:**

Mountain Iron, MN Unity Addition Phase I & II
 Hibbing, MN Mesabi Woods Development

#### **Commercial Developments:**

 ♦ Virginia, MN
 ♦ Mountain Iron, MN
 Park Ridge Commercial Development Laurentian Clinic Site

#### **Recreational Trails:**

Mesabi Trail Segments including:

- ♦ Hibbing to Buhl
- Nashwauk to Pengilly
- ◆ Giant's Ridge to Hwy 135 (State Aid)



**Professional Staff** 



# Alex Troumbly Design Engineer

Alex has worked in the fields of civil engineering and surveying. Alex joined Benchmark Engineering in the summer of 2015 as an Intern. After graduating from the University of Minnesota Duluth in 2017, he was hired as a Design Engineer, with duties including design and inspection on civil engineering projects. He has also assisted as a Mine Engineer and Survey Crew Chief.

#### **Education**

Bachelor of Science Civil Engineering University of Minnesota Duluth, 2017

#### Licenses / Certificates

**MSHA** 

eRailSafe

#### **Affiliations**

Member of the Sons of the American Legion

## **Project Experience**

#### Design Engineer projects:

- ♦ 2019 Keewatin Force main
- ♦ Hibbing Taconite Mine Engineering Office to help perform mining operations.
- ♦ Jackson Street Improvements, Eveleth
- Unity Drive Water Improvements
- ♦ Aurora Watermain Inspection
- McKinley Utility Improvements

#### Survey Crew Chief for major construction projects:

- Duluth Road Construction Central Entrance to Michigan Street
- ♦ Two Harbors Road Construction Hwy 61
- Hibbing Airport Construction
- CN Railroad staking and monitoring
- ♦ 2019 Forest Service Remonumentation
- Bathymetric Surveying
- Mesabi East School Staking



**Professional Staff** 



# Joshua McDonnell Land Surveyor-in-Training

Josh has worked in the fields of surveying and construction staking since 2003, and joined Benchmark Engineering in 2018. He has experience surveying using GPS and Total Station, construction staking, drone flight-processing with Pix4D software, AutoCAD and model building.

#### **Education**

AAS in Civil Engineering Lake Superior College 2004

Bachelors Degree in Land Survey/ GIS Mapping St. Cloud University 2006

#### <u>Licenses \ Certificates</u>

Minnesota LSIT

eRailSafe

MNDOT
Aggregate Production
&
Grading & Base Level 1 & 2

MSHA

### **Project Experience**

- US Forest Service retracement and remonumentation of 13 sections
- ◆ Teck American Property Survey of 5 sections in Saint Louis County
- ♦ Flood Plain surveys
- ♦ Hibbing Airport Parking Lot Expansion
- ♦ Hibbing Airport Taxiway expansion 2018-19
- 2019 Eveleth Airport Improvements
- ♦ Ely Airport Parking lot and apron 2018-19
- Gravel Pit drone flights and volume calculations
- ♦ Boundary & property surveys
- ♦ CN Railroad construction staking and monitoring
- ♦ Mesabi East School staking
- ♦ Mine Pellet Audits
- ♦ Bathymetric Surveys
- Polymet Control, drone survey



**Professional Staff** 



## Lauren Buffetta Design Engineer

Lauren joined Benchmark Engineering in the fall of 2019 as a Design Engineer. Her duties include design and drafting on civil engineering projects, cost estimates, and client meetings.

#### **Education**

Bachelor of Science Civil Engineering Florida State University 2007

## **Project Experience**

#### Design Engineer projects:

- ♦ 2019 Keewatin Force main
- Municipal maps Utilities, Waterwater Treatment Plants, Zoning
- Cost estimates Road reconstruction, Sanitary and Stormwater improvements, Trails
- Client meetings

#### Licenses / Certificates

El, Florida



**Professional Staff** 

## **Technical Staff**

In addition to the aforementioned professionals, Benchmark Engineering, Inc. has a substantial, experienced and well-versed technical staff. These employees provide a vast array of knowledge and field experience in various aspects of civil engineering and survey design.

- ♦ Robert Ruuhela Surveying Crew Chief, Mining Operations, FAA Licensed Drone Pilot Benchmark Engineering since 2007; Industry experience since 1990
- Kyle Flannigan , Surveying Crew Chief, Mining Operations, CST Level III Construction FAA Licensed Drone Pilot Benchmark Engineering since 2006
- ◆ Bjorn Twite Survey Crew Technician, Mining Operations, CST Level III Construction FAA Licensed Drone Pilot Benchmark Engineering since 2013
- ◆ Tim Gray Survey Crew Technician, Mining Operations, FAA Licensed Drone Pilot Benchmark Engineering since 2018
- Walter Skahl Surveying Crew Chief, FAA Licensed Drone Pilot Benchmark Engineering since 2000
- Aaron Troumbly Survey Crew Technician, FAA Licensed Drone Pilot Benchmark Engineering since 2018
- Mckenzie Schreffler Survey Crew Technician, FAA Licensed Drone Pilot Benchmark Engineering since 2019

#### **ZUZU MOURLY KATE SNEET**

ENGINEERING FEES		
Professional Engineer	125.00	
Design Engineer	100.00	
Project Management	95.00	
Senior Design Engineering Technician	95.00	
CAD Technician	85.00	
On-Site Project Representative	70.00	
SURVEYING FEES		
Professional Land Surveyor	110.00	
Land Surveyor in Training	95.00	
Senior Design Surveying Technician	95.00	
CAD Technician	85.00	
Drone Pilot (No Survey Equipment)	95.00	
1 Person Survey Crew	110.00	(OT) 125.00
2 Person Survey	145.00	(OT) 175.00
2 Person with Drone/2 GPS/Bathymetry	155.00	
3 Person Survey	165.00	(OT) 210.00
PREVAILING WAGE		
1 Person Survey Crew	125.00	(OT) 140.00
2 Person Survey Crew	165.00	(OT) 200.00
3 Person Survey Crew	220.00	(OT) 250.00
PREVAILING WAGE/HH		
1 Person Survey Crew	130.00	(OT) 145.00
2 Person Survey Crew	185.00	(OT) 215.00
3 Person Survey Crew	230.00	(OT) 270.00
OTHER FEES		
Utility Locator - Standard	80.00	
Utility Locator – w/GPS	110.00	
•		

#### **OUTSIDE SERVICES – Including:**

**Direct Cost** 

Soils & Material Testing

**Wetland Delineations** 

**Outside Consulting Fees for Acquisition of Alternative Funding** 

### The following items will be at no charge

- Assistance with cost estimates & grant applications for various funding sources, such as: UDSA, IRRRB, CDBG, ARDC, DNR, DEED, ACOE, MNDOT, State & Federal Trail Grants
- > Project Administration

Project Related Meetings, Including:

Mileage

o City Council

> Clerical

o Planning & Zoning

> Telephone

o Public Hearings

> Total Station & GPS Equipment

o HRA

<sup>\*\*</sup>Rates valid January 1 through December 31, 2020\*\*



Statement of Qualifications

## **Professional References**

#### **City of Aurora**

Wayne Thuringer 16 West 2nd Ave Aurora, MN 55705 218-229-2231

#### City of Ely

Harold Langowski 209 E Chapman Street Ely, MN 55731 218-365-3224

#### City of Eveleth

Jerry Rosati 413 Pierce Street Eveleth, MN 55734 218-744-4329

#### City of Keewatin

Bill King PO Box 190 Keewatin, MN 55753 218-778-6517

#### City of McKinley

Tony Nygaard PO Box 2088 McKinley, MN 55741 218-749-5313

#### City of Mountain Iron

Craig Wainio 8586 Enterprise Drive South Mountain Iron, MN 55768 218-748-7570

#### City of Orr

Cheri Carter 4429 Highway 53 Orr, MN 55771 218-757-3288

#### City of Taconite

Mike Troumbly PO Box 137 Taconite, MN 55768 218-245-1831

#### City of Virginia

Britt See-Benes 327 - 1st Street South Virginia, MN 55792 218-748-7500

#### **Regional Rail Authority**

Bob Manzoline 111 Station 44 Road Eveleth, MN 55734 218-744-2653

#### **Northern Traxx ATV Club**

Larry Folstad 3730 Mayfair Ave Hibbing, MN 55746 218-969-6789

## Mountain Iron-Buhl School District 712

5529 Emerald Ave Mt. Iron, MN 55768 218-735-8271

#### **Independent School District 706**

Robert Judnick 411 5th Avenue South Virginia, MN 55792 218-749-5437

#### **IRRRB**

Chris Ismil 4261 Hwy 535 Eveleth, MN 55734 218-274-7000

#### **Hibbing Taconite Company**

Chris Winter PO Box 589 Hibbing, MN 55746 218-262-5953

#### **Arcelor Mittal Minorca**

Steve Mekkes PO Box 1 Virginia, MN 55792 218-749-5910

#### **United Taconite**

Perri Fiorini PO Box 180 Eveleth, MN 55734 218-744-7815

#### **Northshore Mining**

Chris Tokvam 10 Outer Drive Siilver Bay, MN 55614 218-226-6002

#### **US Steel - Minntac**

Rob Wilmunen PO Box 417 Mountain Iron, MN 55768 218-749-7553

## **ATV Project Summary:**

## Voyageur Country ATV Vermilion Falls Road to Crane Lake Trail Improvements

- Project Cost: \$506,238.30
- Funding/Sponsor: IRRRB Regional Trails Grant and DNR Federal Recreational Trails Program Grant/St. Louis County
- Project Description: 5.6 miles of trail improvements, including wetland and stormwater permitting, culverts, aggregate fill, and a 256' long by 12' wide elevated timber boardwalk
- Benchmark assisted with environmental permitting, trail design, and project management

## Voyageur Country ATV Forest Road 601 to Kabustasa Road Trail Improvements

- Project Cost: \$1,260,360.00
- Funding/Sponsor: IRRRB Regional Trails Grant/City of Ely
- Project Description: 4.5 miles of trail improvements, including culverts, aggregate fill, and a 185' long by 12' wide prefabricated steel truss bridge over the Vermilion River; also included wetland, stormwater, and DNR public waters permitting
- · Benchmark assisted with environmental permitting, trail design, and project management

### Northern Traxx ATV Connors Road to Shannon Lake Road Trail Improvements

- Project Cost: \$122,764.00
- Funding/Sponsor: DNR Federal Recreational Trails Program Grant/City of Chisholm
- Project Description: 3 miles of trail improvements, including wetland and stormwater permitting, culverts, aggregate fill, and on-ground boardwalks
- Benchmark assisted with environmental permitting, trail design, and project management

### Northern Traxx ATV Chisholm to Connors Road Trail Improvements

- Project Cost: \$170,518.04
- Project Description: 11 miles of trail improvements, including wetland and stormwater permitting, culverts, and aggregate fill
- Benchmark assisted with environmental permitting, trail design, and project management

### Mesabi Trail: Eagles Nest Town Hall to Camp Lake Road

- Project Cost: \$1,051,354.60
- Project Description: 3.1 miles of paved multi-use trail, including wetland permitting, fencing, culverts, aggregate base, bituminous pavement, and one kiosk
- Benchmark assisted with all aspects of the project, including design, permitting, bidding, construction staking, and full-time observation

See attached bid tabs of recent projects to see common trail items and costs.

For more details, please contact us.



#### SLCPW **Project Bid Abstract**

CP 0000-438737 - Vermilion
Project Name: Falls Rd to Gold Coast Rd ATV Contract No.:

Trail
Client: Department
Bid Opening: 08/29/2019 10:00 AM
Contract No.:

Trail
St. Louis County Public Works
Department
Owner: CP 0000-438737
Saint Louis County Co

Saint Louis County Public Works Department - Virginia

		0000-438737 - CP 0000-438737 - Vermilion Falls Rd to Gold Coast Rd ATV Trail			George Bouga Co.	alis and Sons	Meyer Contr	acting Inc.	Utility System	ns of America
Line No.			Units	Quantity	Unit Price	Total Price	Unit Price	Total Price	Unit Price	Total Price
BASE BI		Terrorian control of the control of								1
	2021.501	MOBILIZATION	LUMP SUM	1	\$128,000.00	\$128,000.00	\$61,281.98	\$61,281,98	\$75,000,00	\$75,000.0
2	2101.501	CLEARING & GRUBBING	LUMP SUM	1	\$1,500.00	\$1,500.00				
	2104.503	REMOVE PIPE CULVERTS	LIN FT	86			ACCESS AND MANAGEMENT	A		
1	2104.601	REMOVE MISCELLANEOUS STRUCTURES	LUMP SUM	1	\$1,500.00					3,3,3,5,5
5	2105.504	GEOTEXTILE FABRIC TYPE 5	SQ YD	3350	\$1.65	7.77g.3.3.3.3.3.3.3.3.				
3	2105.601	SITE GRADING	LUMP SUM	1	\$6,250.00					
7	2105.603	CONSTRUCT DRAINAGE DITCH	LIN FT	900	\$18.00					
3	2118.507	AGGREGATE SURFACING (CV) CLASS SPECIAL	CUYD	970	\$59.00	\$57,230.00		\$109,610.00	\$45.00	
9	2403.603	the comment of the co	LIN FT	256.5	\$580.00			\$217,512.00		
10	2411.507		CUYD	80	\$26.00			\$10,400.00	\$1,100.00 \$45.00	
11	2452.602	Name and the second sec	EACH	2	\$3,200.00	Section Annual A				
2	2452.602	UNITED OF A STATE OF A	EACH	34	\$583.00	\$19,822.00	CONTRACTOR OF STREET		\$6,500.00	
3	2452,603		LIN FT	393.2	\$44.00	\$17,300.80	\$35.00			100000000000000000000000000000000000000
4	2501.502		EACH	18		\$5,580.00		4.00		
5	2501.502		EACH	2	\$341.00	\$682.00	\$753.50		\$400.00	\$7,200.0
6	2501.503		LIN FT	180	\$47.00	\$8,460.00			\$575.00	1.000
7	2501.503	a land	LIN FT	20	\$52.00	\$1,040.00				\$9,000.0
8	2511.507		CUYD	150	\$64.00	\$9,600.00	2450 State All 44			\$1,200.0
9	2540.603		LINET	1310	\$47.00		\$160.50		\$75.00	1. 3.37. 1 200.3 (4.4)
20	2557.602		EACH	1010	\$2,400.00			\$119,537.50		
21	2563.602		EACH	14	\$115.00	The second secon			\$1,800.00	
22	2573.503	0.000	LIN FT	1400	\$3.00	\$1,610.00			\$150.00	3.5000 0.00000
		1		SE BID:	\$3,00	.,			\$6.00	
P nonn	438737 ALT	ERNATE BID	TOTAL BA	WE DID!		\$506,238.30		\$782,243.98		\$911,147.6

Tara M		0000-438737 - CP 0000-438737 - Vermilion Falls Rd to Gold Coast Rd ATV Trail			George Boug Sons Co.	jalis and	Meyer Contr	acting Inc.	Utility System	ns of America,
Line No.	112000		Units		Unit Price	Total Price	Unit Price	Total Price	Unit Price	Total Price
	2021.501	MOBILIZATION	LUMP SUM	1	\$128,000.00	\$128,000.00	\$61,281.98	\$61,281,98	\$75,000.00	-
	2101.501		LUMP SUM	1	\$1,500.00	\$1,500.00	\$23,142.00	\$23,142.00		
	2104.503		LIN FT	86	\$6.00	\$516.00	\$28.25	\$2,429.50		0.0000000000000000000000000000000000000
	2104.601	REMOVE MISCELLANEOUS STRUCTURES	LUMP SUM	1	\$1,500.00	\$1,500.00	\$6,717.00			\$7,500.0
	2105.504	GEOTEXTILE FABRIC TYPE 5	SQ YD	2975	\$1.65	\$4,908.75				\$11,900.0
	2105.601		LUMP SUM	1	\$6,250.00				4 11 4	\$15,000.0
	2105.603	CONSTRUCT DRAINAGE DITCH	LIN FT	900	\$18.00					\$12,600.0
30	2118.507	AGGREGATE SURFACING (CV) CLASS SPECIAL	CUYD	830	\$59.00					
	2403.603	TIMBER BOARDWALK	LIN FT	256,5		\$148,770.00		170		
32	2411.507	GRANULAR BACKFILL (CV)	CUYD	80			\$130.00		\$45.00	
33	2452.602	HELICAL PILE LOAD TEST	EACH	2	\$3,200.00		\$5,500.00		\$6,500.00	
34	2452.602		EACH	34	\$583,00				\$1,200.00	
35	2452.603	ADDITIONAL HELICAL PILING LENGTH	LIN FT	393.2	\$44.00	* 11/1				
36	2501.502	18" CAS PIPE APRON	EACH	18	\$310,00	4 11 14 16				\$26,737.6
37	2501.502		EACH	2	\$341.00		\$753.50	113.5.5.5.5	130000000000	\$7,200.0
38	2501.503	(3),0	LIN FT	180	\$47.00					\$1,150.0
39	2501.503		LIN FT	20	\$52.00				\$50,00	
10	2511.507		CUYD	150	\$64.00		\$160.50			\$1,200.0
11	2540.601		LUMP SUM		\$46,000.00				\$75.00	
12	2557.602		EACH	1	\$2,400.00	\$2,400.00	LEAVING PROPERTY.		\$250,000.00	\$250,000.0
13	2573.503		LIN FT	1400	\$3.00			\$2,175.00		\$1,800.0
		Total CP 0000-4387	227.3.071		\$5.00	\$4,200,00			\$6.00	\$8,400.0
			V / L / L / L / L / L / L / L / L / L /	(IL DID.		9400,179.00		\$715,420.85		\$856,497.6
	Total BASE	BID:				\$506,238.30		\$782,243.98		\$011 147 C
	Total CP 000	00-438737 ALTERNATE BID:				\$480,179.55		\$715,420.85		\$911,147.6
						€-00, 173.33		97 13,420.85		\$856,497.6
	Totals for Pr	roject CP 0000-438737				\$986,417.85		\$1,497,664.83		\$1,767,645.2

I hereby certify that this is an exact reproduction of bids received.

License No. <u>4035</u>/



**BID TABULATION** 

Forest Rd 601 to Kabustasa Rd Trail Improvements and Vermilion River Bridge Construction St. Louis County

Project #: VCAC18-01

Date: April 1, 2019

SASE BID				GEORGE BOUG	ALIS AND SONS		HOOVER COM	NSTRU	ICTION	
BID ITEM	ITEM	UNITS	ESTIMATED QUANTITIES		UNIT COST	TOTAL AMOUNT		UNIT COST	1	OTAL AMOUNT
2021.501	MOBILIZATION	LUMP SUM	1	\$	150,000.00	\$ 150,000.00	\$	78,400.00	\$	78,400.00
2101,501	CLEARING AND GRUBBING	LUMP SUM	1	\$	4,600,00	\$ 4,600.00	\$	21,000.00	\$	21,000.00
2104.503	REMOVE PIPE CULVERTS	UN. FT.	48	\$	6.00	\$ 288.00	\$	22.00	\$	1,056.00
2104.602	REMOVE MISCELLANEOUS STRUCTURES	EACH	2	\$	924.00	\$ 1,848.00	\$	285,00	Ś	570.00
2211.507	AGGREGATE BASE (CV) CLASS 5	CU. YD.	670	\$	36.00	\$ 24,120.00	\$	46.50	\$	31,155.00
2411.507	GRANULAR BACKFILL (CV)	CU. YD.	1800	\$	24.00	\$ 43,200.00	\$	30.00	\$	54,000.00
2501.502	18" CAS PIPE APRON	EACH	36	\$	1,351.00	\$ 48,636.00	\$	390.00	Ś	14,040.00
2501.502	24" CAS PIPE APRON	EACH	2	\$	1,425.00	\$ 2,850.00	\$	460.00	\$	920.00
2501,502	48" CAS PIPE APRON	EACH	8	\$	2,760.00	\$ 22,080.00	\$	2,000.00	5	16,000.00
2501.503	18" CAS PIPE CULVERT	UN. FT,	362	\$	51.00	\$ 18,462.00	\$	95.00	\$	34,390.00
2501.503	24" CAS PIPE CULVERT	LIN. FT,	30	\$	72.00	\$ 2,160.00	\$	96.00	Ś	2,880.00
2501.503	48" CAS PIPE CULVERT	LIN. FT.	136	\$	131.00	\$ 17,816.00	5	150.00	S	20,400.00
2511.507	RANDOM RIPRAP CLASS III	CU. YD.	456	\$	63.00	\$ 28,728.00	\$	71.00	_	32,376.00
2557.503	WIRE FENCE DESIGN 60V-9322	LIN. FT.	80	\$	86.00	\$ 6,880.00	\$	84.00	S	6,720.00
2573.503	FLOATATION SILT CURTAIN TYPE MOVING WATER	LIN. FT.	200	\$	20.00	\$ 4,000.00	\$		_	6,600.00
2573.503	SILT FENCE, TYPE PA	UN. FT.	400	\$	5.00	\$ 2,000.00	\$	4.70	Ś	1,880.00
2575.504	EROSION CONTROL BLANKET CAT. 4P	SQ. YD.	350	5	2.00	\$ 700.00	\$	5.50	Ś	1,925.00
2573.503	TURF ESTABLISHMENT	EACH	1	\$	1,636.00	\$ 1,636.00	\$	3,700.00	\$	3,700.00
2401.507	STRUCTURAL CONCRETE (1G52)	CU. YD.	30	\$	392.00	\$ 11,760.00	\$	1,735.00	\$	52,050,00
2401.507	STRUCTURAL CONCRETE (3B52)	CU. YD.	27	5	945.00	\$ 25,515.00	\$	2,600.00	\$	70,200.00
2401.508	REINFORCEMENT BARS	POUND	1820	5	8.00	\$ 14,560.00	\$	3.00	\$	5,460.00
2401.508	REINFORCEMENT BARS (EPOXY COATED)	POUND	2860	S	8.00	\$ 22,880.00	5	5.05	\$	14,443.00
2401.601	STRUCTURE EXCAVATION	LUMP SUM	1	\$	1,200.00	\$ 1,200.00	\$	13,300.00	\$	13,300.00
2401.601	SLOPE PREPARATION	LUMP SUM	1	\$	38,000.00	\$ 38,000.00	\$	4,675.00	\$	4,675.00
2402.601	PEDESTRIAN BRIDGE (SUPERSTRUCTURE)	LUMP SUM	1	\$	750,000.00	\$ 750,000.00	\$	1,061,000.00	\$	1,061,000.00
2451.507	AGGREGATE BACKFILL (CV)	CU. YD.	33	\$	47.00	\$ 1,551.00	\$	62.00	\$	2,046.00
2511.504	GEOTEXTILE FILTER TYPE 7	SQ. YD.	520	5	3.00	\$ 1,560.00	\$	3.60	\$	1,872.00
2511.507	RANDOM RIP RAP CLASS III	CU. YD.	215	Ś	62.00		_	71.00	_	15,265.00

	\$ 1,260,360.00	\$ 1,568,323.00
RESPONSIBLE CONTRACTOR FORMS		
BID BOND	✓	✓
ADDENDUM ACKNOWLEDGED	✓	✓



Bid Tab Northern Traxx ATV Club Chisholm ATV Trail Extension

				ENGINEER	S E	STIMATE		ACM CONSTRUCTION				GEORGE BOUGALIS & SON		
ITEM NO.	ITEM	UNITS	PROJECT QUANTITIE	UNIT COST		TOTAL AMOUNT	T	UNIT COST	Γ	TOTAL	٦	INIT COST	Γ	TOTAL AMOUNT
2101,511	CLEARING AND GRUBBING	LUMP SUM	1.0	\$ 10,000.00	S	10,000,00	5	32,000,00	S	32,000.00	S	25,000.00	S	25,000.00
2105,501	COMMON EXCAVATION	CU, YD,	4567.0	\$ 8.00	15	36,536,00	5	3.45	_		_	7.00	-	31.969.00
2105.505	MUCK EXCAVATION	CU. YD.	33.0	\$ 10.00	15	330.00	S	10.00	S	330.00	_	15.00	-	495.00
2105 522	SELECT GRANULAR BORROW (CV)	CU. YD.	40.0	\$ 20.00	S	800,00	\$	12,00	5	480 00	_	20.00	5	800.00
2105.604	GEOTEXTILE FABRIC, TYPE VI	SQ. YD.	480,0	\$ 1.50	\$	720,00	\$		5		_	2,00	S	960.00
2211.503	AGGREGATE BASE (CV) CLASS 5	CU. YD.	1200.00	\$ 25,00	S	30,000,00	\$	27.30	S	-	_	25,00	-	30,000,00
2501,521	21" SPAN CAS PIPE-ARCH CULVERT	LIN FT.	30.0	\$ 50.00	\$	1,500.00	s		\$	1,398.90	_	50.00	S	1,500.00
2501.521	28" SPAN CAS PIPE-ARCH CULVERT	LIN. FT.	110.0	\$ 55.00	S	6,050.00	S		\$	5,339.95	_	50.00	5	5,500.00
2501 525	21" SPAN CAS PIPE-ARCH APRON	EACH	2.0	S 200,00	S	400.00	S		S			350.00	-	700.00
2501.525	28" SPAN CAS PIPE-ARCH APRON	EACH	10.0	\$ 250.00	S	2,500.00	S	250.00	5	2,500.00	_	400.00	-	4,000.00
2511,501	RANDOM RIPRAP CLASS III	CU. YD.	200,0	\$ 50.00	S	10,000.00	S		S		_	30.00	-	6,000 00
2557.517	VEHICULAR GATE DESIGN SPECIAL-SINGLE	EACH	4.0	\$ 2,000,00	S		-		S		_	2,200.00	_	8,800.00
2573,502	SILT FENCE	LIN. FT.	3930.0	\$ 3.00	5	11,790.00	5		_		_	2.00	-	7,860.00
2575.523	EROSION CONTROL BLANKET	SQ. YD.	200.0	\$ 2.00	S	400.00	S		_		_	2.00	-	400.00
2572.555	TURF ESTABLISHMENT	LUMP SUM	1.0	\$ 1,000,00	S	1,000.00	S	4,500,00	S	4,500,00	_	5,000.00	_	5,000.00
2575,602	SEDIMENT TRAPS	EACH	16,00	\$ 500,00	S	8,000,00	5		S	1,800.00	_	550.00	_	8,800 00

Total Estimated Cost for Project

\$ 128,026.00

\$ 122,764.00

TONY'S CONSTRUCTION

\$ 137,784.00

TBG COMPANY LLC

1,000.00 \$

U.	NIT COST	1	TOTAL	U	NIT COST		TOTAL
S	6,000.00	5	6,000,00	S	40,640.00	S	40,640.00
\$	9.00	S	41,103.00	S	3.00	5	13,701.00
\$	14.00	S	462.00	\$	10.00	S	330.00
\$	18.00	S	720,00	2	16.00	S	640.00
\$	2.00	S	960,00	\$	2.00	S	960.00
\$	28.00	S	33,600.00	S	19.50	S	23,400,00
\$	34.00	S	1,020.00	S	30.00	S	900,00
\$	43.00	S	4,730.00	S	30.00	S	3,300.00
\$	200,00	S	400.00	S	100.00	S	200,00
S	250.00	S	2,500.00	S	200.00	S	2,000.00
\$	30.00	S	6,000.00	S	30.00	S	6,000.00
\$	1,600.00	S	6,400.00	S	1,000.00	2	4,000.00
S	2.50	S	9,825,00	S	4,00	\$	15,720.00
S	1.50	S	300.00	S	5.00	S	1,000.00
S	4,500.00	S	4.500 00	S	3.000.00	S	3,000,00

1. Assumes 6 inch thick, 8 foot wide class 5 aggregate for approx. 3 miles of trail 2. Assumes less than 2 acres of clearing and grubbing to be paid for

\$ 128,920.00

10,400.00 \$

650.00 S

16,000.00 \$ 131,791.00

Benchmark Engineering, Inc

\$225,890.65

	BASE BID			ENGINEERS	ESTIMATE		OTICH RISES, LLC		BOUGALIS ONS, CO.	VIITA'S EXCAVATING INC.		
SPEC. NO.	ITEM	UNITS	ESTIMATED	UNIT	TOTAL	UNIT	TOTAL	UNIT	TOTAL	UNIT	TOTAL	
			QUANTITY	COST	AMOUNT	COST	AMOUNT	COST	AMOUNT	COST	AMOUNT	
2101.5	CLEARING & GRUBBING	LUMP SUM	1.0	#########	\$25,000.00	\$34,625.00	\$34,625.00	\$38,000.00	\$38,000.00	\$32,699.26	\$32,699.26	
2105.522	SELECT GRANULAR BORROW (CV)	CU. YD.	2,900.0	\$ 13.00	\$37,700.00	\$15.95	\$46,255.00	\$18.00	\$52,200.00	\$20,44	\$59,276.00	
2105.604	GEOTEXTILE FABRIC, TYPE 5 WOVEN	SQ. YD.	2,667.0	\$ 1.50	\$4,000.50	\$0.95	\$2,533.65	\$1.50	\$4,000.50	\$1.76	\$4,693.92	
2211.503	AGGREGATE BASE – CLASS 5 (CV)	CU. YD.	1,445.0	\$ 21.00	\$30,345.00	\$19.70	\$28,466.50	\$22.00	\$31,790.00	\$33.22	\$48,002.90	
2501.511	18" CAS PIPE CULVERT	LIN. FT.	225.0	\$ 37.00	\$8,325.00	\$21.85	\$4,916.25	\$53.00	\$11,925.00	\$83.37	\$18,758.25	
2501.511	24" CAS PIPE CULVERT	LIN. FT	54.0	\$ 40.00	\$2,160.00	\$24.76	\$1,337.04	\$56.00	\$3,024.00	\$83.56	\$4,512.24	
2501.511	36" CAS PIPE CULVERT	LIN. FT.	24.0	\$ 50.00	\$1,200.00	\$44.60	\$1,070.40	\$66.00	\$1,584.00	\$107.67	\$2,584.08	
2501.515	18" CAS PIPE APRON	EACH	34.0	\$ 200.00	\$6,800.00	\$206,50	\$7,021.00	\$90.00	\$3,060.00	\$260.00	\$8,840.00	
2501.515	24" CAS PIPE APRON	EACH	6.0	\$ 275.00	\$1,650.00	\$295.00	\$1,770.00	\$120.00	\$720.00	\$340.00	\$2,040.00	
2501.515	36" CAS PIPE APRON	EACH	4.0	\$ 750.00	\$3,000.00	\$719.80	\$2,879.20	\$230.00	\$920.00	\$725.00	\$2,900.00	
2511.501	RANDOM RIPRAP CLASS III	CU. YD.	56.0	\$ 50.00	\$2,800.00	\$54.00	\$3,024.00	\$30.00	\$1,680.00	\$62.00	\$3,472.00	
2573.502	SILT FENCE, TYPE MACHINE SLICED	LIN. FT	6,400.0	\$ 3.00	\$19,200.00	\$2.30	\$14,720.00	\$3.50	\$22,400.00	\$1.38	\$8,832.00	
2575.602	SEDIMENT TRAPS	EACH	30.0	\$ 450.00	\$13,500.00	\$730.00	\$21,900.00	\$200.00	\$6,000.00	\$976.00	\$29,280.00	

**BASE BID TOTAL** 

\$155,680.50

\$170,518.04

\$177,303.50

Benchmark Engineering, Inc.

Tolonget



# SLCPW Project Bid Abstract

Project Name: SP 69-090-030, CP 0000-213215 Contract No.:

- Ped/Bike Tral!
St. Louis and Lake Counties
Regional Railroad Authority
Bid Opening: 08/11/2016 10:00 AM
Owner: S

Project No.: <u>SP 069-090-030</u>

Saint Louis County Public Works Department - Pike Lake

		069-090-030 - SP 69-090-030, CP 0000-213215 - Ped/Bike Trail			Mesabi Bitur	ninous, Inc.	TNT Aggrega	ites LLC	KGM Contra	clors, inc	Ulland Brothe	ers. Inc.
Line No.		1/- 3	Units	Quantity	Unit Price	Total Price	Unit Price	Total Price	Unit Price	Total Price		Total Price
	2021 501	MOBILIZATION	LUMP SUM	1	\$33,500.00	\$33,500.00	\$85,635.40	\$85,635,40	\$73,000.00	\$73,000.00		
	2101.506	GRUBBING	ACRE	19		\$57,000.00		\$57,000.00		\$95,000.00		\$113,240.0
_	2104,513	SAWING BIT PAVEMENT (FULL DEPTH)	LIN FT	38	\$5,00	\$190.00	\$3.00	\$114.00			1111111	
17.1	2105.501	COMMON EXCAVATION	CU YD	50293	\$7.20	\$362,109.60	\$5.80	\$291,699.40		\$264,038.25		\$364,524.2
5	2105 503	ROCK EXCAVATION	CUYD	7618	\$1.00	\$7,616.00		\$167,552 00		\$258,944.00		\$373,184.0
5	2105.505	MUCK EXCAVATION	CUYD	250	\$10.00	\$2,500.00						
7	2105 522	SELECT GRANULAR BORROW MOD 10% (CV)	CU YD	400	\$15.00							
В	2105.523	COMMON BORROW (CV)	ICU YD	6870	\$8.00			\$68.70		\$123,660,00		
9	2105 604	GEOTEXTILE FABRIC TYPE VI	SQ YD	250	\$3.00			\$562.50				
10	2105.604	SOIL STERILIZATION	SO YD	24601	\$1.00				\$1.05			
11	2118.607	AGGREGATE SURFACING (CV) CLASS 5	CUYD	486		\$16,767.00		\$16,767.00			AM (0.200A)	
12	2211.503	AGGREGATE BASE (CV) CLASS 5	CUYD	2820		578,960,00		\$78,950.00		\$17,982.00		\$17,496.0
13	2360,501	TYPE SP 12.5 WEARING COURSE MIX (2.8)	TON	2567		\$174,556.00		\$174.556.00		\$84,800.00		\$81,780.0
14	2501 511	18" CS PIPE CULVERT	LIN FT	310		\$10,850.00		\$12,400.00		5207,413.60		\$177,123.0
15	2501.515	18" GS PIPE APRON	EACH	12	\$100.00					\$13,020.00		\$13,330.0
_	2511.501	RANDOM RIPRAP CLASS III	CUYD	84	\$30.00				\$275.00			
17	2521 501	4" CONCRETE WALK	SQ FT	80	\$10.00				\$30,00			
-	2521 501	6" CONCRETE WALK-REINFORCED	SO FT	80	\$10.00		\$10.00		\$16,00			
	2531.618	TRUNCATED DOMES	SQFT	40	\$35.00		\$15.00		\$21.00			
	2554.509	GUIDE POST TYPE B	EACH	12	\$100.00			\$2,000,00	\$48.00		.30.00000000000000000000000000000000000	
	2557.501	WRE FENCE DESIGN 60V-9322	LIN FT	6550			\$100.00	\$1,200.00	\$105.00			
	2563,601	TRAFFIC CONTROL	LUMP SUM			\$137,550.00		\$110.040.00		\$115.607.50		\$112,332,5
	2564.531	SIGN PANELS TYPE C	SQ FT	1	\$100.00		\$3,500.00		\$4,725.00			
	2564,901	TRAFFIC SIGNS AND DEVICES	LUMP SUM	20	\$60,00	\$1,200.00	\$100.00	12,111111	\$210.00		\$205.00	\$4,100.00
	2573.502	SILT FENCE, TYPE PA		2000	\$1.00	\$1.00	\$500 00	\$500.00	\$1,050 00		\$1 00	\$1.0
1	2010.302	OIL FERGE, I FEFA	LINFT	2820	\$2.95	\$8,319.00	\$2.45	\$6,909.00	\$2.60	57,332.00	\$2.50	\$7,050.00

# SP 069-090-030 - Project Bid Abstract

		069-090-030 - SP 69-090-030, CP 0000-213215 - Ped/Bike Trail			Mesabi Bitt	uminous, Inc.	TNT Aggreg	pates LLC	KGM Contractors, Inc		Ulland Brott	
Line No	Rem		Units	Quantity	Unit Price			Total Price		I-		
26	2573.602	ROCK DITCH CHECK	EACH	14						Total Price	Unit Price	Total Price
27	2573,602	SEDIMENT CONTROL STRUCTURE		-			\$225.00	\$3,150.00	\$645.00	\$9,030.00	\$440.00	\$6,160 0
			EACH	20	\$1.800.00	\$36,000.00	\$500.00	\$10,000.00	\$1,300,00	\$26,000.00	\$1,735.00	- NOTE - 1 THE
28	2575,505	SODDING TYPE LAWN	SQ YD	40	\$15.00	\$600.00	\$17.50	\$700.00				1
29	2575.511	MULCH MATERIAL TYPE 1	TON	27	\$315.00			1				\$1,600.0
30	2575 555	TURF ESTABLISHMENT						75.50.000.000	\$405.00	\$10,935.00	\$393 00	\$10,611.0
			LUMP SUM	1	\$16,800.00	\$16,800.00	\$18,550.00	\$18,550.00	\$20,000 00	\$20,000 00	\$19,000,00	\$19,000.00
31	2582.502	4" SOLID LINE EPOXY	LIN FT	100	\$5,00	\$500.00	\$10 00	\$1,000.00	\$18.00			
											3.1,500	41,700.00
	Totals for Pri	oject SP 069-090-030				\$1,051,354,60		\$1.098.000.00		\$1,387,286.10		\$1,549,915.00

I hereby certify that this is an exact reproduction of bids received.

Certified By:	License No.	
Date:	 	



Building a Better World for All of Us\*

March 6, 2020

RE: Aitkin County, Minnesota

Northwoods Regional ATV Trail System -Mille Lacs East ATV Connector Trail SEH No. P-AITKI 154598 10.03

Mr. Ross Wagner Economic Development & Forest Industry Coordinator Aitkin County 307 2<sup>nd</sup> Street NW #316 Aitkin, MN 56431

Dear Mr. Wagner:

Short Elliott Hendrickson Inc. (SEH®) is pleased to provide this response to the Request for Proposal (RFP) of professional engineering services for the future Mille Lacs East ATV Connector Trail. The needs identified in the RFP include planning, design, and construction of a first class ATV trail. The trail will connect trail users on the east and northeast side of Mille Lacs Lake to the existing Northwood's ATV Trail System – South Soo Line Grade.

SEH has the staff and experience in completing projects like this. We are currently working with ATV clubs, county staff, and regulatory staff, on completing the Prospector Loop ATV and the Voyageur County ATV trail system in northern Minnesota. Our team worked on bridge designs, environmental reports, and aquatic resource permitting. SEH is licensed and insured to provide the services for this project.

Both Joel Asp and Dan Landrus, who are assigned prominent roles on our team, are originally from Aitkin County and look forward to the opportunity of working in Aitkin County again. They both are passionate about ATV trails and the benefits they provide.

Thank you for considering our proposal. We look forward to discussing our proposal with you. Please let us know if you need any additional information. I can be contacted directly at 320.229.4323 or <a href="mailto:slange@sehinc.com">slange@sehinc.com</a>.

Sincerely,

Scott A. Lange, PE

Principal

(Lic. MN, ND, SD)

x:\ae\a\ailki\154598\1-genl\10-setup-cont\03-proposal\2020 03.06 ailkin atv trail proposal.docx

#### PROPOSAL SUMMARY

Aitkin County received a \$1,500,000 appropriation from bond proceeds for predesign, design, acquisition and construction of an ATV trail to connect the Northwoods Regional ATV trail system with a new trail system the Mille Lacs East ATV Connector Trail. A trail alignment concept was included in the RFP (Map #1). Our stepped approach is summarized below with detailed description of tasks following.

#### Step 1 - Establish a Preliminary Alignment (\$36,800)

- · Clarification of project goals
- · Review selection process for Preliminary Alignment
  - Expect to use existing roads (County/Township/Forestry) and build trails that connect these roadways to maximize the funds available
- Identification of approvals, permits, and environmental documents needed for Preliminary Alignment

**Step 2** – Once the alignment is established, this step will complete the environmental documents and right of way (ROW) needed (\$45,000 - \$75,000).

- Environmental Assessment Worksheet (EAW):
  - Work with County to verify need and administrative requirements.
- Level 1 Wetland Delineation (desktop review):
  - o Review and identify areas of avoidance or impacts.
- Review threatened and endangered species considerations.
- Review archeological & cultural resources considerations.
- Review ROW easements considerations:
  - State, County, and/or Private.

Step 3 – When the environmental documents are completed and the ROW established, this step will complete the design and permitting (\$50,000 - \$80,000).

- Final Alignment:
  - Quantify wetland impacts.
  - Stream crossing and bridge needs.
  - Trail design features.
  - o Survey.
  - o Erosion control/SWPPP.
- Wetland Permitting and Mitigation Documents.

## Step 4 – Bidding Documents (\$15,000 - \$25,000)

· Plans, Specifications, Schedule, Review.

#### Step 5 – Construction Oversight (TBD)

Confirming plan details and project specifications are followed.

Total estimated cost of this Scope of Work is \$145,800 - \$216,800. This cost could vary based on the complexity of the preliminary trail alignment selected in Step 1. Review of the cost estimate will occur prior to beginning the next step.

This project provides a great opportunity for collaboration between the successful proposer and Aitkin County. We look forward to hearing from you on this project.

#### **TECHNICAL QUALIFICIATIONS**

SEH and staff are licensed and insured to complete work within the State of Minnesota. The SEH team brings a substantial portfolio of trail related projects with deliverables similar to Aitkin County's project. The following list of projects below demonstrate our depth of trail experience. This section also introduces our team members that are dedicated to this project.

#### SEH EXPERIENCE

# Voyageur Country ATV Trail Bridge Design over Vermillion River (VCATV Club) – St. Louis County, MN

SEH recently completed the design and engineering for the bridge crossing over the Vermillion River from the trail segment between the Vermillion River Road and Gold coast Road near Crane Lake. Our engineering team supported the club by providing the technical analysis and context-sensitive design for crossing wetland areas, yet creating a bridge suitable for motorized recreational vehicles using heavy timber frame construction deck and railing. This project included preparation of construction documents, which were implemented in 2019 to meet the timeline for a successful grand opening in fall of 2019.

# Taconite ATV Trail Wetland Delineation & Route Planning (Trail Prospector Alliance) – St. Louis County, MN

This project gathered the information necessary for environmental review and permitting for the conversion of 27 miles of snowmobile trail and 8 miles of proposed reroute to allow summer ATV use. The SEH project team conducted Level 1 (remote sensing) and Level 2 (routine onsite field review) wetland delineations. The team also coordinated with MNDNR as both land manger and administrator of the Wetland Conservation Act within the trail corridor. The field team accessed remote areas of the site by foot and by ATV (where permissible) between the communities of Tower and Ely in northeastern Minnesota.

# ROCORI Trail, Phase II (Rocori Trail Construction Board (RTCB) / Stearns County) - Cold Spring to Rockville, MN

This 3.8 miles of paved bituminous trail project followed combination road and railroad corridors of which 1.4 miles are "trails with rails" design through a narrow overlapping railroad and state highway corridor. Concept design is completed, preliminary right-of-way discussions with the railroad and road authorities have occurred and final design is finalized.

# Mesabi Trail Wetland Delineation and Permitting (St. Louis & Lake County Regional Rail Authority) – St. Louis County, MN

Once completed, the Mesabi Trail will be an approximately 145-mile paved recreational trail between Grand Rapids and Ely. The SEH team has assisted with trail design, permitting, survey and easement acquisition, and wetland services for multiple segments of the trail. SEH wetland specialists have conducted Level 1 (remote sensing) and Level 2 (routine onsite field review) wetland delineations for the project. The team has also coordinated with multiple agencies to obtain approval for wetland boundaries and wetland replacement plans.

SEH works on trail projects on a regular basis. As a company we have extensive experience in trail alignment selection, design, and construction. All the key staff members for this project have experience in trail design.

#### **KEY STAFF**

## Joel Asp - Project Manager

Mr. Asp is a restoration ecologist/natural resource scientist with 25 years of experience specializing in natural resource management. At SEH, he provides wetland services such as wetland delineations, aquatic resource permitting, completion of a variety of environmental documents and project management. Joel has extensive experience with natural resource management and understands the importance of design features to minimize impacts to the natural environment. Joel will manage the project, and lead the wetland and environmental review/permitting efforts.

#### Dan Landrus, PE (MN) - Lead Engineer

Mr. Landrus is a professional engineer with 8 years of experience being part of engineering projects including rail terminal and yard designs, arterial roadways, construction of utilities and stormwater pollution prevention plan inspections. Dan also has experience in permitting, stormwater management plans, plan and specifications documents, and cost estimating. Dan will lead the engineering design, and will lead the bidding and RPR tasks.

### Jason Chopp, PE (MN, IN, OH) - QA/QC ATV Trail Design

Mr. Chopp is a professional engineer with a wide variety of experience in the civil engineering field. His experience includes project management, project planning, design and construction related services. Jason has designed and managed numerous ATV and recreational trail projects in northern Minnesota, and is one of SEH's most experienced trail experts. Jason will assist the engineering team with design, QA/QC, and support of bidding and RPR needs.

## Scott Hedlund, PE (MN), PMP - Lead ROW easements

Mr. Hedlund is a project engineer with extensive experience in transportation and civil engineering. Scott has designed, inspected and managed all aspects of several public street, utility and traffic signal projects. His 24 years of experience includes state and federal project development reports, preliminary and final design, construction administration and Right of Way easements/acquisition. Scott will provide senior engineering review and QAQC.

#### Bryan Tolcser - PWS, CWD - Lead GIS and Remote Sensing

Mr. Tolcser is a professional wetland scientist and Minnesota-certified wetland delineator with 15 years of experience as a wetland biologist on the SEH natural resources team. Bryan's work and research experience includes wetland surveys, remote sensing, tree and vegetation sampling, and Geographic Information Systems (GIS) mapping. Bryan has delineated thousands of wetlands throughout the upper Midwest. Bryan provides wetland permitting services and has experience in wetland functions and values assessments, threatened and endangered species surveys, habitat assessments and Global Positioning Systems (GPS). Bryan will lead the GIS analysis and mapping for the project, and assist with environmental review.

#### Erin Budrow - Lead Scientist

Ms. Budrow has four years of experience providing wetland services in the upper Midwest. Prior to SEH, Erin interned with WisDOT in Northwest Wisconsin, where she gained in-depth knowledge of the region's forested and wetland landscapes. Erin has completed more than 100 wetland delineations in Minnesota and Wisconsin, further broadening her vegetation and wetland mapping skills, including several rare plant surveys. She is part of several SEH project teams delivering complex wetland delineations, habitat assessments, botanical surveys, monitoring of wetland mitigation sites and reporting. Erin will serve the team out of our Grand Rapids office to provide local wetland field services and assistance with regulatory review and permitting.

#### PROJECT SCOPE OF WORK

## Step 1 - Establish Preliminary Trail Alignment

This task includes conducting a kickoff meeting to review the project scope, assemble existing corridor information, discuss project goals critical project success factors, and define project schedule, milestones, and responsibilities including:

- Clarify goal and best use of available money:
  - Preliminary vs. Optimal Alignments.
- Assemble available information (GIS and local) regarding wetlands, streams, property information, zoning, Natural Heritage Information System (NHIS), archeological.
- Identify permits/approvals required from Township, County, Minnesota Department of Natural Resources (MNDNR) and other regulatory agencies.
- Determine assessments required if overall project triggers an environmental review process (i.e. Environmental Assessment Worksheet (EAW)).

Create maps identifying site considerations such as property ownership, wetland and stream crossing areas, available existing corridors, and steep slope areas. These maps will be used to identify the preliminary alignment for the 60+ miles of trail improvements proposed. SEH and the County will discuss the differences between a preliminary vs optimal alignment and the project costs of creating these alignments. The County will ultimately determine which alignment to proceed towards final design.

An onsite review of the selected alignment corridor to determine any additional areas of constraint or specific areas of improvement are needed. Based on this information, mapping will be updated to refine the preliminary route and a cost estimate will be prepared for the anticipated scope of work for environmental documents (Task 2) and Final Design portion of Task 3.

SEH's staff involved with Step 1 include Bryan Tolcser conducting the GIS remote sensing, Dan Landrus and Jason Chopp reviewing alignments for engineering constructability, and Joel Asp providing local knowledge of the area.

#### Deliverables:

- Preliminary ATV Trail alignment for the Mille Lacs East ATV Connector Trail.
- Aquatic resources (wetland habitat, public waters, and misc. streams) identified for use in Final design and environmental documents.
- Identify permits/approvals required for Preliminary Trail to become Final ATV Trail alignment.
- Recommend termini locations for potential phasing of project.

#### Assumptions:

- Use of Map #1 in RFP as the Preferred ATV trail alignment.
- Use of existing forestry roads is allowed.
- County provide GIS data such as forestry roads, previously suggested routes, and environmental documents from previous activities.
- Two meetings, the kickoff meeting and presentation of preliminary trail routes to County staff for selection of Preferred Alignment.

## Step 2 - Environmental Documents and Right of Way (ROW)

The selection of the Preliminary Alignment of the Mille Lacs East ATV Connector Trail allows for the determination if the overall project triggers the need for an EAW and the supportive environmental documents. The following provides a cost estimate for the documents potentially required.

A mandatory EAW may be required under Minnesota Rule 4410.4300 Subpart 37 – Recreational Trails if the final alignment constructs a trail at least ten miles long on forested or other naturally vegetated land for recreational use other than snowmobiling or cross-country skiing. SEH will work with the County in making the final determination if a mandatory EAW is needed or not.

#### Draft and Final EAW, RGU Engagement, and Public Involvement:

The EAW task will involve supporting Aitkin County through collaboration meetings with Aitkin County, as RGU for the EAW. We have estimated SEH's involvement will include one (1) kick-off meeting with the RGU and two (2) additional project team meetings. SEH's Sr. Scientist, Joel Asp, and Sr. Engineer, Scott Hedlund, would lead this task. QA/QC support would be provided by SEH Sr. Scientist, Deric Deuschle, and overall project support would be provided by SEH's, Jason Chopp.

A Draft EAW will be prepared for the County to review and comment. The Draft EAW will include data collection and analysis of the existing trail/forestry roadway information and history of the project from the DNR, County, and other stakeholders/agencies. As relevant to the project, SEH will assess all available data and information furnished by DNR and the County for completeness and accuracy. These data will be used to prepare the Draft EAW for RGU review/approval prior to publication following the Minnesota Environmental Quality Board guidelines. We anticipate that the County will be ultimate "publisher" of the Final EAW as RGU. However, we anticipate that SEH will support in preparing responses to public comments, and where necessary, findings of fact & conclusion to support a decision about the EAW. This task assumes that one public hearing/open house meeting will be held during the 30-day comment period for the EAW. SEH staff will be available at the public meeting/open house to support in preparing for the meeting with handouts, display board, and presentation materials, as needed.

#### Archeological & Cultural Resources Phase 1:

If determined that this is a requirement of the environmental review process, SEH proposes to subcontract services for archaeological and cultural resources survey for portions of the trail improvements that have not been previously reviewed. Subcontracted services would include onsite and offsite historic research and a summary report suitable for use and inclusion in the EAW, reporting to the State Historic Preservation Office (SHPO), and in support of state and federal wetland permit applications. These data are required documentation for federal wetland permits to ensure compliance with Section 106 of the National Historic Preservation Act.

### Wetland Delineation, Reporting, & Agency Review:

This task is Level 1 (desktop review) survey for wetlands/aquatic resources within the preliminary trail alignment to document the boundaries. These data will be used to develop the alignments that minimize impacts to the maximum extent practicable.

The Level 1 delineation would result in preparation of a draft wetland boundaries which will be used for discussions with agencies regarding the needs for Level 2 wetland delineations and the documentations needed for impacts to aquatic resources.

#### Right of Way Easements and/or Acquisition:

During preliminary design and environmental efforts, the need for roadway easements or ROW acquisition will be discussed. Primarily, the trails will be located on government owned property, limiting the difficulty of the easements. The trail will only be designed on willing land owners properties and if the need for easements or acquisition arises, Scott Hedlund with SEH will provide a scope of services to assist in the process.

#### Deliverables:

- Draft and Final EAW report with text and supporting documentation.
- Level 1 Wetland Boundaries.
- Identification of ROW issues.

#### PROJECT DESIGN

### Step 3 - Final Design and Aquatic Resource Permitting

Final Design and Specifications will commence after the County selects the Preliminary alignment and requests final design to begin. Field survey and Level 2 (field work) wetland delineation efforts for selected sections of the trail improvement areas will be completed. The survey information will be for details required for engineering design. Examples include stream crossing and bridge needs, steep slopes, and other needs identified throughout the selection process. We will prepare plans and specifications in accordance with the Natural Surface Design Guidelines.

The final plans and specifications will include:

- Title sheet, general layout sheet, typical sections, erosion details, SWPPP, and Clemson leveler details.
- Plan sheets for approximately 60 miles of trail including clearing limits, bridge/culvert locations, and erosion control measures.
- General layout sheets for trail locations with listed performance requirements.

As part of the final plans and specifications we will:

- Define the schedule and controls for contractors that give the County power to enforce the schedule.
- Prepare cost estimates and compare to your overall budget.
- Provide bid assistance including answering contractor questions, meeting with County staff and attending the bid opening and preconstruction conference.

### Wetland Permit Application & Agency Review:

SEH will develop wetland permit applications for state (WCA) and federal (Clean Water Act Section 404) permits by defining the project purpose and need, proposed action and impacts, alternatives considered, and mitigation to offset resource impacts.

We anticipate the wetland permit applications will include the following supporting data at a minimum:

- Construction approach and phasing to minimize wetland/aquatic resource impacts.
- Design details (plans and specifications) for trail alignments on, over, and near wetlands/stream crossings.
- Descriptions of wetlands, aquatic resources, and other surface water impacts within temporary and permanent construction areas, including where wetland impacts have been avoided and/or minimized.
- Regulatory jurisdiction based on catchment basin, connectivity to Waters of the U.S., and wetland origin (natural or incidental).
- Wetland mitigation plan (e.g., purchase agreement from available wetland bank to replace impacts within the watershed).

> Other supporting data developed from the EAW that incorporate details on special conditions and/or public interest factors, which are required by the rules of the WCA and Section 404 to facilitate agency reviews.

SEH's staff involved with Step 3 of Project Final Design will be led by Dan Landrus with Max Watercott completing the drafting. Jason Chopp will provide quality assurance and quality control (QA/QC) of the design utilizing his previous ATV trail design experience.

#### PROJECT BIDDING

#### Step 4 - Bidding Documents

Bidding the plans and specifications. SEH engineers and project managers will work with County staff to provide bidding documents that meet both Aitkin County and SEH standards. SEH will identify a list of qualified bidders and follow the rules as required with bonding money. Scott Hedlund and Dan Landrus will lead this portion of the project.

#### PROJECT CONSTRUCTION OVERSIGHT

#### Step 5 - Construction Oversight

SEH will provide inspections on the critical areas such as any bridge construction or any other structural design. General construction observation will be discussed when the Final Design is nearing completion, and we understand the complexities of the entire trail. Ideally, it would be beneficial to use local staff or ATV club members that are trained or have previous road construction knowledge.

#### ASSUMPTIONS AND EXCLUSIONS

- Due to the uncertain nature of the final alignment, this scope does not include any easements. Should
  the selected alignment include these items, SEH will be able to provide a scope and fee for
  completing these efforts.
- Field survey efforts include up to 40 hours of time (including travel). If additional survey efforts are warranted, this can be addressed with an amendment to our scope and fee. Survey data collection efforts are assumed to be completed in leaf off conditions.
- No hydraulic modeling, bridge survey, hydrology, or hydraulics efforts are included in this scope.
   Additionally, no permanent stormwater treatment will be required by any local, state, or federal agency. Culverts will be placed and sized upon a "rule of thumb" basis which may result in future trail maintenance after heavy rain events.
- Bridge designs (if needed) will be used from previous ATV Trail design projects. No new bridge designs are included in the scope at this time.

#### LIST OF REFERENCES

Conrad Kragness
Aitkin County Highway Department
1211 Air Park Drive
Aitkin, MN 56431
218.927.3741
conrad.kragness@co.aitkin.mn.us

Nick Wognum
President of Trail Prospectors Alliance
15 East Chapman Street
Ely, MN 55731
218.343.2019
n.wognum@atvam.org

Ron Potter ATV Association of Minnesota PO Box 300 Stacy, MN 55079 218.235.0382 r.potter@atvam.org

#### **COMPENSATION AND SCHEDULE**

SEH has developed proposed costs for Steps 1-4 for our staff labor, subcontracted services, travel expenses, equipment, and document production based on what we know today. SEH proposed to discuss Step 5 – Construction Oversight if our firm is selected to provide the professional services. The construction oversight costs can vary widely depending on the final design and complexity of the project. SEH provides this service and could for this project as well, but it prudent to discuss the final cost as the project develops. A summary of these costs by Task are provided in the following summary table. These costs are calculated on an hourly basis and may vary depending on the final alignment of the trail.

Task	Task Description	SEH Estimated Cost*
Step 1	Preliminary Trail Alignment	\$36,800
Step 2	Environmental Documents	\$45,000 - \$75,000
Step 3	Final Design	\$50,000 - \$80,000
Step 4	Project Bidding	\$15,000 - \$25,000
Step 5	Project Construction Oversight	TBD
		\$145,800 - \$216,800

<sup>\*</sup> Estimated cost could vary based on Preliminary Trail Alignment selection. Review of the cost estimate will occur prior to beginning the next step.

# SHORT ELLIOTT HENDRICKSON, INC.


# St. Cloud Office Hourly Rate Schedule for Engineering Services

# Effective January 1, 2020 – December 31, 2020

Senior Project Manager\$150	-	\$1	92
Project Manager, Sr Engineer, Sr Scientist, Sr Planner, Sr GIS Specialist\$118	-	\$1	50
Project Engineer, Architect, Scientist, Planner	-	\$1	55
Registered Land Surveyor\$105	-	\$1	60
Lead Technician, Lead Resident Project Representative\$110	-	\$1	25
Staff (Graduate) Engineer, Architect, Scientist	-	\$1:	20
Senior Technician, GIS Technician, Sr Resident Project Representative	-	\$1	15
Survey Crew Chief	-	\$1	15
Survey Instrument Operator\$65	-	\$8	85
Technician, Resident Project Representative	-	\$9	9 <b>5</b>
Senior Administrative Assistant	-	\$9	99
Administrative Assistant\$60	_	\$8	30
Intern\$46	-	\$6	35
Specialist	aria	ble	
Reimbursable Expenses:			
Printing and Postage Costs         Actual Co           Subconsultants         1.1 x Act           Mileage         IRS Rate           Survey Vehicle and Equipment (Including Hubs, Lath, Irons, etc.)         \$ 4.50 / IRS           GPS Equipment         \$30.00 / IRS           Total Station         \$30.00 / IRS           RPR Vehicle         \$16.00 / IRS           Regular City Council Meetings         No Cost	ual Hou Hou Hou	ur ur	st

X:\AE\A\A|TK|\154598\1-gen|\10-setup-cont\03-proposal\2020 Standard Rates,doc

	1.7				
				(	
*					



A PROPOSAL FOR

**Engineering Services for** 

**ATV Trail Extension** 

FOR AITKIN COUNTY



March 6, 2020 Mr. Ross Wagner Aitkin County Government Center 307 2nd Street NW #316 Aitkin, MN 56431

Re: Proposal to Provide Engineerin Services for ATV Trail Extension for Aitkin County

Dear Mr. Wagner:

On behalf of WSB, we would like to thank Aitkin County for giving us the opportunity to present our professional services proposal for the ATV Trail Extension Project. We look forward to working collaboratively with you and County staff on this exciting & important public project. You will see in the attached proposal we bring a collaborative team approach to this project to ensure we address all items holistically and that all design solutions are taken into account. Please consider the following while reading this proposal:

#### FAMILIARITY WITH SIMILAR PROJECTS

Our team brings on-the-ground experience and knowledge to this unique project. Members of our our proposed project team have worked on several similar trail design and construction projects as shown through our project examples. Our knowledge will aid in understanding existing conditions and potential issues as well as answer the why and how questions for the current trail layout and configuration.

#### PASSIONATE PROFESSIONALS

WSB has office with mixed groups of professionals in our St. Cloud, Baxter, and Duluth locations. We are fortunate to have staff that each bring varying ideas and perspectives to the table during the design process which ensures a well-thought approach for each design solution. Ron Bray, principal, is an avid recreationalist involving both snowmobiling and ATV/UTV trail riding and has previously spent hours riding ATV's in the Foothills State Forest.

Thank you for this opportunity to propose; we look forward to collaborating with Aitkin County on this exciting project. If you have any questions, please contact Mike Nielson at 320.534.5940 or mnielson@wsbeng.com.

Sincerely, WSB

Michael Melson Mike Nielson, PE

Project Manager

Ron Bray, PE

Principal





## TABLE OF CONTENTS

Firm Overview	.1
Technical Qualifications	2
Project Experience	8
Key Personnel1	3
Cost for Services2	3
Project Scope2	4
References2	9
Cost History2	9





# Forge ahead.



WSB is a design and consulting firm specializing in engineering, community planning, environmental, and construction services. Our staff of over 500 improve the way people engage with communities, transportation, infrastructure, energy and our environment. We offer services in over 25 complementary areas that seamlessly integrate planning, design and implementation. Our coast-to-coast client base is served from 14 offices in four states.

We share a vision to connect your dreams for tomorrow to the needs of today—the future is ours for the making.



Asset Management Systems | Community Planning | Construction Administration | Construction Materials Testing & Inspection |
Design-Build | Economic Development | Environmental Planning & Natural Resources | Environmental Compliance | Geographic
Information Systems | Geohazard Risk Assessments | Geotechnical Engineering | Intelligent Transportation Systems | Landscape
Architecture | Land Development | Management Analysis & Development | Municipal Engineering | Pavement Management/Forensics
| Pipeline | Project Controls | Project Funding | Renewable Energy | Right of Way | Site Validation | Structures | Surveying |
Transportation/Traffic | Visualization | Water Resources | Water/Wastewater



# Technical Qualifications

WSB is a Minnesota owned consulting firm providing services in civil engineering, planning, environmental, and construction.

Founded in 1995. WSB currently has over 500 staff members who are motivated by a desire to meet challenges with new and innovative approaches. Our corporate culture values creativity, long-lasting relationships, and high technical standards. This culture allows us to often our clients expertise that delivers cost-effective, thoughtful, and successful projects, wSE meets our clients' needs with service.

WSB has partnered successfully with our clients on many transportation improvements, large and small, and this experience will help drive our approach on this project.



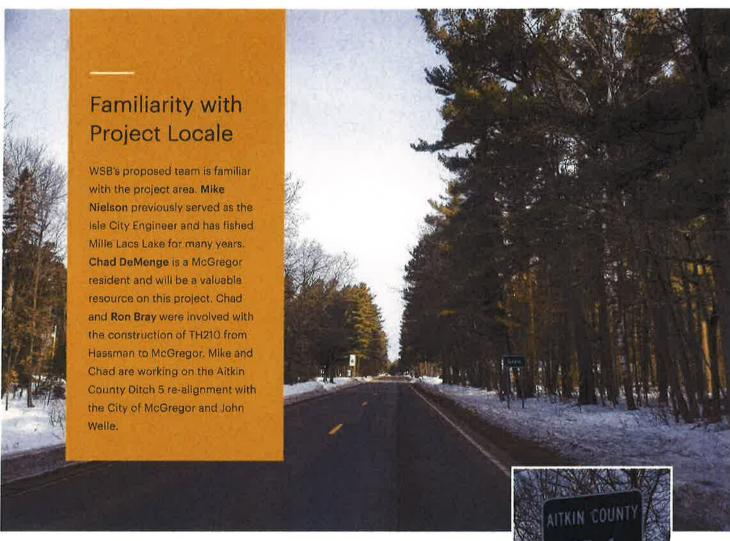




Our proposed team, lead by Ron Bray and Mike Nielson, recently provided the design and construction for Crow Wing County and the MnDNR on the recently completed Cuyuna Lakes Trail-Segment C from Crosby to Deerwood along TH 6/210. During the design of the Cuyuna Trail, we addressed many of the same issues that Aitkin County must address for the completion of the East Mille Lacs ATV Loop Trail. These include environmental, cultural and historic project documentation, and coordination with multiple agencies including MnDOT and Townships. Some of the specific design challenges included creating two directional trails adjacent to highway traffic within a limited right of way crossing numerous wetlands. This project will require several creek crossings which will may require box culvert extensions and possible bridge construction. WSB's structural group has extensive experience with stream crossings and minimizing the cost complete an approved crossing method.

The work recently completed on the Cuyuna
Lakes Regional Trail involved many of the same
environmental and design challenges related to
constructing a trail adjacent to a state highway that
you will experience with this trail development project.
WSB has worked on numerous similar projects and we
are familiar with State and local requirements that will
be important to achieve project success in the eyes of
the stakeholders of the East Mille Lacs ATV Trail. Our
knowledge of the area, combined with our experience
on many similar trail projects, will help Aitkin County
deliver a successful project.

On previous projects where wetlands and poor soils existed adjacent to the highway, MNDOT required all fill areas in wetlands to be surcharged for a period of six months to reduce the chance of trail settlement and adverse impacts to the road due to settling trail fill. WSB has the experience to complete these types of soils corrections and if it is determined that slop failure is a concern and as an alternate will investigate the use of Tire Derived Aggregate (TDA) as light weigh fill to avoid the need for costly and time-consuming soil surcharges.



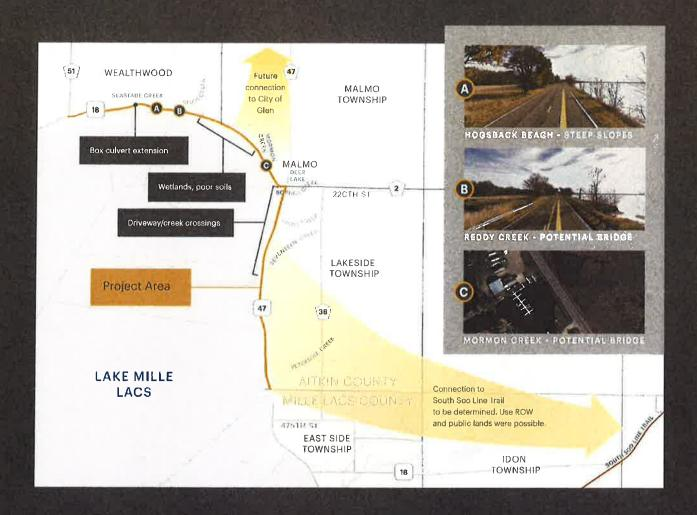
WSB has office locations in St. Cloud and Baxter and can have staff resources available upon request. Our team has the following understanding that Aitkin County will participate in the contract as follows:

- Aitkin County will administer the contract and have final authorization for all design related decisions. The County will provide all available data relevant to the project including GIS information, aerial photos, 2' contours, and NWI rnaps. We understand that Aitkin County staff have significant trail design experience and are willing to collaborate with the consultant on this project.
- Aitkin County staff will work with the client to fully scope the project to ensure that all the concepts are reviewed and evaluated properly.
- Aitkin County and MnDOT will be significantly involved in plan review including but not limited to reviewing alignment, profile, cross sections, drainage, erosion control, wetland mitigation signing striping. As well as soliciting input from the engineering staff, we will solicit input from the maintenance department with regards to drainage, and maintenance issues including driveway approach erosion.

# **Project Understanding**

The Mille Lacs East Connector Loop is proposed to be constructed along the north and east shore of Mille Lacs Lake beginning at CR 51 in Wealthwood and connecting to Malmo along TH 18 and south from Malmo along TH 47 to the Aitkin County Line. These segments are approximately 7.5 miles long and 6.2 miles respectively. Future phases will connect the east side trail to the South Soo Line trail utilizing public lands and public right of way and will connect the East Side Loop to the City of Glen. The alignment for the South Soo Line connection has not been determined and will be evaluated as part of this contract. The map below depicts the trail alignment we understand to be the preferred location. The map also indicates known or potential issues along the corridor that will need to be addressed during preliminary design, environmental documentation, and final design.

The Mille Lacs East Connector Loop represents one of several pieces of the Northwoods Regional ATV Trail System, ultimately connecting to the existing 200 miles of ATV trails.





There has been a substantial amount of investigation and input into the route segments along the north and east side of Mille Lacs Lake. The primary objectives of the Mille Lacs East ATV Trail:

- Perform preliminary design and verification
  of the preferred alignment, including cost
  estimating, for local and state agency
  approval. This must be completed in time
  to utilize the existing \$1.5M bonding money
  to complete construction.
- Obtain county approval of an EAW for the improvements if the total trail length exceeds 25 miles.
- Identify right of way needs and prepare final construction plans and specifications for use in constructing the trail.
- Identify future corridor for connections to Glen and Soo Line South Trail.



# Goals

The following goals for the East Mille Lacs ATV Loop are to construct as much of the proposed trail segments with the available \$1,500,000 state funds and to determine routes for the eventual connect to the City of Glen and the South Soo Line Trail. The East Mille Lacs Loop has the goals of:

- Creation of a safe ATV trail within a trunk highway corridor such that users of all skill levels can utilize the system.
- Extension of the East Mille Lacs ATV Trail an additional 7.5 miles from Wealthwood to Malmo and
   6.2 miles from Malmo to the south County line.
- Connection of the communities of Wealthwood, Malmo, Glen and Isle to promote economic stability and opportunity as a tourist and business destination.
- Provide users with the opportunity to experience the natural and cultural resources of the area by selecting a preferred alignment that connects lakes, wetlands, parks, playgrounds, services, downtown areas, and cultural amenities.
- Use existing highway and street right of way where practical to minimize both cost and impact to adjacent landowners and natural resources.

# **Tasks**

We understand the work anticipated on the project to consist of the following general tasks:

- Geometric layout preparation consistent with MnDOT & DNR standards,
- Alternative analysis to determine impacts and project costs of alternatives.
- Selection of preferred alternative.
- Coordination with/approval from applicable agencies with regard to alignment selection, layout approval, SEE impacts, Project EAW/EIS, construction documents, and permits if the total trail length exceeds 25 miles.
- Environmental investigation and preparation of Project Memorandum in accordance with State standards.
- Field investigations, including topographic survey, soils, wetlands, and utilities.
- Right of way investigation, determination of acquisition needs, and preparation of legal documents for use in acquiring necessary easements and agreements.
- Preparation of final construction plans, specifications, cost estimate, and appurtenant forms in accordance with MnDOT standards to publicly bid and construct the improvements.







PROJECT NAME.	CLIENT	BEFFIN BERIDA	μοιόξα τύμης	RAILROAD Coord./design	KOW SERVICES	BRUKEL	ENVOLVOLVEMENT	BOCHMENTS BOCHMENTS	STIMHE	PAIRTAIRE	CONSTRUCTION BERVICES	LEDERAL CUNDS	SONUT OIL STATE
2019 STREET WIDTOWN GREENWAY TRAIL	MINNEAPOLIS												
BTH & PINECONE	ST. CLOUD, MN	•					0					•	0
BASSETT CREEK BIKE TRAIL	WINNESPOLIS MW	9											
BEEBE LAKE REGIOMAL TRAIL	WRIGHT COUNTY, MN (CITY OF HANDVER)	•	۰		ø	6	0	0		0		0	
CR 19 MULTI-USE TRAIL	HENNEPIN COUNTY, MN (CITY OF HANDVER)	0	9		à		a	· ·	0	o	0	ø	
CRAM 13 (MINTOM)	WASKINGTON COUNTY MR	•					10	0	۰	ø		0	0
CSAH 19 TRAIL	WRIGHT COUNTY, MA (CITY OF HANOVER)	•	0				•		10	0	1		
CSAH 23 TRAIL	CHISAGO COUNTY, MM	0	g		5	e		•	o		•		.0
EAST BUSH LAKE ROAD SIKE TRAIL	REDOMINATION; WW.	•	٠		40		0	(0	13				
EAST RIVER PARKWAY BIKE TRAIL	ST PAUL, MA		0.		- 6	16				-	9	۰	
	STEARING COUNTY, MM		a										
LAKE WOBEGON TRAIL PHASE 3G	TODD COUNTY, SAN		۰			•	Đ	ø	•	•	•		
LAKE WOBEGON TRAIL PHASE 4	STEARNS COUNTY, MN					٠			0		0	0	
LUCE LINE BIXE TRAIL	MINNEAPOLIS/GOLDEN VALLEY MM	۰	0			*		*			٠		
MIBRIGOIPP; RIVER REGIONAL TRAIL « EASTERN SCGMENT	MININGER TOWNSHIP/HANTINGS, MN		0		0	46							
MISSISSIPPI RIVER REGIONAL TRAIL "INVER GROVE ALIGNMENT	INVER GROVE HEIGHTS, MN	٠				9	0	0					
MISSISSIPPI RIVER REGIONAL TRAIL - NORTHERN SEGMENT	SOUTH ST PAUL/INVER GROVE HEIGHTS, MN	9	0	o		0					10		
MISSISSIPPI RIVER REGIONAL TRAIL - 17TH STREET TO SPRING LAKE PARK RESERVE	ROSEMOUNT, MN					٥	٠		٠		•		
PEDESTRIAN PATHWAY BRIDGE OVER 1-94	MONTICELLO, MN	٠			a			•	ø		o	9	
SMAKOPEE PEDESTRIAN BRIDGES	SHAKOPEE MM					٠	•	0			٠		•
TH 95 (NYERCHANGE	No. Hones wynon	۰				a	•	e		a		0	6
THEODORE WIRTH BIKE TRAIL	MINNEAPOLIS/GOLDEN VALLEY MN	٠	0			٠	6	•			0	0	
VICTORY MEMORIAL PARKWAY TRAIL	MINNEAPOLIS MN	8	50		6	th.	0	6		(	9	۰	

PROJECT EXPERIENCE MATRIX

# Cuyuna Lake Trail - Segment C

CLIENT: CROW WING COUNTY

DURATION: DESIGN: 2012 - 2016 | CONSTRUCTION: 2018 - 2019

Segment C of the Cuyuna Lakes Trail is approximately four miles long and provides a non-motorized connection between the Cities of Crosby and Deerwood, roughly along the alignment of Trunk Highway 6/210. Segment C represents one of several pieces of the Cuyuna Lakes State Trail, ultimately stretching from the Paul Bunyan State Trail in Baxter to Aitkin—about 20 miles. The trail was legislatively authorized in 2002 and it is part of the Mississippi River Regional Trail (MRRT) that follows the river through 10 states, from its headwaters in Minnesota to the Gulf of Mexico. When Segment C connects the in-place trail and the completed length increased to approximately 10 miles.

### PROJECT OBJECTIVES:

- Create a safe recreational trail within a trunk highway corridor that encourages users of all abilities and interests to use it as part of a healthy, outdoor lifestyle.
- Extend the existing piece of the Cuyuna Lakes
   Trail an additional four miles, connecting
   regional trail systems and furthering the MRRT.
- Connect the communities of Crosby and Deerwood to promote economic stability and opportunity as a tourist and business destination.
- Provide users the opportunity to experience the natural and cultural resources of the area by selecting a preferred alignment that connects lakes, wetlands, parks, playgrounds, services, downtown areas, and cultural amenities.
- Practical use of existing highway and street right of way to minimize cost and impact to adjacent landowners and natural resources.



WSB performed preliminary design and verification of the preferred alignment, including cost estimating, for local and agency approval. WSB also obtained federal approval of a Project Memorandum for the improvements, indentified right of way needs and prepared final construction plans and specifications.

KEY WSB STAFF: MIKE NIELSON | MIKE MOLITOR

ORIGINAL BUDGET: \$1,674,000

ACTUAL COST: \$1,408,000

REFERENCE: ROB HALL | CROW WING COUNTY | 218.824,1110 | ROB.HALL@CROWWING.US

DAVID SOBANIA | MNDNR | 218.203.4389 | DAVE. SOBINA@DNR.STATE.MN.US

# Lake Wobegon Trail Improvements

CLIENT: STEARNS COUNTY AND TODD COUNTY COMPLETION: 2006

The Lake Wobegon Trail system was completed in phases over nearly ten years. The now completed project extends 46 miles, and is being used by many bicyclists, snowmobilers, roller bladers, hikers, and walkers.

The trail is designed with a 10-foot bituminous paved surface and 2-foot turf shoulders, and the trail system incorporates segments of abandoned railroad lines. Construction also consisted of upgrading the decks and railings on the old rail bridges along with waterway pipe and culvert replacements.

In 2006, the completion of the final phase connected the Lake Wobegon Trail project with a 55-mile long Central Lake Trail system, and now provides additional means of transportation between 18 cities in six counties along a 117-mile transportation corridor.

#### PHASE IIIA (2003), STEARNS COUNTY


WSB performed construction administration for approximately nine miles of trail – from Avon on the west through St. Joseph on the east.

#### PHASE IIIB (2006), STEARNS COUNTY

WSB preformed final design for the 4.4-mile section of the multi-use trail – from the Todd County line to CSAH 17 in Sauk Centre.

#### PHASE IIIC (2006), TODD COUNTY

WSB performed final design and construction administration for the 7.7 miles that stretches into Todd County – from the Stearns/Todd County line to Osakis.





#### PHASE IV (2005), STEARNS COUNTY

WSB preformed final design and construction administration for the 3.8 mile segment – from an existing trail head in Holdingford northeasterly to the Morrison County Line.

KEY WSB STAFF: MIKE NIELSON, MIKE MOLITOR

ACTUAL COST: \$2,168,000

REFERENCE: JODI TEICH | STEARNS COUNTY | 455 28TH AVE S | WAITE PARK, MN 56387 | 320.255.6180 | JODI. TEICH@CO.STEARNS.MN.US

## CR 19 Multi-Use Trail

CLIENT: HENNEPIN COUNTY/CITY OF HANOVER
DURATION: DESIGN: 2011 - 2013 | CONSTRUCTION: 2015



WSB completed the environmental documentation, preliminary and final design, specifications, bidding documents, and construction staking, observation, and administration. The funding for this project was requested by Hennepin County on behalf of the City of Hanover because Hanover is not a State Aid City.

Work included design of 1.75 miles of multi-use path adjacent to Hennepin CR 19 from the Historic Bridge Crossing over the Crow River east past a mixed land use that includes residential, agricultural, and park land adjacent to an existing trail segment on Hennepin CR 19. This project includes the construction of a 10-foot-wide bituminous trail along this section of CR 19.

WSB completed a preliminary design to determine right of way needs and identify any design exceptions, wetland impacts, and utility relocations that may be required.

To enhance the design of this project, WSB used a 3D software to better identify interferences and design issues and used the 3D renderings and video logs for public engagement to help the public understand how the trail will look when completed.

KEY WER STAFF MIKE NIELSON, ANDI MOFFATT, MIKE MOLITOR

ORIGINAL BUDGET: \$877,258

ACTUAL COST: \$869,772

REFERENCE: DANIEL BUCHHOLTZ | FORMER CITY
ADMINISTRATOR | HANOVER | 763.784.6491 |
DBUCHHOLTZ@SLPMN.ORG

# Key Personnel

WSB has assembled a team of qualified professionals – experts with the skills required to successfully deliver a project such as the Cuyuna Lakes Trail Segment C project.

From data collection to environmental documentation to transportation design, each team member brings their specific experience in all the various project aspects into WSB's collaborative environment. The result is design decisions that can secure stakeholder participation and necessary right of way, federal compliance, can be approved and permitted by governing agencies, and can obtain municipal consent through public and agency involvement.

# MEET THE TEAM Altkin County Ron Bray, PE PRINCIPAL Mike Nielson, BE PROJECT MANAGER Kevin Kruger, PE Mike Molitor DESIGN ENGINEER DESIGN TECHNICIAN Jack Corkle, AICP, PTP Alison Hardwood ENVIRONMENTAL WETLAND PERMITTING DOCUMENTATION Chad DeMenge, PE Kyle Klasen, PLS CONSTRUCTION SERVICE SURVEY MANAGER Penny Rolf, SR/WA, R/W-NAC, R/W-RAC RIGHT OF WAY



### Ron Bray, PE

PRINCIPAL

Ron has over 37 years in transportation and construction services as a project manager/principal. He has experience with roadways, bridges, complete streets and trail design, along with planning, traffic analysis, geometric layout, design of roadways and bridges, constructions services, and nine years of service at MnDOT. He has extensive experience with public hearings and the public involvement process. Ron is well versed with current design standards, the Highway Project Development Process established by MnDOT, and state and federal regulations. He has completed several federally funded projects for MnDOT, counties, and municipalities in both project development and construction. He is an avid recreationalist involving both snowmobiling and ATV/UTV trail riding and has previously spent hours riding ATV's in the Foothills State Forest. The projects highlighted below all included a Complete Streets Approach to the final design and construction.

SERVICE GROUP: Transportation

REGISTRATION: Professional Engineer

MN #18327

EDUCATION:
Bachelor of Science
in Civil Engineering,

University of Minnesota

MEMBERSHIPS + RECOGNITIONS:

Systematic

Development of
Informed Consent

MnDOT Hear Every Voice

OSHA 10-Hour Construction Safety & Health

#### CSAH 77 Reconstruction | Lake Shore, MN

CLIENT: CASS COUNTY

Ron was the project manager on this \$5.5 million four-mile reconstruction project along Gull Lake in a highly-developed context-sensitive corridor. The design of CSAH 77 included new pavement, curb and gutter areas, a review of drainage improvements along the corridor, and improvements to pedestrian access along the corridor by coordinating with the trail project team. The area located on the west side of Gull Lake in the City of Lake Shore is highly developed, with numerous small lots both on Gull Lake and on the west side of CSAH 77. The project required a complete streets solution for a mix of recreationalists and motorists in a summer tourist environment.

#### CSAH 3 (Second Street North) | Sauk Rapids, MN

CLIENT: BENTON COUNTY

Ron served as the project manager and led the public involvement efforts on this project that included \$6 million in construction cost and was the 2017 Minnesota County Engineers Association Project of the Year. The project involved the reconstruction of a one-mile expansion that included four lanes with roundabouts, trails, sidewalks providing a complete streets approach. Ron oversaw the project from concept to construction. It included the relocation of 19 homes along the corridor and nearly \$5 million of right of way acquisition cost.

#### Reconstruction of College Drive | Brainerd, MN

CLIENT: CITY OF BRAINERD

Ron oversaw this complete street redesign project. Improvements included roundabouts at Mississippi River Parkway, Southwest Fourth Street and South Fourth Street; a stop light at Quince and South Fifth streets; repaving Quince Street to South Sixth Street; trails; sidewalks; bridge improvements; pedestrian crosswalks, flashers and deterrents; lighting improvements; and a road to accommodate the apartment buildings. The expanded roadway stretched from Crow Wing County Road 48 to South Fourth Street; reconstruction of College Drive and Crow Wing County Road 48 intersection.



### Mike Nielson, PE

PROJECT MANAGER

Mike is a registered professional engineer with over 30 years of diverse municipal and general civil engineering experience, relating to all phases of trail designs that include wetland impacts, tree removal, water crossings and right-of-way acquisition. He is an experienced project manager responsible for the planning, coordination, design, and construction administration of a wide variety of municipal, transportation and trail projects. Mike has completed trail design and construction for the Cuyuna Lakes Trail-Segment C, for Crow Wing County, several segments of the Wobegon Trail for Stearns and Todd Counties, and trail projects for the cities of Hanover and St. Michael.

SERVICE GROUP:
Municipal

REGISTRATION: Professional Engineer MN #23623 WI #28060-006

EDUCATION:
Bachelor of Civil
Engineering, University
of Minnesota, 1991

#### Cuyuna Lakes Trail - Segment C | Crow Wing County, MN

CLIENT: GROW WHIT COUNT/MYONE

DURATION: 20% 2019

WSB was selected by Crow Wing County to complete the final design services for the Cuyuna Lakes Trail Segment C adjacent to TH 6/210 from Crosby to Deerwood, MN. The project included the design of a multi-use trail to promote economic stability and opportunity as a tourist and business destination. The trail design involved fitting the trail within the existing TH 6/210 right of way and traversing four wetlands that required surcharge fill to minimize future settlement. The trail design did require permanent and temporary easements that were obtained by the DNR Staff. Due to easement acquisition issues, design changes were required to relocated and shorten sections of the trail.

Following the final design, WSB was selected by the DNR provide the construction administration and construction oversight on the project. Mike Nielson was the Principal in Charge, assisted by Chad DeMenge as the project Manager. Through value engineering WSB was able to reduce the overall project cost of the project by eliminating a watermain replacement and ultimately saving \$147,000 The project will be completed in the spring of 2019 and will come in under budget.

#### Lake Wobegon Trail Improvements | Stearns and Todd County, MN

CLIENT: STEARNS COUNTY/TOOD COUNTY

DURATION: 2006

Mike was the lead design engineer for Phase 3C of the multi phase Wobegon Trail Project. This project included federal funding, project memorandum, project design, landowner, and stakeholder coordination, critical schedule. Mike has been the lead engineer for three segments of the multi phase Wobegon Trail Project. This project included federal funding, multiple agencies, landowner, and stakeholder coordination.



### Kevin Kruger, PE

DESIGN ENGINEER

Kevin has been a Graduate Engineer in WSB's Municipal Group for four years. Throughout his experience, he has worked with municipal clients in preparing feasibility reports, preliminary design, final design, project management, and construction inspection on a variety of projects. He has been assisting the City of Rogers as an in-house engineer with various projects throughout the City. He is also knowledgeable in the use of various engineering software, including Civil3D and ArcGIS. Kevin has experience with various municipal projects that include sanitary sewer, watermain, storm sewer, drainage, roadway construction, and site grading.

SERVICE GROUP:

Municipal

**REGISTRATION:** 

Professional Engineer MN #57791

**EDUCATION:** 

Bachelor of Science in Civil Engineering, North Dakota State University, 2015

MEMBERSHIPS + RECOGNITIONS:

APWA - Outstate
Development
Committee member

Hassan Elementary Trail Extension | Rogers, MN

CLIENT: CITY OF ROGERS

PROJECT DURATION: JUL. 2019 - SEP 2019

The project was a trail extension along a ditch and wetland in a residential area. The project consisted of a 1600-foot-long bike and pedestrian trail. Kevin assisted in plan and specification review as well as construction inspection. The project was along a County road and included funding from several sources that needed to be consulted on the design.

Great Northern Trail | Princeton, MN

CLIENT: CITY OF PRINCETON

PROJECT DURATION: OCT 2018 - OCT 2019

The project consisted of a bituminous trail extension that extended through the City of Princeton and consisted of four separate segments. The trail had a total length of just over a mile and included easement and right-of-way acquisition along the entirety of the project length. Kevin had a role of preliminary design and preparing for meetings with the stakeholders of the project.

Arbor Lakes Parkway and 73rd Avenue Street Reconstruction | Maple Grove, MN

CLIENT: CITY OF MAPLE GROVE

PROJECT DURATION: AUG 2018 - OCT 2019

The project consisted of two state aid streets that received storm sewer improvements, full curb and gutter replacement, trail replacement and street replacement. The project had two collector streets with a high volume of traffic with a trail that was adjacent to the roadway. Kevin was the lead on the design, specifications, preliminary and final cost estimates and working with the residents and businesses to discuss potential construction conflicts.



### Mike Molitor

DESIGN TECHNICIAN

Mike has a diverse background in computer aided design (CADD) including the use of MicroStation, Geopak SS4, OpenRoads Designer, and AutoCAD Civil3D. He has a working knowledge of Windows operating systems and dos operating systems. Mike provides detail design and data management services for infrastructure engineering projects and reports to assist the design engineer. He is responsible for design, CADD drafting, machine control data preparation, and quality control of a variety of infrastructure design projects. Mike is also proficient in the use of conceptstation, a conceptual design software that has 3D rendering, visualization, and cost estimating capabilities to analyze several design concepts quickly.

#### SERVICE GROUP:

Transportation

#### **EDUCATION:**

Technical Degree - Civil Engineering Technology, St. Cloud Technical College, 1996

General Course Work, St. Cloud State University, 2002

#### Lake Marion Trail Project | Burnsville, MN

CLIENT: CITY OF BURNSVILLE
PROJECT DURATION: 2019 = 2029

Mike was involved in the preliminary and final design and plans for a 2.5 mile bike trail that consisted of on and off road trail design including a mile long board walk over a wetland and a bridge underpass.

#### CSAH 77 (Interlachen Road) | Cass County, MN

CLIENT: CASS COUNTY

PROJECT DURATION: 2015 - 2017

Mike was involved in the preliminary and final design for the reconstruction of a two lane county road with two mile of off road trail and two miles of on road trial.

#### Lake Wobegon Regional Trail | Stearns and Todd County, MN

CLIENT: STEARNS COUNTY/1000 COUNTY

PROJECT DURATION: 2006 | 2008

Mike assisted in the final design on sereval section of the regional trail system that converted existing rail road grades to paved trails.



### Jack Corkle, PTP, AICP

ENVIRONMENTAL DOCUMENTATION

Jack has over 20 years of experience and has served as project manager or lead staff on complex, and oftentimes controversial studies and environmental documents involving local, regional, state, and federal agencies, stakeholders, and public interest groups. Regarding studies, she has completed or overseen the development of technical analyses related to safety, mobility and capacity, access, functional classification, transit, pedestrian and bicycle movements, freight, land use, social/ economic/and environmental impacts, and alternatives comparison. Regarding environmental documents she has completed state environmental assessment worksheets (EAWs) and scoping documents. She has also completed federal project memos, environmental assessments and is involved in an environmental impact statement. Jack has also been heavily involved in grant writing, securing over \$120 million in funding for her clients.

#### SERVICE GROUP:

Transportation

#### REGISTRATIONS:

Professional Transportation Planner # 111

American Institute of Certified Planners (AICP)

#### **EDUCATION:**

Master of Planning, University of Minnesota, 1999

Bachelor of Arts in Political Science and Public Administration, Augustana College, 1996

### West River Parkway & James I. Rice Trails Project Memo | Minneapolis, MN CLIENT: MINNEAPOLIS PARK AND RECREATION BOARD

Jack prepared the Project Memorandum for these federally funded trails within the Minneapolis Grand Rounds. The project replaced existing shared use trails with the reconstruction of portions of those trails, as well as segments that were split from the current alignment and were assigned specifically for bicyclists. There were also a few sections of new use for just pedestrians. Environmental issues on the project included historic and archaeological resources.

#### Dean Parkway Trail Project Memo | Minneapolis, MN

CLIENT: MINNEAPOLIS PARK AND RECREATION BOARD

Jack prepared the Project Memorandum for this federally funded trail within the Minneapolis Grand Rounds. The project replaced an existing trail and incorporated additional alignments for pedestrians and separate facilities for bicyclists within portions of the project area. The project also included reconfiguring a couple of street intersections to provide better separation between motorized and non-motorized users. Environmental issues on the project included historic resources.

#### Blackdog Trail Project Memo | Burnsville, MN

CLIENT: CITY OF BURNSVILLE

Jack prepared the Project Memorandum for this federally funded trail. The project location was along the Minnesota River in an area with many wetlands and in a floodplain. The trail was primarily located on property owned by Xcel Energy and US Fish and Wildlife. A Programmatic Net Benefits Section 4f document was required for this project due to its location on US Fish and Wildlife property. In addition to Section 4f impacts, the project also had wetland, floodplain, contaminated property, and threatened and endangered species impacts and mitigation.





### Alison Harwood

WETLAND PERMITTING

Alison has been a senior environmental scientist and certified wetland delineator for over 10 years. Alison's performed numerous wetland delineations across Minnesota using the 1987 Corps of Engineers delineation manual methods. In addition to wetland delineations, Alison has led alternatives analyses in terms of wetland impact review, led wetland avoidance and minimization studies on numerous projects, and identified mitigation options when impacts are unavoidable. She has frequently used this data to complete the permit applications necessary to obtain US Army Corps of Engineers Section 404, Wetland Conservation Act (WCA), DNR Public Water, Watershed District, and NPDES approvals. Alison has completed Environmental Assessment Worksheets (EAWs) necessary to comply with Minnesota Environmental Policy Act (MEPA) requirements.

#### SERVICE GROUP:

Environmental Planning & Natural Resources

#### REGISTRATION:

Certified Wetland
Delineator #1238

#### **EDUCATION:**

Master of Science in Biology, Minnesota State University - Mankato, 2009

Bachelor of Science in Biology, South Dakota State University, 2005

### MEMBERSHIPS + RECOGNITIONS:

Wetland Professionals Association WTS Minnesota Women of Renewable Industries and Sustainable Energy

#### CSAH 12 (Manning Avenue to Owens Street) Project | Stillwater, MN

CLIENT: WASHINGTON COUNTY

PROJECT DURATION: GOV (GT) - SEAT FORE

Alison managed the wetland delineation and obtained the WCA, BWSR Road Bank, Section 404, DNR, and watershed district approvals for this project. The project involved the reconstruction of CSAH 12 from CSAH 15 (Manning Ave.) to CSAH 5 (Owens St.) in the City of Stillwater and Stillwater Township. Trails were also constructed along the roadway.

### I-35W Bridge Replacement over Minnesota River Project | Burnsville, MN CLIENT: MNDOT METRO DISTRICT

PROJECT DURATION: MOV 2017 JUN 2018

Alison led the permitting effort for the I-35W bridge replacement project, which consisted of replacement of the I-35W bridges over the Minnesota River with new bridges on a slightly new alignment. Permit approvals were received from the US Army Corps of Engineers, MnDOT (for Wetland Conservation Act), Pollution Control Agency (NPDES and Section 401 Certification), US Coast Guard, and Nine Mile Creek Watershed District, and Lower Minnesota River Watershed Management Organization.





### Kyle Klasen, PLS

SURVEY

Kyle is a Professional Land Surveyor with more than 25 years of experience, including 15 years for the Minnesota Department of Transportation. As the Survey Group Manager, he ensures quality control from the initial base mapping and design survey through final construction staking. Kyle manages 14 survey crews and 8 office technicians on transportation, county, and municipal highway projects. He is an experienced MicroStation/GEOPAK user and trains WSB staff on this operation. His CADD abilities and use of design files ensures adhering to all CAD standards and quality staking on all projects. Kyle also leads WSB's efforts to be leaders in survey technologies and processes. He has developed 3D machine control surface models for contractors in the five-state region which increased workflow and held projects to the design plan.

SERVICE GROUP:

Survey

**REGISTRATION:** 

Professional Land Surveyor MN #44606, IA #20601, ND LS-7446

EDUCATION:

Bachelor of Science, St. Cloud State University, 1994 TH52 | Becker, Mahnomen, and Polk Counties

CLIENT: MNDOF DISTRICT 4 AND DISTRICT 2
PROJECT DURATION: APR 2017 - DEC 2017

WSB's survey group performed design surveys along TH 59 for the design of 38 miles of mill and overlay, widening, turn lanes, and a new trail in the City of Mahnomen. WSB crews utilized a two-person crew for the data collection. GPS was used for rural data collection and total stations for urban sections for ADA design. WSB's survey office staff computed the right-of-way alignments and right-of-way along TH 59. Through the City of Mahnomen, survey crews staked the right-of-way monuments computed from old partial subdivision acquisition. Approximately 18 PLS corners were researched and located along this corridor for replacement after construction. Kyle's role on this project was to manage all survey operations and coordinating critical tasks to meet project deadlines, specifications, and deliverables. He computed MnDOT right-of-way alignments and right-of-way, parcel files, and exhibits for acquisition.

#### TH14 Design Build | Owatonna, MN

CLIENT: MNDOT DISTRICT 6

PROJECT DURATION: APR 2018 NOV 2019

District 6 selected WSB to perform the work associated with acquiring 68 parcels for an accelerated design build project on TH14 from the Dodge/Steele County line to Owatonna. Kyle computed existing Right of Ways, alignments and spotting certificates of Title to generate the project workmap. This project is broken into 3 package deliverables to Waters Edge Right of Way group for platting. Submittals include MicroStaion workmap and gpk with existing Right of Way chains, proposed Right of Way chains, PLS Corners, parcels containing associated takes, parcel sketches and output parcel files for appraisers. Kyle researched highways documents and construction plans that were not shown in the Certificates of Title to computing Dodge County Road Right of Ways.



### Chad DeMenge, PE

CONSTRUCTION SERVICE MANAGER

Chad has successfully administered numerous construction projects varying by type and delivery method over his 17-year career. He has experience with urban and rural grading and reconstruction projects as well as many other complex highway and bridge projects. In 2016 Chad was hired by WSB, where he has worked as a Construction Quality Manager and Project Engineer on both Design-Build and Design-Build projects. Prior to WSB, Chad worked for MnDOT Districts 1 and 3 as Resident Construction Engineer, administering nearly \$150M in construction projects. Chad fully understands the methodology behind both the design and desired performance of the final project.

#### SERVICE GROUP:

Construction

#### **REGISTRATION:**

Professional Engineer MN #45854 ND #27818

#### EDUCATION:

Bachelor of Science in Civil Engineering, North Dakota State University, 2002

#### **CERTIFICATIONS:**

Aggregate Production Bituminous Street I & II Grading & Base I Construction Site Management

#### Cuyuna Lakes Trail - Segment C | Crow Wing County, MN

CLIENT: GROW WING GOUNT/MNDNR
PROJECT DURATION: TUN 2018 - PRESENT

Chad was the Project Engineer for this 2.5 mile, \$1.7M grading and paving project which included storm sewer and watermain construction. He performed contract administration requirements and documentation according to State Aid Standards for MnDNR, or project client. He was responsible for supervising inspection and testing staff, and assuring the contractor was in compliance with standard specifications, plans, and provisions.

#### Twin Ports Interchange | Duluth, MN

CLIENT: MNDOT DISTRICT 1

PROJECT DURATION: AUG 2019 - PRESENT

Chad is the MnDOT Construction Project Manager reporting directly to the MnDOT Major Projects Office for this \$340M federally funded interchange project. The project will replace 35 bridges and reconstruct I-35/I-535/Hwy 53 interchange to improve safety and provide access for oversize and overweight loads. Chad's current responsibilities include administration of building demolitions, constructability reviews, test-section and instrumentation installation as well as staging review and preparing special provisions.

#### CR 106, 112, and 151 Improvements | Milaca, MN

CLIENT: MILLE LACS COUNTY

PROJECT DURATION: APR 2019 - AUG 2019

The \$7.5M project included approximately six miles of grading, widening, and paving of two-lane roadways in Mille Lacs County. Chad was the Construction Project Engineer, reporting directly to the Mille Lacs Engineer. This Locally -funded project was administered in accordance with State Aid practices and requirements and involved involved grading, widening, aggregate base, storm sewer, drainage improvements, cement-treated subgrade, and bituminous paving.





### Penny Rolf, SR/WA, R/W-NAC, R/W-RAC

RIGHT OF WAY

Penny has been exclusively devoted to acquiring right-of-way and providing relocation services for MnDOT, WisDOT and counties and cities in Minnesota and North Dakota. Penny's acquisition knowledge and experience has earned the trust of the property owners, resulting in a high percentage of settlements that are fair to all parties. Her work on relocation projects has included commercial, agricultural and residential properties for owners and tenants. Her training includes multiple IRWA Advanced Courses and FHWA courses on right-of-way acquisition and relocation.

### SERVICE GROUP:

Right of Way

#### **REGISTRATION:**

ND Real Estate Broker License #9635 MN Real Estate Broker License #20596830 Notary Public: ND, MN, WI

### MEMBERSHIPS & RECOGNITIONS:

IRWA – SR/WA, R/W RAC, R/W NAC IRWA Region 3 – Chairperson (2018-2020)

#### Twin Ports Interchange Project | Duluth, MN

CLIENT: MNDOT DISTRICT 1
PROJECT DURATION: PRESENT

Penny is serving as the project manager and acquisition agent for MnDOT on this project. Easement and fee acquisitions are being acquired for MnDOT to allow them to construct pavement repair, ADA ramp upgrades, bridge replacement rechanneling of Miller/Coffee Creek, storm sewer work and other related project work. WSB's right of way staff are acquiring right of way over 31 parcels involving residential, commercial and railroad parcels. Due to the fact that Duluth is a busy port city, railways are common and are impacted in multiple locations with BNSF and Union Pacific as the main railroads we are working with as part of this project.

### Hwy 14 Preliminary Design and Right-of-Way Acquisition | Claremont to

Dodge Center, MN

CLIENT: MNDOT DISTRICT 6
PROJECT DURATION: PRESENT

Penny, serving as the right-of-way lead, is providing turnkey services on this project including project management, design, preparation of right-of-way packages, appraisal coordination, obtaining updated title work, field title reports, and direct purchase negotiations. This project involves the construction of a new alignment of TH 14 that impacts 64 different properties. Of those properties, 41 are agricultural properties ranging from 20 to over 320 acres. Many of these parcels have farm fields that are being divided by the new alignment resulting in uneconomic remnants, changes in accesses to fields, triangulation and severance damages.

The County has indicted that they understand that completing a cost of services at this time is difficult due to unknown design issues. Trail design and construction services related to trails can range from 15% to as high as 30% of the construction cost depending on the complexity and number of alignments that need to be evaluated. Upon selection, WSB will work out a well defined scope of services with the County and provide a cost to provide those services.

TEAM MEMBER	RATE
RON BRAY, PE	\$192
MIKE NIELSON, PE	\$172
KEVIN KRUGER, PE	\$120
MIKE MOLITOR	\$146
JACK CORKLE, PTP, AICP	\$182
ALISON HARWOOD	\$152
KYLE KLASEN, PLS	\$192
CHAD DEMENGE, PE	\$172
PENNY ROLF, SR/WA, R/W-NAC, R/W-RAC	\$182

\*Hourly rates listed are for the key personnel of each group. The majority of the work will be completed by staff with lower billing rates.

#### 2020 RATE SCHEDULE

	BILLING RATE/HOUR
PRINCIPAL   ASSOCIATE	\$152 - \$192
SR. PROJECT ENGINEER   SR. PROJECT MANAGER	\$152- \$192
PROJECT MANAGER	\$135 - \$150
PROJECT ENGINEER   GRADUATE ENGINEER	\$90 - \$146
ENGINEERING TECHNICIAN   ENGINEERING SPECIALIST	\$58 - \$146
LANDSCAPE ARCHITECT   SR. LANDSCAPE ARCHITECT	\$70 - \$150
ENVIRONMENTAL SCIENTIST   SR. ENVIRONMENTAL SCIENTIST	\$58 - \$146
PLANNER   SR. PLANNER	\$70 - \$150
GIS SPECIALIST   SR. GIS SPECIALIST	\$70 - \$150
CONSTRUCTION OBSERVER	\$95 - \$120
SURVEY	
ONE-PERSON CREW	\$149
TWO-PERSON CREW	\$196
THREE-PERSON CREW	\$211
OFFICE TECHNICIAN	\$53 - \$94





### Approach, Methodology, and Deliverables



Our approach to the East Mille Lacs Loop project delivery combines our understanding of the desired process and the milestones with our collective experience in the planning, funding, and design of many similar trail projects. Our team understands how the processes of public/agency coordination, environmental documentation, and trail design work together within the project timeline to successfully deliver these trail segments.

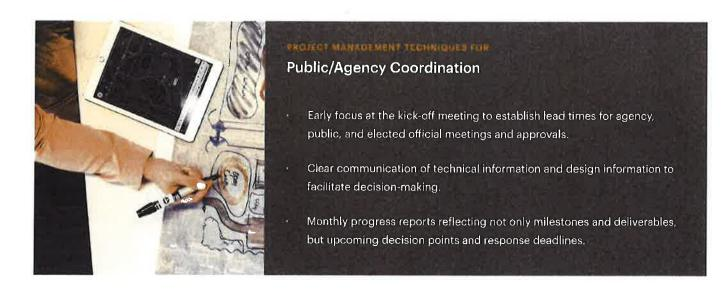
A brief description of our approach to each work type follows, including project management techniques we will apply to each.



### Public Agency/Coordination

Streamlining the alternative selection process from the outset of the project is the key to meeting the schedules for environmental review and permitting deadlines. The kick-off meeting will need to be comprehensive in terms of potential alternatives and available data.

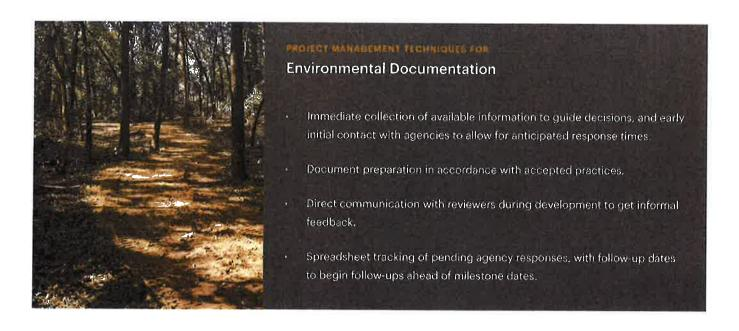
Understanding the approval process for agencies and elected officials is also key, as well as setting agency coordination meetings and a public meeting. Both of these meetings need to happen in early April so consensus can be obtained on the selected alternative. If we get too far down the path and appear to make selections and decisions prior to public and agency input, consensus will be difficult to achieve. Once the alignment has been selected, agency coordination for PM preparation, plan approval, and permitting can proceed at appropriate intervals over the remainder of the project.





### **Environmental Documentation**

Our approach to EAW preparation is based on following the procedures laid out by MnDOT and the EQB, as that is the easiest way to secure approval. Through our experience, we are also aware of not only shifts in regulatory requirements, but also in priorities of the reviewers. WSB frequently contacts the state reviewers to discuss our process and to receive informal direction. We anticipate where the state agencies will focus their attention, which are often areas that are relatively minor to local agencies and reviewers. We begin the investigation process early using available information, forming key guiding decisions from the outset. Specific impacts and their mitigation are planned to be finalized later in the year, once spring thaw allows for field investigations. By that time, there will be no surprises in terms of environmental issues, only final confirmation of anticipated issue resolution.



### Trail Design

The trail design will initially focus on rapid analysis of alternatives, developing trail alignments and profiles that conform to design guidelines, applying cross-sections, determining impacts, and estimating costs. Concept or alternative design analysis is necessary to identify possible options available for a project site requiring an improvement. In the past, engineers and designers would sketch concepts using design software used in detail design. Drawings would often take two to three weeks, depending upon the drafters level of experience. Concept Station is a Bentley product meant for concept development stage of the project. OpenRoads Concept Station expedites a project by rapidly creating conceptual designs and improving decision-making process. The software reduces concept design development time down to days, instead of weeks, and would produce concept images and high-level cost estimates concurrently. Different alternatives can be analyzed quickly providing better means for a project team to understand which design would be the appropriate design to use for a project.

Once an alignment is selected, a full geometric layout will be prepared that provides the level of detail required for approval by Aitkin County, MnDOT and other stakeholder agencies. This milestone is key in the process, as it solidifies not only the basis for final plans and permits, but for right of way needs and acquisition. We propose that this layout approval be accomplished with the agreed upon schedule, so subsequent field investigations can be focused and efficient on the specific alignment. Plans and specifications will be prepared to Aitkin County and MnDOT standards. We will confirm permitting requirements early in the final design process, which will result in a smooth path to approval as final construction documents are completed.



#### PROJECT MANAGEMENT TECHNIQUES FOR

#### Trail Design

- Rapid determination of alignments and profiles so impacts, and alternative selection can be accomplished.
- Early coordination with MnDOT & DNR reviewers so layout components, process, and expectations of both parties are confirmed.
- Preparation of layouts and construction documents with strict adherence to requirements and standards to facilitate approvals.
- Formal comment response tables to simplify review of modified materials.
- Focus on accuracy of property information so future legal acquisition documents are prepared efficiently and without question as to ownership and needs.
- Early coordination with permitting agencies to confirm process and anticipated review times/responses relative to the Mille Lacs East Loop trail project.



### **Deliverables**

#### **PROJECT MANAGEMENT**

- Progress Reports
- Invoices
- Meeting Materials:
   Announcements, Agendas,
   Minutes, and Exhibits
- Public Involvement Plan

#### DATA COLLECTION

- Topographic Base Map
- Existing Right of Way Map
- Inplace Utility Map
- · Soils Report
- · Wetland Delineation Report
- Floodplain Mapping
- · Stormwater Management Plan

### ANALYSIS AND SELECTION OF PREFERRED ALTERNATIVE

- Letter Confirming Alternatives
- Alignment/Profile of Each Alternative
- Draft and Final Memorandum
   Describing Impacts and Selection of
   Preferred Alternative

#### LAYOUT AND LIMITS

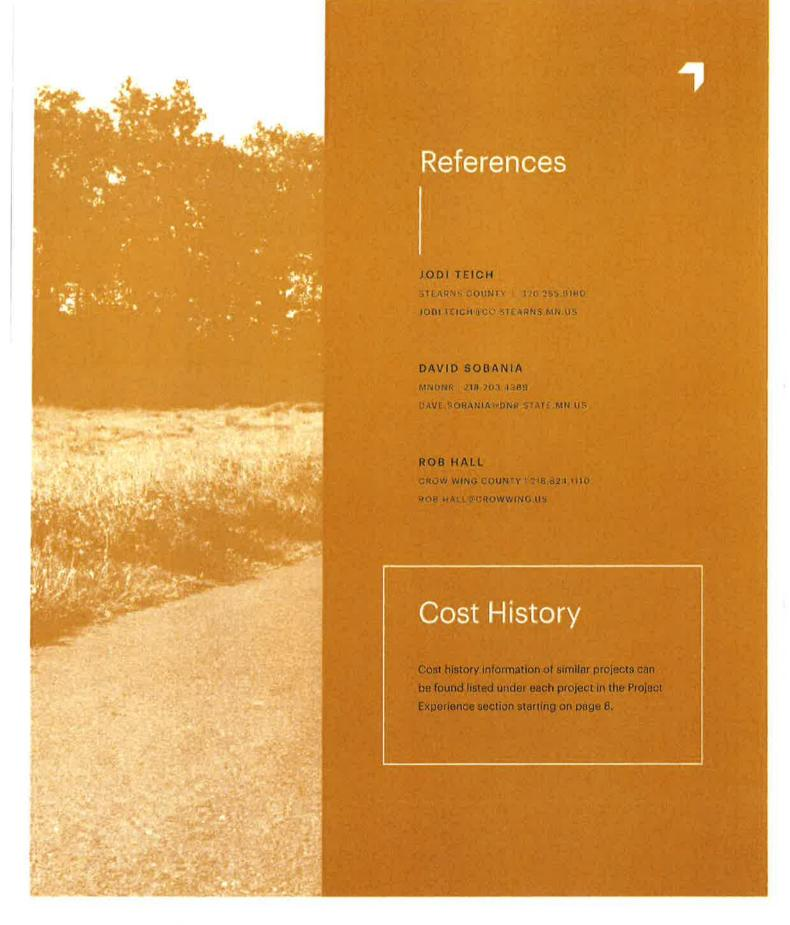
· Final Geometric Layout

### ENVIRONMENTAL DOCUMENTATION

- Agency Letters
- Purpose and Need Statement
- · Draft and Final EAW

# FINAL DESIGN, SPECIFICATIONS AND ESTIMATE

- Construction Plans (60%, 95%, and Final)
- Specifications (Final)
- Cost Estimates (60%, 95%, and Final)
- Permit Applications and Approved Permits for Construction




# Proposal for Professional Services Northwoods Regional ATV Trail System Mille Lacs—Malmo East ATV Loop Project

Aitkin County, Minnesota







March 6, 2020



### **Table of Contents**

**—**р.**1**—

Firm Overview

**—р.2**—

Project Understanding & Timeline

**—**р.**3**—

Similar Projects

**—р.9**—

Project Personnel

**—**р.**13**—

Hourly Rates

March 6, 2020

Ross Wagner
Aitkin County Government Center
307 2nd Street NW #316
Aitkin, MN 56431

Re: Proposal for Professional Services

Northwoods Regional ATV Trail System

Mille Lacs-Malmo East ATV Loop Project



Brainerd/Baxter 7804 Industrial Park Road PO Box 2720 Baxter, MN 56425-2720

WidsethSmithNoiting.com

Dear Mr. Wagner and Members of the Selection Committee:

Aitkin County is taking the next exciting step to develop a first-class network of ATV trails to connect the east and north sides of Mille Lacs Lake to the Northwoods ATV Trail System. With its wide-ranging expertise, Widseth Smith Nolting's team is ready to work as your partner in scoping, designing, bidding, and overseeing the construction of this new 58-mile trail. With 45 years of experience providing engineering and design services on a range of trail projects, as well as our history of working with Aitkin County, WSN is well suited to complete this project. Our team offers:

**Experience.** WSN has designed trails for the DNR, several counties and communities, and private organizations throughout Minnesota, including Aitkin County, Alexandria, Baxter, Bemidji, Crookston, Crosslake, and the Cuyuna Lakes area. Our work with Aitkin County has included many projects involving section corner remonumentation, preliminary design surveys, engineering, and bridge design services.

**Team Partner.** Rounding out our team's expertise will be Duluth Archaeology Center. DAC's extensive experience includes working with state and county highway departments, various other public entities, and small private firms and individual developers. They have successfully collaborated with Aitkin County Highway Department on roads and the Mesabi Trail.

**Multiple Disciplines.** WSN has extensive experience in civil engineering, structural engineering, land surveying, environmental services, geospatial services, and architecture—all in-house. Our multi-discipline team represents the components needed to accompany Aitkin County throughout this project.

**Familiarity with Requirements.** Our team of engineers and technicians has extensive knowledge in many types of trail design and construction methods using the Minnesota Department of Natural Resources Trail Planning, Design and Development Guidelines. We bring expertise in planning, design, construction observation, and contract administration along with a familiarity with construction practices, scheduling and team communication

Aitkin County has developed miles of trails, and the Minnesota bonding funds offer an opportunity to add this significant expansion, bringing trail users into even more communities. As Aitkin County residents and outdoors enthusiasts, we are personally committed to working as your partner, exchanging ideas and relying on each others' expertise, as we bring this extension to reality. We look forward to working alongside you on this project!

Sincerely,

WIDSETH SMITH NOLTING AND ASSOCIATES, INC.

1

Chad Conner, LS, CFeds, Vice President

Principal in Charge | Land Surveyor

Tony Pohl, PE

Project Manager | Civil Engineer



### Firm Overview

#### Vibrant Design. Integrated Systems. On Budget. On Time.

Good roads, clean water, safe bridges, dynamic spaces, and robust communities are central to our quality of life. Founded in 1975, Widseth Smith Nolting supports our communities through engineering, architecture, land surveying, and environmental services throughout the Upper Midwest. With more than 200 employees working from nine locations, our team offers a complete package of services to take your project from concept to completion. Our services include:

- · Civil Engineering
- Structural Engineering
- Water Resources
- · Environmental Services
- Land Surveying
- Geographic Information Systems (GIS)
- Architecture
- · Landscape Design

- Interior Design
- Mechanical Engineering
- Electrical Engineering
- Electric Distribution / Transmission
- Funds Development
- Communications
- Planning



#### Chad Conner, LS, CFedS, VP

Principal in Charge | Land Surveyor Chad.Conner@wsn.us.com 218.316.3632

#### Tony Pohl, PE

Project Manager | Civil Engineer Tony.Pohl@wsn.us.com 218.316.3640

7804 Industrial Park Road
Baxter, MN 56425
t1218.829.5117 | f1218.829.2517

WidsethSmithNolting.com

Our team can provide aerial mapping or related geospatial services through our subsidiary firm KBM GeoSpatial.

Established in 2000, the Duluth Archaeology Center is a cultural resource management consultant specializing in prehistoric archaeology, architectural history, and geomorphology in support of archaeology. DAC also provides expertise in historic archaeology and underwater archaeology through subcontractors. DAC has worked with county and state highway depts. DAC has the following certifications:

- Small Business Association, Womenowned Business
- Small Business
- MN Targeted Vendor, Materials Mgmt. Div.
   All of DAC's owners meet SHPO
- MnDOT Disadvantaged Business Enterprise
- MnDOT Prequalified for Precontract Archaeology and Geomorphology in Support of Archaeology
- All of DAC's owners meet SHPO standards for field supervisor and/or Principal Investigator



Duluth Archaeology Center, LLC Susan Mulholland, Licensed Archaeologist

President | Principal Investigator

archcenter@aol.com



### **Project Understanding & Timeline**

Our team has reviewed the timeframe outlined in the Request for Proposals and is confident that we can meet your anticipated milestones. The RFP calls out the size and complexity of this project and astutely points out that development may be phased. Our team members' experiences support this assumption—trail projects developed in concert with the MN DNR and other stakeholders are typically long-term commitments. We offer the staff, resources, and local presence to support a phased project, efficiently and effectively. Following is a breakdown of the project scope and anticipated milestones.

Stage/Task	Date Range
Kickoff Meeting	April 2020
On-site Review of Proposed Route with County / Trail Staff	Aprll–May 2020
Preliminary Layout	April–June 2020
Wetland Delineation, Archaeological/Historical Review, Rare Species Review	April–July 2020
Environmental Assessment Worksheet (EAW)	April–July 2020
MN DNR / MnDOT Permits	April-September 2020
Public Input Meetings (two)	June and August 2020
Project Design	July-September 2020
Project Bidding	October 2020
Construction	TBD

### **Relevant Projects**



# Emily to Blind Lake Multiple-Use Trail—Crow Wing County and Western Aitkin County, MN

The new 16-mile multiple-use trail links and connects to two existing trail systems, resulting in a 50-mile loop that connects users to another 300 miles of trails in Aitkin, Cass, and Crow Wing Counties. The project comprises 13 miles of existing and 3 miles of new trail construction, while the trail area encompasses more than 1,400 acres of Crow Wing County managed public land, more than 200 acres of Aitkin County managed public land, and more than 320 acres of MN DNR managed forestland. Funding for the project was through the MN DNR Off-Highway Vehicle (OHV) Grant-in-Aid (GIA) program and the Over the Hills Gang ATV Club. The trail is open to recreational motorized use, May 15-October 31.

Project Contact / Reference Tom Strack, Crow Wing County Enivironmental Services Specilalist tom.strack@crowwing.us | 218.824.1138

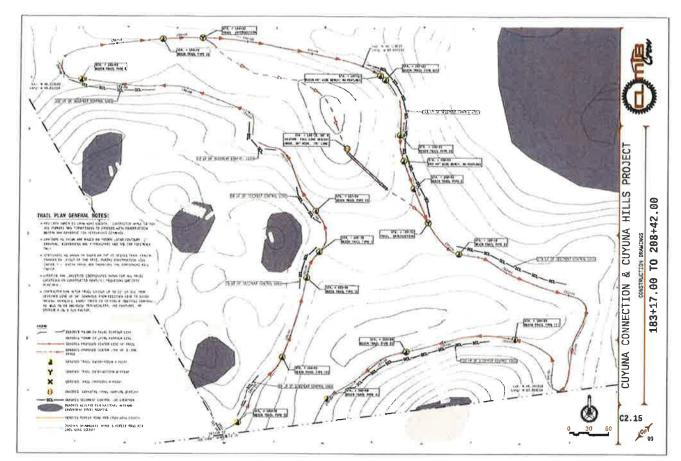
Perry May, Over the Hills ATV Club Member p.may@atvam.org | 612.919.5806

#### Relevance

Multiple-use trail, including ATVs, OHMs, and non-motorized uses

Connects to and links existing ATV trail systems (Emily to Outing and Northwoods Regional)

Utilizes existing undesignated forest trails and creates new trails



# Cuyuna Connection and Cuyuna Hills Projects—Crow Wing County, MN

This project comprises planning for an expansion to the existing Cuyuna Country State Recreation Area (CCSRA) trails on county and Minnesota Department of Natural Resources Forestry owned land in 2017 by the Cuyuna Lakes Mountain Bike Crew (CREW). This represented the first time the CREW had financed, designed and are to construct trails in county owned land. WSN assisted the CREW with wetland delineation and survey staking. WSN employee Joshua Rebennack volunteered his time with the CREW to create the construction documents.

### Project Contact / Reference Meredith Warmuth, Volunteer President

president@cuyunalakesmtb.com

#### Relevance

Extensive trail system in the Cuyuna area

Working with county, state (MN DNR), and non-profit organization







### Paul Bunyan Trail and Bridge—Baxter, MN

Planning began in 2002 for a grade separated crossing of a busy roadway for the Paul Bunyan Irail. WSN studied several options, generated cost estimates, and assisted with temporary crossing protection. Conceptual renderings and materials were used to secure funding, and a cooperative agreement was developed among the city, MnDOI, and MN DNR for construction. WSN completed all preliminary and final design for the 350-foot-long, three-span, pre-stressed concrete bridge, assisted with obtaining MnDOT and MN DNR approvals, facilitated bidding, and provided full-time observation, contract management, and materials testing services during construction.

Project Contact / Reference

Trevor Walter, PE

Public Works Director/City Engineer twalter@baxtermn.gov | 218.454.5100

#### Relevance

Working with multiple entities, including MN DNR


Multiple-use trail, including off-highway vehicles (OHV)

Connects to and links existing trail systems









#### Paul Bunyan Trail Bridge—Bemidji, MN

The Paul Bunyan State Trail is the longest continuously paved path in the state of Minnesota and one of the longest in the country. Stretching 112 miles from Bemidji to Brainerd, the trail passes through historic sites and vacation destinations and provides recreational use for hiking, biking, running, and snowmobiling.

The 400-foot-long pedestrian bridge in Bemidji solidified another crucial piece of the Paul Bunyan State Trail. It allows trail users to safely cross four lanes of busy traffic on Highway 197 for an uninterrupted experience. The project was a collaborative effort among the city of Bemidji, the Minnesota Department of Natural Resources, and Widseth Smith Nolting.

Construction of the bridge began in March 2012 and concluded in August of the same year. The bridge consists of three steel truss spans, two concrete piers, and two concrete abutments. The bridge was formally opened with a ribbon cutting ceremony on September 26, 2012, and various trail users from across the state have enjoyed the benefits of this project ever since.

#### Project Contact / Reference

Craig Gray, PE

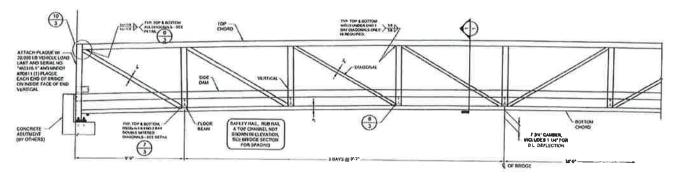
Director of Public Works/City Engineer craig.gray@ci.bemidji.rnn.us | 218.333,1850

#### Relevance

Multiple-use trail, including off-highway vehicles (OHV)

Working with multiple entities, including MN DNR

Connects to and links existing trail systems



#### Ripple River Trail Bridge—Aitkin, MN

WSN teamed with Aitkin County and Contech Engineered Solutions for the design of a trail bridge that crosses the Ripple River in Aitkin. Our team provided the hydraulic design and risk assessment for the bridge along with setting the bridge low member elevation and bridge length.

Project Contact / Reference John Welle, PE, County Engineer 218.927.7469

#### Relevance

Multiple-use trail, including off-highway vehicles (OHV)

Working with multiple entities, including MN DNR

Connects to and links existing trail systems



### Milford Mine Memorial Park-Wolford Township, MN

WSN worked with Crow Wing County on the development of Milford Mine Memorial Park, which is listed on the National Register of Historic Places. Our tearn was responsible for designing detailed plans, preparing opinions of probable costs, and developing installation standards. Phase I included a new picnic shelter, and Phases II and III comprised an upland boardwalk, a boardwalk across the lake to the site of the mining town, permanent fishing/canoe launch platforms, vault toilet, and an additional picnic shelter. Trails and interpretive signs commemorate the history of Milford Mine and the accident of February 5, 1924, in which 41 miners lost their lives.

Project Contact / Reference Bryan Pike, Natural Resources Manager Crow Wing County Land Services 218.824.1353

#### Relevance

Multi-use trail, recreational, and interpretive project in Cuyuna lakes region

Trail route planning and design

Design of kiosks and pavilions

#### Park Attractions

#### SPRING/SUMMER/FALL

Eliking trails Two paviliem/pienic shekters Wieddings/Seumons Phygromid Trout strepin Pandran fishing mei deck



WINTER

Snow shoe traffs Cross country ski buils



#### History of the Park

Before toursun bagin impacting our and's economy, logging wit the matri industry. Once the timber in the immoditate area irround Gull take was cut radioad bed was constructed and used between 1997 to 1998 to not in the basingwel of logs out to the northwest. This rathough went through what is now First Loven Park and at circum times of the year, the pillings on which the radis were pixed out still be seen in the pixing for the customizing wisher ad bod is amenday part of the Gull Take Polifices Sinewingship Child Fajil.

The park in named after Entz Lewen, who settled on the BO area in Lake Shore in 1952. If we said like his babelook because as the Tooghic heimit? of Upp Lower normally planted 300 trees by hand ear. The Indian or destruity, running water, telephone are the tayolic by froot, monshees or host. I. October 1975, Lowers the Lot, I heart steak. His that his property or to the city of Lake Shore, a trouville in 1976. His sister, Ruthy Lower Ruch, officed the critice 80 James to the city for \$18.0 or colloid hay been in the 1970s. The park will be foresset protected by the Minnesola Land Turot.

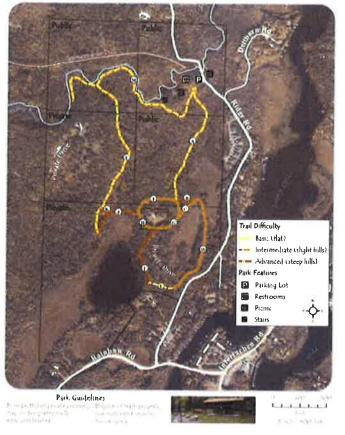
A Marker has been placed on the site of Fintss's by the Black Bear 4-11 Club





## FRITZ LOVEN PARK

FRITZ LOVEN PARK TRAIL MAP



### Fritz Loven Park Trail Map—Lake Shore, MN

What started as an 80 acre parcel purchased by the City in 1976 has turned into a 262-acre multi-use park that consists of both publicly and privately held lands. To enhance park usage and respect of private lands, our team mapped the recreational trails and facilities with Geographic Information Systems (GIS). This includes hiking/Nordic skiing trails, a snowmobile trail, restrooms, shelters, parking, and public/private land boundaries. The trails were walked and rated for difficulty to better inform users of varying abilities. A poster and brochure were created for park patrons.

#### Project Contact / Reference

Teri Hastings, City Administrator thastings@cityoflakeshore.com | 218.963.2148

#### Relevance

Mapped multi-use trail system

Created display poster for park visitors

Designed tri-fold brochure to share with park visitors and to market the park



License/Certifications Professional Land Surveyor: MN (41643), WI (3180); IL (3887)

Certified Federal Surveyor (CFedS) (1292)

#### Education

Bachelor of Science, Land Surveying and Mapping | St. Cloud State University, 2000

Diploma, Civil Engineering Technology | St. Cloud Technical College, 1994

### Chad Conner, LS, CFedS

#### Principal in Charge | Professional Land Surveyor | Vice President

As Director of Survey Operations in the Brainerd/Baxter office, Chad coordinates work assignments to ensure projects are completed within the client's timeframe. Chad has worked on many municipal, county and township projects. Those projects included collection of data necessary for design and route determination. His training as a Certified Federal Surveyor has given him additional expertise to work on or near federal lands. His responsibilities include land survey project development and management, scheduling, and coordination

#### Related Experience

- West Shore Drive Trail Crosslake, MN
- Paul Bunyan Trail Bridge over Excelsior Road — Baxter, MN
- Manhattan Point Blvd, Trail
   Improvements—Crosslake, MN
- DNR Rako Wildlife Management Area Boundary Survey—Lake of the Woods County, MN
- Minnesota Avenue Reconstruction— Aitkin, MN
- Aitkin County CSAH 11, CSAH 12, and 265th Lane—Hazelton Township, MN
- Adney Lake Road Improvements— Crosby, MN
- McGill Street Improvements Pequot Lakes, MN



License/Certifications
Professional Engineer: MN (56606)

MN Erosion/Sediment Control Specialist: Design Construction SWPPP

MnDOT Certification (18916):

- · Bituminous Street Level I & II
- Grading & Base Level I
- Aggregate Production

#### Education

Bachelor of Science, Civil Engineering | University of Minnesota-Duluth, 2013

# Tony Pohl, PE Project Manager | Civil Engineer

Since joining WSN in early 2014, Tony has expanded his experience to include design for public and private projects including roadways, storm water management systems, and lot development plans. He conducts field inspections, interprets design criteria, develops and reviews site plans and designs, develops special provisions for construction, and coordinates plans and designs with clients. Tony works with local municipalities to maintain and grow their infrastructure as well as providing structural and site design services for private clients' commercial and residential development projects. Tony completes this work through the application of planning, design, and construction administration, all centered around protecting public and environmental health.

- Milford Mine Memorial Park—Wolford Township, MN
- Baxter Drive-Charles Street Trail
   Connection Baxter, MN
- True North Basecamp—Crosby, MN
- Malone Island Bridge-Isle, MN
- Aitkin Public Schools Future Site Master Plan—Aitkin, MN
- Paulbecks County Market Stormwater Improvements — Aitkin, MN
- Ryan's Knoll PUD—Aitkin, MN
- Aitkin County Growth Property Development – Aitkin, MN



Education Diploma, Computer Aided Design Technologies | Hoosier Hills Area Vocational School, 1995

#### Joshua Rebennack **Engineering Technician**

Joshua is experienced in drafting, designing, and laying out trails and proposed developments; preparing figures for reports and drawings; and is the primary GIS/ CADD specialist for investigations, limited site investigations, corrective action design/excavation, detailed corrective action design plans, and environmental assessment worksheets. He prepares site maps and sets up corrective action specification drawings. He assists the GIS team with mapping and GIS data handling.

Joshua adds specific and invaluable expertise to the team through his lengthy involvement with the Cuyuna Lakes Mountain Bike Crew (formerly a chapter of Minnesota Off-Road Cyclists). Joshua helped bring the Cuyuna Country State Recreation Area's trails to life, and he is the liaison between CREW and MN DNR for trail construction and reroutes. For the Cuyuna Connection and Cuyuna Hills projects, he wrote the Environmental Assessment Worksheet (EAW) as well as created the design drawings and all associated details.

#### Related Experience

- Cuyuna Connection and Cuyuna Hills Trails—Crow Wing County, MN
- Prevention Plan (SWPPP)—Emily, MN
- Wellhead Protection Plan Implementation—Baxter, MN
- Emily ATV Trail Stormwater Pollution
   Sanford Health Development EAW— Thief River Falls, MN



License/Certifications Professional Engineer: MN (41966), ND (PE-7634)

Erosion / Sediment Control Design Construction SWPPP; Construction Installer; Construction Site Management

#### Education

Bachelor of Science, Agricultural Engineering | South Dakota State University, 1992

#### Tim Ramerth, PE

#### Water Resources Engineer | Civil Engineer | Vice President

Tim offers a diverse background working with MnDOT, Soil and Water Conservation Districts, Natural Resources Conservation Service, BWSR, USACE. municipalities, and private sector organizations. His expertise includes watershed engineering, design of municipal infrastructure, stormwater management plans and reports, erosion and sediment control, NPDES compliance, wetland delineations. wetland mitigation plans and wetland banking. Tim has worked with regulating agencies, local governments, and state agencies to foster project support and acquire permit approvals; attended meetings with committees, residents, and boards to present materials and provide guidance and opinions; and carried projects from concept through bidding and final closeout.

- Emily to Blind Lake Recreational ATV Trail-Emily, MN
- TH 371 Environmental Compliance Manager, Including Trails-Nisswa to Jenkins, MN
- Wildflower and Woida Roads Reconstruction, Including Trails -Baxter, MN
- Jasperwood Drive, Mapleton Road. and Knollwood Drive Reconstruction, Including Trails-Baxter, MN
- MnDOT TH 67 Overlay with Hydraulics, Categorical Exclusions, ADA Improvements-Redwood Falls, MN



License/Certifications
Certified Mapping Scientist-GIS/LIS
(GS291)

Certified GIS Professional (52240)

#### Education

Bachelor of Science, Geography | University of Minnesota, 1995

#### Notable Works/Publications

Catalhoyuk from Space. Exhibit map for the Science Museum of Minnesota

#### Mark Reineke, CMS, GISP Geographer I GIS Analyst

Mark has more than 20 years' experience in spatial analysis, mapping, and Geographic Information Systems (GIS). He has mapped more than 1,250 miles of ATV trails, primarily using GIS with aerial imagery and LiDAR digital elevation models (DEM) and also via ATVs with GPS. He coordinates GIS projects among the firm's offices and manages its extensive spatial database. Mark assists and advises project teams by providing analysis, mapping, and technical support necessary for overall project success. His varied cartographic works include museum displays, published works in books, numerous thematic maps and graphics for Environmental Assessment Worksheets (EAW), Environmental Impact Statements (EIS), engineering reports, and comprehensive plans. Mark works extensively with LiDAR, deriving project specific data sets and the development of hydrologic applications and is an active member on the MN Geospatial Advisory Council's 3D Geomatics Steering Committee (3DGeo).

#### Related Experience

- East Watershed Trail Planning— Alexandria, MN
   WSN completed trail planning to connect the Central Lakes Trail to the new school and mall
- Fritz Loven Park Trail Map Brochure—Lake Shore, MN



License/Certifications
Professional Engineer [Structural]:
MN (21179), ND (PE-6661), SD (6166),
WI (E-45447)

#### Education

Bachelor of Science, Civil Engineering (Structural) | University of Minnesota, 1986

#### Kent Rohr, PE Structural Engineer I Vice President

As Director of Structures and Bridges, Kent has been involved in the design of nearly 250 bridges with WSN and has participated in inspection of numerous existing trail and vehicular bridges and bridge sites, as well as the development of capacity ratings and load posting recommendations. Kent has experience with bridge analysis and design programs including RC-PIER, CONSYS, FastFrame, ENERCALC, MDX, MERLIN\_DASH, and SLABBRDG. He has experience with timber, masonry, composite steel, and reinforced concrete structural systems. He provides structural design for the firm's architectural projects, including evaluating existing structures to determine feasibility for remodeling, renovation, or expansion.

- Paul Bunyan Trail Bridge— Baxter, MN
- Paul Bunyan Trail Bridge— Bemidji, MN
- Morrison County, Rehab Five Railroad Bridges to Trail Bridges— Morrison County, MN
- Norman County Trail Bridge Rehabilitations—Ada, MN
- Aitkin County Bridge 01506 Rehabilitation—Aitkin, MN
- Aitkin County Bridge 01535 Over Willow River—Aitkin, MN



License/Certifications
Professional Geologist: MN, (30720) 1999
40-Hour OSHA HAZWOPER Training
Licensed Monitoring Well Contractor: MN
(761) 1995

#### Education

Master of Science, Geology | University of Minnesota, 1985

Bachelor of Arts, Earth Science | St. Cloud State University, 1981

#### Brian Ross, PG Environmental Scientist | Vice President

As the Director of Environmental Services, Brian has addressed a wide range of environmental concerns. His work includes hydrogeological studies, landfill monitoring, municipal well siting, environmental site assessments, pesticide release investigations, wetland permits, shoreland management plans, and environmental impact studies. He has worked on several groundwater investigations to determine contamination extent and to assess groundwater resources. Brian has completed more than 20 Environmental Assessment Worksheets (EAW), and he has been the project director for several Alternative Urban Area Reviews (AUAR), which are planning documents that look at potential environmental impacts over large development areas. He has reviewed dozens of wetland delineations and led wetland replacement projects including wetland banks and wetland creation.

#### Related Experience

- Cuyuna Recreation Trail Extension EAW—Crosby, MN
- Paul Bunyan Trail Bridge over Excelsior Road — Baxter, MN
- Trail System Extension, Connection to Paul Bunyan Trail—Baxter, MN
- South Shore Development AUAR— Bemidji, MN
- Central Lakes Properties Wetland Replacement—Baxter, MN
- Edgewood Drive Wetland Replacement – Baxter, MN



License/Certifications Wetland Delineator Certified: MN (1311)

#### Education

Bachelor of Science, Natural Resource Management | North Dakota State University, 2013

MN Wetland Certification Program, 5-Day Basic Wetland Delineation Course MN Wetland Certification Program, Basic Plant Identification Course HalfMoon Education Inc., Minnesota

Wetlands Law & Compliance

### Joey Goeden, WDC Environmental Scientist

Joey specializes in ecological resources with primary responsibility for wetland delineations, wetland permitting, wetland reclamation, wetland monitoring, plant community surveys, and Phase I ESAs. He has worked on wetland delineation projects that have ranged in size from less than five acres to several hundred acres. When completing wetland delineations, he identifies upland and wetland plant species to assist with determining the wetland boundaries. He has experience completing plant community surveys. He is experienced in GPS equipment and techniques. He works with clients to create project designs that are feasible and minimize impacts to ecological resources to the extent possible. He coordinates with state and federal agencies when projects have the potential to impact threatened or endangered species.

- Woodland School Pedestrian Underpass—Alexandria, MN
- Placid Drive Wetland Replacement
   Plan Deerwood, MN
- Forestview Avenue Trail Plat— Baxter, MN
- Cuyuna Recreation Trail Extension— Crosby, MN
- Wetland Delineation of Vacant Property—Hill City, MN
- Grand Oaks Firewood Drive Trail Connection—Brainerd, MN

### WIDSETH SMITH NOLTING



#### **2020 FEE SCHEDULE**

CLASSIFICATION	HOURLY RATE
Engineer/Architect/Surveyor/Scientist/Wetland Specialist	/Geographer
Level I	\$110.00
Level II	\$135.00
Level III	\$160.00
Level IV	\$170.00
Level V	\$185.00
<u>Technicjan</u>	
L <mark>eve</mark> l I	\$ 73.00
Level II	\$ 92.00
Level III	\$110.00
Level IV	\$125.00
Level V	\$140.00
Computer Systems Specialist	\$150.00
Senior Funding Specialist	\$125.00
Marketing Specialist	\$110.00
F <mark>unding Specialist</mark>	\$ 95.00
Administrative Assistant	\$ 70.00

OTHER EXPENSES	RATE
Mileage (Federal Standard Rate) subject to IRS Guidelines	
Meals/Lodging Meals/Lodging	Cost
Stakes & Expendable Materials	Cost
Waste Water Sampler	\$40.00/Day
ISCO Flow Recorder	\$60.00/Day
Photoionization Detection Meter	\$80.00/Day
Explosimeter	\$50.00/Day
Product Recovery Equipment	\$35.00/Day
Survey-Grade GPS (Global Positioning System)	\$75.00/Hour
Mapping GPS (Global Positioning System)	\$150.00/Day
Soil Drilling Rig	\$35.00/Hour
Groundwater Sampling Equipment	\$75.00/Day
Subcontractors	Cost Plus 10%

Reproduction Costs	RATE
Black & White Copies: 8 1/2 x 11	\$0.10
Black & White Copies: 11 x 17	\$0.50
Black & White Copies: 24 x 36	\$3.00
Color Copies: 8 1/2 x 11	\$2.00
Color Copies: 11 x 17	\$4.00
Color Copies: 24 x 36	\$12.00
Color Plots: 42 x 48	\$22.00

These rates are effective for only the year indicated and are subject to yearly adjustments which reflect equitable changes in the various components.





A PROPOSAL FOR

**Engineering Services for** 

**ATV Trail Extension** 

FOR AITKIN COUNTY

WIDSETH SMITH NOLTING

> Baxter/Brainerd 7804 Industrial Park Road PO Box 2720 Baxter, MN 56425-2720

WidsethSmithNoiting.com

Ross Wagner Economic Development & Forest Industry Coordinator Aitkin County 307 2nd Street NW #316 Aitkin, MN 56431

Re:

Northwoods Regional Trail System Mille Lacs - Malmo East ATV Loop Project Design Services

Dear Mr. Wagner,

In accordance with your request we have prepared an outline of the estimated costs and services anticipated for the general trail design for the project. We understand that there are many variables that will be encountered as the projects develop that may increase or decrease the level of effort necessary. The following services are separated into the major disciplines required for our design. We have included the Land survey, GIS Environmental and Civil Engineering services anticipated in a project such as yours. The following is a breakdown of the major services anticipated.

#### Survey and GIS Services

#### Estimated \$25,000 to \$30,000

- Utilize available LIDAR, National Wetland Inventory mapping and parcel data to create a project base map of the entire project route
- Develop final trail route layout through meetings and on-site review
- Perform detailed field surveys of key areas needing engineering design using GPS and conventional survey methods
- Identify public Rights of way and incorporate them into the base map
- Preparation of easements for necessary portions of trail impacting private / public interests

#### **Environmental Services**

#### Estimated \$30,000 to \$35,000

- Determine areas of wetland impact through the trail layouts
- Review base mapping and provide guidance wetland impacts
- Perform off-site and on-site wetland delineation
- Incorporate delineation into base mapping
- Preparation of the Environmental Assessment Worksheet
- Review meetings with TEP and State agency's



#### **Civil Services**

#### Estimated \$25,000 to \$28,000

- Coordinate with GIS and survey to develop preliminary base mapping for general trail corridors.
- Once initial wetland and property/ROW information prepared on base mapping, meet with County staff and field drive, walk, 4-wheel the entire 58-mile corridor. Documents specific features and considerations along the corridor that will need to be addresses. Examples are water way crossings, wetland crossings, steep roadway ditch slopes, utility poles/ground pedestals. Three 10-hour days are estimated to be needed for this first review.
- Continue coordination with GIS, Environmental/Wetland and Survey departments as base mapping work continues and trail locations within corridors are further defined.
- Review any water crossings with hydraulics group and identify types of structures (metal culverts, precast box sections, suspended bridge) and related hydraulic reviews that would be needed for any final design.
- Prepare preliminary trail cross sections that will be needed over the 58-mile corridor and review with County staff along with preliminary water crossing structures/options.
- Develop final sections that would be used over the trail route and relative distance for each section type to total the 58-mile length.
- Establish specific count of water or wetland crossings and structure/cross sections to be utilized at each costing with a budget cost scale.
- Develop estimate of unit length costs for the varies trail cross sections and overall cost based total lengths of each section along with finalizing cost estimates for water crossings.
- Final coordination with GIS and Survey departments in development of route mapping and related trail cross sections to be utilized and special structures.
- Prepare final cost estimates for various trail segments and special structures. Meet with County Staff to
  prioritize trail segments for final cost estimating and identifying specific considerations that will need to
  address in each segment during final design.

We understand that as you review our outline of proposed services you may have questions regarding our proposed services. We have used our discussions, review of the project documents and experience on other projects to develop this preliminary scoping outline. We would be glad to meet with the committee to further discuss the details of this process with you. We appreciate the opportunity to present this proposal to you and look forward to working with you on this project. Please feel free to contact us with any questions.

Sincerely,

WIDSETH SMITH NOLTING

Chad M Conner, LS CFedS

**Vice President** 



# **Board of County Commissioners Agenda Request**



Requested Meeting Date: May 12, 2020

Title of Item: Approve Change Order

REGULAR AGENDA	Action Requested:	Direction Requested
CONSENT AGENDA	Approve/Deny Motion	Discussion Item
INFORMATION ONLY	Adopt Resolution (attach dr	raft) Hold Public Hearing* e copy of hearing notice that was published
Submitted by: Jessica Seibert		Department: Administration
Presenter (Name and Title): Jessica Seibert, County Administrator		Estimated Time Needed: 10 minutes
Summary of Issue:		
Please see the attached request for a	change order for Dorholt Tile.	
Alternatives, Options, Effects on	Others/Comments:	
Recommended Action/Motion: Approve change order for Dorholt tile in	n the amount of \$14,135.	
Financial Impact: Is there a cost associated with this What is the total cost, with tax and Is this budgeted?  Yes	· —	No lain:



Construction Management

May 6, 2020

Aitkin County Board of Commissioners

Aitkin, MN 56431

Project: Aitkin County Government Center

Attn: Jessica Siebert

Please submit to the Board of Commissioners for their approval a change order to Dorholt Tile in the amount of \$14,135.00 for floor correction in the Historic Courthouse. This is for multiple areas in the Courthouse, please refer to the map identifying the areas on each floor. Also included is an itemized cost for each area that is included in the total.

Travis and/or I will be at the meeting to answer any question the Board might have regarding this proposed change order.

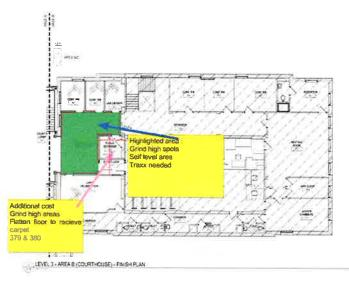
Thank you,

Carl A Clark

**Project Site Coordinator** 

Coul S. Clark

Contegrity Group, Inc.



- Contract of Contra

- The state of the s
- The state of the s

101 Deta Hata Committee and a property of the committee o



GROUP Architecture Interior Design Landscape Architecture Engineering

Boarman Kroos

222 North Second Street Minneapolis, MN 55401 Telephone: 612.339.3752 Facsimilie 612.339.6212 www.bkvgroup.com EOE

AITKIN COUNTY GOVERNMENT CENTER ADDITION



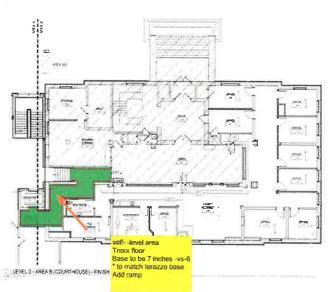
BANE DESCRIPTION

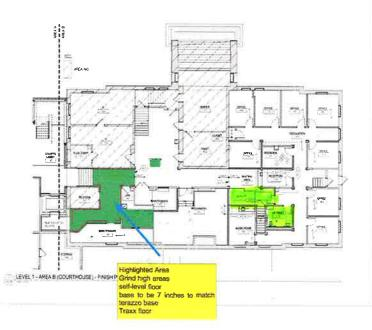
LEVEL 1/2/3 -AREA B - FINISH PLANS

Sugar weeken

1101B

02017 GKV Group, Inc. ECE







Carpet, Vinyl Floor Coverings, Ceramic Tile, Wood, Wallpaper & Laminate Flooring

20790 US Hwy 169 • Grand Rapids, MN 55744 Phone: 218-326-1249 • Fax: 218-326-5318

### **Request for Information**

Date:

3/31/2020

Job Name/Location:

Aitkin Government Center Addition Aitkin, MN

To:

**Travis Fuechtmann** 

From:

**Mark Dorholt** 

Subject:

Aitkin Government Center - RFI - Floor Prep

Travis, after the walk through with Carl and Joe, here are the corrective measures we think are needed. Please see the attached screenshot for the areas of work. I do not see any other way around this. Please advise, after you've had a chance to review.

#### 1st Floor -

- Grind areas of high concrete
- Self-level floor
- Apply Traxx because of structural cracks and pours
- Change tile base to 7 inch vs 6 inch to match existing Terrazzo base

Materials and Labor

\$ 3,994.00

Bond

\$ 105.00

#### 2<sup>nd</sup> Floor -

- Grind areas and prep floor
- Self-level floor
- Apply Traxx because of structural cracks and pours
- Change tile base to 7 inch vs 6 inch to match existing Terrazzo base

Materials and Labor

\$3,080.00

Bond

\$ 105.00

#### 3<sup>rd</sup> Floor -

- Grind areas of high concrete
- Self-level floor
- Apply Traxx because of structural cracks and pours

Materials and Labor

\$3,604.00

Bond

\$ 105.00

#### 3rd floor -- Rooms 379 and 380

Prep and pour floors

\$ 550.00

Bond

\$ 40.00

Please call with any questions.

Thank You,

Mark Dorholt
Dorholt Tile & Home Center, Inc.
218-326-1249 or 218-259-1249
mark@dorholttile.com



Carpet, Vinyl Floor Coverings, Ceramic Tile,

Wood, Wallpaper & Laminate Flooring 20790 US Hwy 169 • Grand Rapids, MN 55744

Phone: 218-326-1249 • Fax: 218-326-5318

### **Request for Information**

Date:

4/2/2020

Job Name/Location:

**Aitkin Government Center Addition** 

Aitkin, MN

To:

**Travis Fuechtmann** 

From:

**Mark Dorholt** 

Subject:

Aitkin Government Center - RFI - Floor Prep

Per my conversation today with Carl here are the additional floor prep estimates:

#### Bathroom #179:

- Grind areas of high concrete
- Self-level floor
- Apply Traxx to the floor
- Materials and Labor

\$ 1,240.00

**Bond** 

\$ 56.00

#### Corridor #161

- **Grind areas**
- Self-level floor
- Materials and Labor -- Not to exceed \$1,200.00
- Bond

56.00

Please call with any questions.

Thank You,

Mark Dorholt Dorholt Tile & Home Center, Inc. 218-326-1249 or 218-259-1249 mark@dorholttile.com



# **Board of County Commissioners Agenda Request**



Requested Meeting Date: May 12, 2020

Title of Item: 2021 Budget Discussion

REGULAR AGENDA	Action Requested:	Direction Requested
CONSENT AGENDA	Approve/Deny Motion	✓ Discussion Item
INFORMATION ONLY	Adopt Resolution (attach dra *provide	aft) Hold Public Hearing* copy of hearing notice that was published
Submitted by: Jessica Seibert		Department: Administration
Presenter (Name and Title): Jessica Seibert, County Administrator		Estimated Time Needed: 10 minutes
Summary of Issue:		•
The Budget Committee and Departmer regarding the budget process. Commis move forward.	nt Heads will soon begin work on the 2 ssioners will be give the opportunity to	2021 budget. Discussion will be held provide guidance and direction as we
Alternatives, Options, Effects on	Others/Comments:	
	i,	
Recommended Action/Motion: Discussion only.		
Financial Impact: Is there a cost associated with this What is the total cost, with tax and Is this budgeted?  Yes		□ No ain:



### Board of County Commissioners Agenda Request



Requested Meeting Date: May 12, 2020

Title of Item: County Engineer Reappointment

REGULAR AGENDA	Action Requested:	Direction Requested
CONSENT AGENDA	Approve/Deny Motion	Discussion Item
INFORMATION ONLY	Adopt Resolution (attach dr. *provide	aft) Hold Public Hearing* e copy of hearing notice that was published
Submitted by: Jessica Seibert		Department: Administration
Presenter (Name and Title): Jessica Seibert, County Administrator		Estimated Time Needed: 5 Minutes
Summary of Issue:		•
Minnesota Statute 163.07 requires ever reappointments are for four year terms four year term expires in 2020.	ery County Board in Minnesota to app s and made in May of the year in whic	oint and employ a County Engineer. All high the term expires. John Welle's current
Please adopt the following resolution.		
WHEREAS, the Minnesota Statue 163 terms.	3.07, requires that all of the County En	gineers in Minnesota serve four-year
THEREFORE, BE IT RESOLVED, that four-year term commencing January 1	t John Welle is hereby appointed Cou , 2021, pursuant to the provisions of N	nty Engineer of Aitkin County for a dinnesota Statute, Section 163.07.
Alternatives, Options, Effects on	Others/Comments:	
Recommended Action/Motion:		
Financial Impact: Is there a cost associated with this What is the total cost, with tax and Is this budgeted?  Yes		☐ No ain:

#### CERTIFIED COPY OF RESOLUTION OF COUNTY BOARD OF AITKIN COUNTY, MINNESOTA

ADOPTED May 12, 2020

By Commissioner: xxxx

20200512-xxx

#### County Engineer Reappointment

**WHEREAS**, the Minnesota Statue 163.07, requires that all of the County Engineers in Minnesota serve four-year terms.

**THEREFORE, BE IT RESOLVED**, that John Welle is hereby appointed County Engineer of Aitkin County for a four-year term commencing January 1, 2021, pursuant to the provisions of Minnesota Statute, Section 163.07.

Commissioner xxxx moved for adoption of the resolution and it was declared adopted upon the following vote

**FIVE MEMBERS PRESENT** 

All Members Voting

### STATE OF MINNESOTA) COUNTY OF AITKIN)

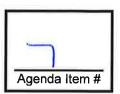
I, Jessica Seibert, County Administrator, Aitkin County, Minnesota do hereby certify that I have compared the foregoing with the original resolution filed in the Administration Office of Aitkin County in Aitkin, Minnesota as stated in the minutes of the proceedings of said Board on the 12th day of May, 2020 and that the same is a true and correct copy of the whole thereof.

Witness my hand and seal this 12th day of May, 2020

Jessica Seibert County Administrator



# Aitkin County Board of Commissioners Agenda Request Form



Requested Meeting Date: May 12, 2020

**Title of Item: Committee Reports** 

Committee	Ero	Cabadul-	Cumpant Desert Desert 4 4
	Freq.	Schedule	Current Board Representatives
Association of MN Counties (AMC) Environment & Natural Resources Policy			Commissioner Anna Marcetta
General Government			Commissioner Anne Marcotte Commissioner Don Niemi
Health & Human Services			HHS Director Cynthia Bennett
Indian Affairs Task Force			Commissioner Laurie Westerlund
Public Safety Committee			Commissioner Laurie Westerlund
Transportation Policy			Commissioner Bill Pratt
Aitkin Airport Commission	Monthly	1st Thursday	Wedel
Aquatic Invasive Species (AIS)	Monthly	3 <sup>rd</sup> Thursday	Wedel and Pratt
Aitkin County CARE Board	Monthly	3 <sup>rd</sup> Tuesday	Westerlund
Aitkin County Community Corrections Advisory	Quarterly	Varies	Wedel and Marcotte
Aitkin County Water Planning Task Force	Bi-monthly	3 <sup>rd</sup> Wednesday	Wedel
Aitkin Economic Development Administration	Monthly	3 <sup>rd</sup> Thursday	Wedel
Arrowhead Counties Association	8 or 9x yearly	3 <sup>rd</sup> Wednesday	Niemi and Westerlund
Arrowhead Economic Opportunity Agency	Bi-monthly	3 <sup>rd</sup> Wednesday	Westerlund, Alt. Niemi
Arrowhead Regional Development Council	Quarterly	3 <sup>rd</sup> Thursday	Niemi, Alt. Westerlund
ATV Committee	As needed	o muisuay	Pratt and Westerlund
Big Sandy Lake Management Plan	Monthly	2 <sup>nd</sup> Wednesday	Pratt and Westerfold Pratt, Alt. Marcotte
Budget Committee	Most months	1st Tuesday	Wedel and Westerlund
Development Achievement Center	Monthly	3 <sup>rd</sup> or 4 <sup>th</sup> Thurs.	Westerlund, Alt. Niemi
East Central Regional Library Board	Monthly	2 <sup>nd</sup> Monday	Niemi, Alt. Pratt
Economic Development	Monthly	1 <sup>st</sup> Wednesday	Pratt and Niemi
Emergency Management	As needed	1 VVeunesuay	Wedel
Environmental Assessment Worksheet	As needed		Marcotte and Pratt
Extension	4x year	Monday	
Facilities/Technology	As needed	Monday	Westerlund, Alt. Marcotte
H&HS Advisory (Liaison)	Monthly except July	1 <sup>st</sup> Wednesday	Wedel and Marcotte
Historical Society (Liaison)	Monthly	4 <sup>th</sup> Wednesday	Westerlund and Wedel Wedel
HRA	Monthly	4 <sup>th</sup> Wednesday	Westerlund
nvestment	As needed	4 vedilesday	All Commissioners
Joint Powers Natural Resource Board	Odd Months	4 <sup>th</sup> Monday	Pratt and Land Cmr Courtemanche
abor Management	Quarterly	Varies	
akes and Pines	Monthly	3 <sup>rd</sup> Monday	Wedel, Alt. Westerlund
aw Library	Quarterly	Set by Judge	Niemi, Alt. Marcotte Niemi
AcGregor Airport Commission	Monthly	Last Wednesday	
Mille Lacs Fisheries Input Group	Worlding	Last vvednesday	Pratt   Westerlund
fille Lacs Watershed	10x year	3 <sup>rd</sup> Monday	
Mississippi Headwaters Board	Monthly	4 <sup>th</sup> Friday	Westerlund, Alt. Niemi
MN Rural Caucus	8x year	Varies	Marcotte, Alt. Pratt
latural Resources Advisory Committee	8-10x year		Niemi, Alt. Pratt
IE MN Office Job Training	As called	2nd Monday	Marcotte and Pratt
Iortheast MN ATP	Quarterly	Varios	Niemi
Iortheast MN ECB		Varies	Pratt and Engineer Welle, Niemi Alt.
Jortheast Waste Advisory Committee	5-6x year	4 <sup>th</sup> Thursday	Marcotte, Alt. Sheriff
lorthern Counties Land Use Coordinating Board	Quarterly	2 <sup>nd</sup> Monday	Pratt, Alt. Westerlund
ordinance		1st Thursday	Marcotte, Alt. Pratt
ersonnel/Insurance	As needed	Ond Transits	Pratt and Marcotte
lanning Commission	As needed	2 <sup>nd</sup> Tuesday	Marcotte and Wedel
tum 1W1P Policy Committee	Monthly	3 <sup>rd</sup> Monday	Westerlund
	Quarterly	40.00	Westerlund, Alt. Niemi
nake River Watershed	Monthly	4th Monday	Pratt
obriety Court	Bi-Monthly	3 <sup>rd</sup> Thursday	Wedel
folid Waste Advisory	As needed	407.0	Pratt and Westerlund
oward Zero Deaths	Monthly	2 <sup>nd</sup> Wednesday	Wedel
ri-County Community Health Services	Quarterly &	2 <sup>nd</sup> Thursday	Westerlund
	as needed		